4.1.3 Footnotes

International Footnotes

- **5.53** Administrations authorizing the use of frequencies below 8.3 kHz shall ensure that no harmful interference is caused to services to which the bands above 8.3 kHz are allocated. (WRC-12)
- **5.54** Administrations conducting scientific research using frequencies below 8.3 kHz are urged to advise other administrations that may be concerned in order that such research may be afforded all practicable protection from harmful interference. (WRC-12)
- **5.54A** Use of the 8.3-11.3 kHz frequency band by stations in the meteorological aids service is limited to passive use only. In the band 9-11.3 kHz, meteorological aids stations shall not claim protection from stations of the radionavigation service submitted for notification to the Bureau prior to 1 January 2013. For sharing between stations of the meteorological aids service and stations in the radionavigation service submitted for notification after this date, the most recent version of Recommendation ITU-R RS.1881 should be applied. (WRC-12)
- **5.54B** *Additional allocation:* in Algeria, Saudi Arabia, Egypt, the United Arab Emirates, the Russian Federation, Iraq, Lebanon, Morocco, Qatar, the Syrian Arab Republic, Sudan and Tunisia, the frequency band 8.3-9 kHz is also allocated to the radionavigation, fixed and mobile services on a primary basis. (WRC-12)
- **5.54C** Additional allocation: in China, the frequency band 8.3-9 kHz is also allocated to the maritime radionavigation and maritime mobile services on a primary basis. (WRC-12)
- **5.55** *Additional allocation:* in Armenia, Azerbaijan, the Russian Federation, Georgia, Kyrgyzstan, Tajikistan and Turkmenistan, the band 14-17 kHz is also allocated to the radionavigation service on a primary basis. (WRC-07)
- **5.56** The stations of services to which the bands 14-19.95 kHz and 20.05-70 kHz and in Region 1 also the bands 72-84 kHz and 86-90 kHz are allocated may transmit standard frequency and time signals. Such stations shall be afforded protection from harmful interference. In Armenia, Azerbaijan, Belarus, the Russian Federation, Georgia, Kazakhstan, Kyrgyzstan, Tajikistan and Turkmenistan, the frequencies 25 kHz and 50 kHz will be used for this purpose under the same conditions. (WRC-12)
- **5.57** The use of the bands 14-19.95 kHz, 20.05-70 kHz and 70-90 kHz (72-84 kHz and 86-90 kHz in Region 1) by the maritime mobile service is limited to coast radiotelegraph stations (A1A and F1B only). Exceptionally, the use of class J2B or J7B emissions is authorized subject to the necessary bandwidth not exceeding that normally used for class A1A or F1B emissions in the band concerned.
- **5.58** *Additional allocation:* in Armenia, Azerbaijan, the Russian Federation, Georgia, Kazakhstan, Kyrgyzstan, Tajikistan and Turkmenistan, the band 67-70 kHz is also allocated to the radionavigation service on a primary basis.
- **5.59** *Different category of service:* in Bangladesh and Pakistan, the allocation of the bands 70-72 kHz and 84-86 kHz to the fixed and maritime mobile services is on a primary basis (see No. 5.33).
- **5.60** In the bands 70-90 kHz (70-86 kHz in Region 1) and 110-130 kHz (112-130 kHz in Region 1), pulsed radionavigation systems may be used on condition that they do not cause harmful interference to other services to which these bands are allocated.
- **5.61** In Region 2, the establishment and operation of stations in the maritime radionavigation service in the bands 70-90 kHz and 110-130 kHz shall be subject to agreement obtained under No. 9.21 with administrations whose services, operating in accordance with the Table, may be affected. However, stations of the fixed, maritime mobile and radiolocation services shall not cause harmful interference to stations in the maritime radionavigation service established under such agreements.
- **5.62** Administrations which operate stations in the radionavigation service in the band 90-110 kHz are urged to coordinate technical and operating characteristics in such a way as to avoid harmful interference to the services provided by these stations.
- **5.64** Only classes A1A or F1B, A2C, A3C, F1C or F3C emissions are authorized for stations of the fixed service in the bands allocated to this service between 90 kHz and 160 kHz (148.5 kHz in Region 1) and for stations of the maritime mobile service in the bands allocated to this service between 110 kHz and 160 kHz (148.5 kHz in Region 1).

- 1). Exceptionally, class J2B or J7B emissions are also authorized in the bands between 110 kHz and 160 kHz (148.5 kHz in Region 1) for stations of the maritime mobile service.
- **5.65** *Different category of service:* in Bangladesh, the allocation of the bands 112-117.6 kHz and 126-129 kHz to the fixed and maritime mobile services is on a primary basis (see No. 5.33).
- **5.66** Different category of service: in Germany, the allocation of the band 115-117.6 kHz to the fixed and maritime mobile services is on a primary basis (see No. 5.33) and to the radionavigation service on a secondary basis (see No. 5.32).
- **5.67** Additional allocation: in Mongolia, Kyrgyzstan and Turkmenistan, the band 130-148.5 kHz is also allocated to the radionavigation service on a secondary basis. Within and between these countries this service shall have an equal right to operate. (WRC-07)
- **5.67A** Stations in the amateur service using frequencies in the band 135.7-137.8 kHz shall not exceed a maximum radiated power of 1 W (e.i.r.p.) and shall not cause harmful interference to stations of the radionavigation service operating in countries listed in No. 5.67. (WRC-07)
- **5.67B** The use of the band 135.7-137.8 kHz in Algeria, Egypt, Iran (Islamic Republic of), Iraq, Lebanon, Syrian Arab Republic, Sudan, South Sudan and Tunisia is limited to the fixed and maritime mobile services. The amateur service shall not be used in the above-mentioned countries in the band 135.7-137.8 kHz, and this should be taken into account by the countries authorizing such use. (WRC-12)
- **5.68** *Alternative allocation:* in Angola, Congo (Rep. of the), the Dem. Rep. of the Congo and South Africa, the band 160-200 kHz is allocated to the fixed service on a primary basis. (WRC-12)
- **5.69** *Additional allocation:* in Somalia, the band 200-255 kHz is also allocated to the aeronautical radionavigation service on a primary basis.
- **5.70** Alternative allocation: in Angola, Botswana, Burundi, the Central African Rep., Congo (Rep. of the), Ethiopia, Kenya, Lesotho, Madagascar, Malawi, Mozambique, Namibia, Nigeria, Oman, the Dem. Rep. of the Congo, South Africa, Swaziland, Tanzania, Chad, Zambia and Zimbabwe, the band 200-283.5 kHz is allocated to the aeronautical radionavigation service on a primary basis. (WRC-12)
- **5.71** Alternative allocation: in Tunisia, the band 255-283.5 kHz is allocated to the broadcasting service on a primary basis.
- **5.73** The band 285-325 kHz (283.5-325 kHz in Region 1) in the maritime radionavigation service may be used to transmit supplementary navigational information using narrow-band techniques, on condition that no harmful interference is caused to radiobeacon stations operating in the radionavigation service.
- **5.74** *Additional allocation:* in Region 1, the frequency band 285.3-285.7 kHz is also allocated to the maritime radionavigation service (other than radiobeacons) on a primary basis.
- **5.75** *Different category of service:* in Armenia, Azerbaijan, Belarus, the Russian Federation, Georgia, Moldova, Kyrgyzstan, Tajikistan, Turkmenistan, Ukraine and the Black Sea areas of Romania, the allocation of the band 315-325 kHz to the maritime radionavigation service is on a primary basis under the condition that in the Baltic Sea area, the assignment of frequencies in this band to new stations in the maritime or aeronautical radionavigation services shall be subject to prior consultation between the administrations concerned. (WRC-07)
- **5.76** The frequency 410 kHz is designated for radio direction-finding in the maritime radionavigation service. The other radionavigation services to which the band 405-415 kHz is allocated shall not cause harmful interference to radio direction-finding in the band 406.5-413.5 kHz.
- **5.77** *Different category of service:* in Australia, China, the French overseas communities of Region 3, Korea (Rep. of), India, Iran (Islamic Republic of), Japan, Pakistan, Papua New Guinea and Sri Lanka, the allocation of the frequency band 415-495 kHz to the aeronautical radionavigation service is on a primary basis. In Armenia, Azerbaijan, Belarus, the Russian Federation, Kazakhstan, Latvia, Uzbekistan and Kyrgyzstan, the allocation of the frequency band 435-495 kHz to the aeronautical radionavigation service is on a primary basis. Administrations in all the aforementioned countries shall take all practical steps necessary to ensure that aeronautical radionavigation stations in the frequency band 435-495 kHz do not cause interference to reception by coast stations of transmissions from ship stations on frequencies designated for ship stations on a worldwide basis. (WRC-12)

- **5.78** *Different category of service:* in Cuba, the United States of America and Mexico, the allocation of the band 415-435 kHz to the aeronautical radionavigation service is on a primary basis.
- **5.79** The use of the bands 415-495 kHz and 505-526.5 kHz (505-510 kHz in Region 2) by the maritime mobile service is limited to radiotelegraphy.
- **5.79A** When establishing coast stations in the NAVTEX service on the frequencies 490 kHz, 518 kHz and 4209.5 kHz, administrations are strongly recommended to coordinate the operating characteristics in accordance with the procedures of the International Maritime Organization (IMO) (see Resolution 339 (Rev.WRC-07)). (WRC-07)
- **5.80** In Region 2, the use of the band 435-495 kHz by the aeronautical radionavigation service is limited to non-directional beacons not employing voice transmission.
- **5.80A** The maximum equivalent isotropically radiated power (e.i.r.p.) of stations in the amateur service using frequencies in the band 472-479 kHz shall not exceed 1 W. Administrations may increase this limit of e.i.r.p. to 5 W in portions of their territory which are at a distance of over 800 km from the borders of Algeria, Saudi Arabia, Azerbaijan, Bahrain, Belarus, China, Comoros, Djibouti, Egypt, United Arab Emirates, the Russian Federation, Iran (Islamic Republic of), Iraq, Jordan, Kazakhstan, Kuwait, Lebanon, Libya, Morocco, Mauritania, Oman, Uzbekistan, Qatar, Syrian Arab Republic, Kyrgyzstan, Somalia, Sudan, Tunisia, Ukraine and Yemen. In this frequency band, stations in the amateur service shall not cause harmful interference to, or claim protection from, stations of the aeronautical radionavigation service. (WRC-12)
- **5.80B** The use of the frequency band 472-479 kHz in Algeria, Saudi Arabia, Azerbaijan, Bahrain, Belarus, China, Comoros, Djibouti, Egypt, United Arab Emirates, the Russian Federation, Iraq, Jordan, Kazakhstan, Kuwait, Lebanon, Libya, Mauritania, Oman, Uzbekistan, Qatar, Syrian Arab Republic, Kyrgyzstan, Somalia, Sudan, Tunisia and Yemen is limited to the maritime mobile and aeronautical radionavigation services. The amateur service shall not be used in the above-mentioned countries in this frequency band, and this should be taken into account by the countries authorizing such use. (WRC-12)
- **5.82** In the maritime mobile service, the frequency 490 kHz is to be used exclusively for the transmission by coast stations of navigational and meteorological warnings and urgent information to ships, by means of narrow-band direct-printing telegraphy. The conditions for use of the frequency 490 kHz are prescribed in Articles 31 and 52. In using the frequency band 415-495 kHz for the aeronautical radionavigation service, administrations are requested to ensure that no harmful interference is caused to the frequency 490 kHz. In using the frequency band 472-479 kHz for the amateur service, administrations shall ensure that no harmful interference is caused to the frequency 490 kHz. (WRC-12)
- **5.84** The conditions for the use of the frequency 518 kHz by the maritime mobile service are prescribed in Articles 31 and 52. (WRC-07)
- **5.86** In Region 2, in the band 525-535 kHz the carrier power of broadcasting stations shall not exceed 1 kW during the day and 250 W at night.
- **5.87** *Additional allocation:* in Angola, Botswana, Lesotho, Malawi, Mozambique, Namibia, Niger and Swaziland, the band 526.5-535 kHz is also allocated to the mobile service on a secondary basis. (WRC-12)
- **5.87A** *Additional allocation:* in Uzbekistan, the band 526.5-1606.5 kHz is also allocated to the radionavigation service on a primary basis. Such use is subject to agreement obtained under No. 9.21 with administrations concerned and limited to ground-based radiobeacons in operation on 27 October 1997 until the end of their lifetime.
- **5.88** *Additional allocation:* in China, the band 526.5-535 kHz is also allocated to the aeronautical radionavigation service on a secondary basis.
- **5.89** In Region 2, the use of the band 1605-1705 kHz by stations of the broadcasting service is subject to the Plan established by the Regional Administrative Radio Conference (Rio de Janeiro, 1988).

The examination of frequency assignments to stations of the fixed and mobile services in the band 1625-1705 kHz shall take account of the allotments appearing in the Plan established by the Regional Administrative Radio Conference (Rio de Janeiro, 1988).

5.90 In the band 1605-1705 kHz, in cases where a broadcasting station of Region 2 is concerned, the service area of the maritime mobile stations in Region 1 shall be limited to that provided by ground-wave propagation.

- **5.91** Additional allocation: in the Philippines and Sri Lanka, the band 1606.5-1705 kHz is also allocated to the broadcasting service on a secondary basis.
- **5.92** Some countries of Region 1 use radiodetermination systems in the bands 1606.5-1625 kHz, 1635-1800 kHz, 1850-2160 kHz, 2194-2300 kHz, 2502-2850 kHz and 3500-3800 kHz, subject to agreement obtained under No. 9.21. The radiated mean power of these stations shall not exceed 50 W.
- **5.93** Additional allocation: in Angola, Armenia, Azerbaijan, Belarus, the Russian Federation, Georgia, Hungary, Kazakhstan, Latvia, Lithuania, Mongolia, Nigeria, Uzbekistan, Poland, Kyrgyzstan, Slovakia, Tajikistan, Chad, Turkmenistan and Ukraine, the bands 1625-1635 kHz, 1800-1810 kHz and 2160-2170 kHz are also allocated to the fixed and land mobile services on a primary basis, subject to agreement obtained under No. 9.21. (WRC-12)
- **5.96** In Germany, Armenia, Austria, Azerbaijan, Belarus, Denmark, Estonia, the Russian Federation, Finland, Georgia, Hungary, Ireland, Iceland, Israel, Kazakhstan, Latvia, Liechtenstein, Lithuania, Malta, Moldova, Norway, Uzbekistan, Poland, Kyrgyzstan, Slovakia, the Czech Rep., the United Kingdom, Sweden, Switzerland, Tajikistan, Turkmenistan and Ukraine, administrations may allocate up to 200 kHz to their amateur service in the bands 1715-1800 kHz and 1850-2000 kHz. However, when allocating the bands within this range to their amateur service, administrations shall, after prior consultation with administrations of neighbouring countries, take such steps as may be necessary to prevent harmful interference from their amateur service to the fixed and mobile services of other countries. The mean power of any amateur station shall not exceed 10 W.
- **5.97** In Region 3, the Loran system operates either on 1850 kHz or 1950 kHz, the bands occupied being 1825-1875 kHz and 1925-1975 kHz respectively. Other services to which the band 1800-2000 kHz is allocated may use any frequency therein on condition that no harmful interference is caused to the Loran system operating on 1850 kHz or 1950 kHz.
- **5.98** *Alternative allocation:* in Angola, Armenia, Azerbaijan, Belarus, Belgium, Cameroon, Congo (Rep. of the), Denmark, Egypt, Eritrea, Spain, Ethiopia, the Russian Federation, Georgia, Greece, Italy, Kazakhstan, Lebanon, Lithuania, the Syrian Arab Republic, Kyrgyzstan, Somalia, Tajikistan, Tunisia, Turkmenistan, Turkey and Ukraine, the band 1810-1830 kHz is allocated to the fixed and mobile, except aeronautical mobile, services on a primary basis. (WRC-12)
- **5.99** Additional allocation: in Saudi Arabia, Austria, Iraq, Libya, Uzbekistan, Slovakia, Romania, Slovenia, Chad, and Togo, the band 1810-1830 kHz is also allocated to the fixed and mobile, except aeronautical mobile, services on a primary basis. (WRC-12)
- **5.100** In Region 1, the authorization to use the band 1810-1830 kHz by the amateur service in countries situated totally or partially north of 40° N shall be given only after consultation with the countries mentioned in Nos. 5.98 and 5.99 to define the necessary steps to be taken to prevent harmful interference between amateur stations and stations of other services operating in accordance with Nos. 5.98 and 5.99.
- **5.102** Alternative allocation: in Bolivia, Chile, Mexico, Paraguay, Peru and Uruguay, the band 1850-2000 kHz is allocated to the fixed, mobile except aeronautical mobile, radiolocation and radionavigation services on a primary basis. (WRC-07)
- **5.103** In Region 1, in making assignments to stations in the fixed and mobile services in the bands 1850-2045 kHz, 2194-2498 kHz, 2502-2625 kHz and 2650-2850 kHz, administrations should bear in mind the special requirements of the maritime mobile service.
- **5.104** In Region 1, the use of the band 2025-2045 kHz by the meteorological aids service is limited to oceanographic buoy stations.
- **5.105** In Region 2, except in Greenland, coast stations and ship stations using radiotelephony in the band 2065-2107 kHz shall be limited to class J3E emissions and to a peak envelope power not exceeding 1 kW. Preferably, the following carrier frequencies should be used: 2065.0 kHz, 2079.0 kHz, 2082.5 kHz, 2086.0 kHz, 2093.0 kHz, 2096.5 kHz, 2100.0 kHz and 2103.5 kHz. In Argentina and Uruguay, the carrier frequencies 2068.5 kHz and 2075.5 kHz are also used for this purpose, while the frequencies within the band 2072-2075.5 kHz are used as provided in No. 52.165.
- **5.106** In Regions 2 and 3, provided no harmful interference is caused to the maritime mobile service, the frequencies between 2065 kHz and 2107 kHz may be used by stations of the fixed service communicating only within national

borders and whose mean power does not exceed 50 W. In notifying the frequencies, the attention of the Bureau should be drawn to these provisions.

- **5.107** *Additional allocation:* in Saudi Arabia, Eritrea, Ethiopia, Iraq, Libya, Somalia and Swaziland, the band 2160-2170 kHz is also allocated to the fixed and mobile, except aeronautical mobile (R), services on a primary basis. The mean power of stations in these services shall not exceed 50 W. (WRC-12).
- **5.108** The carrier frequency 2182 kHz is an international distress and calling frequency for radiotelephony. The conditions for the use of the band 2173.5-2190.5 kHz are prescribed in Articles 31 and 52. (WRC-07)
- **5.109** The frequencies 2187.5 kHz, 4207.5 kHz, 6312 kHz, 8414.5 kHz, 12577 kHz and 16804.5 kHz are international distress frequencies for digital selective calling. The conditions for the use of these frequencies are prescribed in Article 31.
- **5.110** The frequencies 2174.5 kHz, 4177.5 kHz, 6268 kHz, 8376.5 kHz, 12520 kHz and 16695 kHz are international distress frequencies for narrow-band direct-printing telegraphy. The conditions for the use of these frequencies are prescribed in Article 31.
- **5.111** The carrier frequencies 2182 kHz, 3023 kHz, 5680 kHz, 8364 kHz and the frequencies 121.5 MHz, 156.525 MHz, 156.8 MHz and 243 MHz may also be used, in accordance with the procedures in force for terrestrial radiocommunication services, for search and rescue operations concerning manned space vehicles. The conditions for the use of the frequencies are prescribed in Article 31.

The same applies to the frequencies 10003 kHz, 14993 kHz and 19993 kHz, but in each of these cases emissions must be confined in a band of \pm 3 kHz about the frequency. (WRC-07)

- **5.112** *Alternative allocation:* in Denmark and Sri Lanka, the band 2194-2300 kHz is allocated to the fixed and mobile, except aeronautical mobile, services on a primary basis. (WRC-12)
- **5.113** For the conditions for the use of the bands 2300-2495 kHz (2498 kHz in Region 1), 3200-3400 kHz, 4750-4995 kHz and 5005-5060 kHz by the broadcasting service, see Nos. 5.16 to 5.20, 5.21 and 23.3 to 23.10.
- **5.114** *Alternative allocation:* in Denmark and Iraq, the band 2502-2625 kHz is allocated to the fixed and mobile, except aeronautical mobile, services on a primary basis. (WRC-12)
- **5.115** The carrier (reference) frequencies 3023 kHz and 5680 kHz may also be used, in accordance with Article 31, by stations of the maritime mobile service engaged in coordinated search and rescue operations. (WRC-07)
- **5.116** Administrations are urged to authorize the use of the band 3155-3195 kHz to provide a common worldwide channel for low power wireless hearing aids. Additional channels for these devices may be assigned by administrations in the bands between 3155 kHz and 3400 kHz to suit local needs.

It should be noted that frequencies in the range 3000 kHz to 4000 kHz are suitable for hearing aid devices which are designed to operate over short distances within the induction field.

- **5.117** *Alternative allocation:* in Côte d'Ivoire, Denmark, Egypt, Liberia, Sri Lanka and Togo, the band 3155-3200 kHz is allocated to the fixed and mobile, except aeronautical mobile, services on a primary basis. (WRC-12)
- **5.118** *Additional allocation:* in the United States, Mexico, Peru and Uruguay, the band 3230-3400 kHz is also allocated to the radiolocation service on a secondary basis.
- **5.119** *Additional allocation:* in Honduras, Mexico and Peru, the band 3500-3750 kHz is also allocated to the fixed and mobile services on a primary basis. (WRC-07)
- **5.122** Alternative allocation: in Bolivia, Chile, Ecuador, Paraguay, Peru and Uruguay, the band 3750-4000 kHz is allocated to the fixed and mobile, except aeronautical mobile, services on a primary basis. (WRC-07)
- **5.123** *Additional allocation:* in Botswana, Lesotho, Malawi, Mozambique, Namibia, South Africa, Swaziland, Zambia and Zimbabwe, the band 3900-3950 kHz is also allocated to the broadcasting service on a primary basis, subject to agreement obtained under No. 9.21.
- **5.125** Additional allocation: in Greenland, the band 3950-4000 kHz is also allocated to the broadcasting service on a primary basis. The power of the broadcasting stations operating in this band shall not exceed that necessary for a national service and shall in no case exceed 5 kW.

- **5.126** In Region 3, the stations of those services to which the band 3995-4005 kHz is allocated may transmit standard frequency and time signals.
- **5.127** The use of the band 4000-4063 kHz by the maritime mobile service is limited to ship stations using radiotelephony (see No. 52.220 and Appendix 17).
- **5.128** Frequencies in the bands 4063-4123 kHz and 4130-4438 kHz may be used exceptionally by stations in the fixed service, communicating only within the boundary of the country in which they are located, with a mean power not exceeding 50 W, on condition that harmful interference is not caused to the maritime mobile service. In addition, in Afghanistan, Argentina, Armenia, Azerbaijan, Belarus, Botswana, Burkina Faso, the Central African Rep., China, the Russian Federation, Georgia, India, Kazakhstan, Mali, Niger, Pakistan, Kyrgyzstan, Tajikistan, Chad, Turkmenistan and Ukraine, in the bands 4063-4123 kHz, 4130-4133 kHz and 4408-4438 kHz, stations in the fixed service, with a mean power not exceeding 1 kW, can be operated on condition that they are situated at least 600 km from the coast and that harmful interference is not caused to the maritime mobile service. (WRC-12)
- **5.130** The conditions for the use of the carrier frequencies 4125 kHz and 6215 kHz are prescribed in Articles 31 and 52. (WRC-07)
- **5.131** The frequency 4209.5 kHz is used exclusively for the transmission by coast stations of meteorological and navigational warnings and urgent information to ships by means of narrow-band direct-printing techniques.
- **5.132** The frequencies 4210 kHz, 6314 kHz, 8416.5 kHz, 12579 kHz, 16806.5 kHz, 19680.5 kHz, 22376 kHz and 26100.5 kHz are the international frequencies for the transmission of maritime safety information (MSI) (see Appendix 17).
- **5.132A** Stations in the radiolocation service shall not cause harmful interference to, or claim protection from, stations operating in the fixed or mobile services. Applications of the radiolocation service are limited to oceanographic radars operating in accordance with Resolution 612 (Rev.WRC-12). (WRC-12)
- **5.132B** Alternative allocation: in Armenia, Austria, Belarus, Moldova, Uzbekistan and Kyrgyzstan, the frequency band 4438-4488 kHz is allocated to the fixed and mobile, except aeronautical mobile (R), services on a primary basis. (WRC-12)
- **5.133** *Different category of service:* in Armenia, Azerbaijan, Belarus, the Russian Federation, Georgia, Kazakhstan, Latvia, Lithuania, Niger, Uzbekistan, Kyrgyzstan, Tajikistan, Turkmenistan and Ukraine, the allocation of the band 5130-5250 kHz to the mobile, except aeronautical mobile, service is on a primary basis (see No. 5.33). (WRC-12)
- **5.133A** *Alternative allocation:* in Armenia, Austria, Belarus, Moldova, Uzbekistan and Kyrgyzstan, the frequency bands 5250-5275 kHz and 26200-26350 kHz are allocated to the fixed and mobile, except aeronautical mobile, services on a primary basis. (WRC-12)
- **5.134** The use of the bands 5900-5950 kHz, 7300-7350 kHz, 9400-9500 kHz, 11600-11650 kHz, 12050-12100 kHz, 13570-13600 kHz, 13800-13870 kHz, 15600-15800 kHz, 17480-17550 kHz and 18900-19020 kHz by the broadcasting service is subject to the application of the procedure of Article 12. Administrations are encouraged to use these bands to facilitate the introduction of digitally modulated emissions in accordance with the provisions of Resolution 517 (Rev.WRC-07). (WRC-07)
- **5.136** Additional allocation: frequencies in the band 5900-5950 kHz may be used by stations in the following services, communicating only within the boundary of the country in which they are located: fixed service (in all three Regions), land mobile service (in Region 1), mobile except aeronautical mobile (R) service (in Regions 2 and 3), on condition that harmful interference is not caused to the broadcasting service. When using frequencies for these services, administrations are urged to use the minimum power required and to take account of the seasonal use of frequencies by the broadcasting service published in accordance with the Radio Regulations. (WRC-07)
- **5.137** On condition that harmful interference is not caused to the maritime mobile service, the bands 6200-6213.5 kHz and 6220.5-6525 kHz may be used exceptionally by stations in the fixed service, communicating only within the boundary of the country in which they are located, with a mean power not exceeding 50 W. At the time of notification of these frequencies, the attention of the Bureau will be drawn to the above conditions.
- **5.138** The following bands:

- 6765-6795 kHz (centre frequency 6780 kHz),
- 433.05-434.79 MHz (centre frequency 433.92 MHz) in Region 1 except in the countries mentioned in No. 5.280, 61-61.5 GHz (centre frequency 61.25 GHz),
- 122-123 GHz (centre frequency 122.5 GHz), and
- 244-246 GHz (centre frequency 245 GHz)
- are designated for industrial, scientific and medical (ISM) applications. The use of these frequency bands for ISM applications shall be subject to special authorization by the administration concerned, in agreement with other administrations whose radiocommunication services might be affected. In applying this provision, administrations shall have due regard to the latest relevant ITU-R Recommendations.
- **5.140** *Additional allocation:* in Angola, Iraq, Kenya, Somalia and Togo, the band 7000-7050 kHz is also allocated to the fixed service on a primary basis. (WRC-12)
- **5.141** *Alternative allocation:* in Egypt, Eritrea, Ethiopia, Guinea, Libya, Madagascar and Niger, the band 7000-7050 kHz is allocated to the fixed service on a primary basis. (WRC-12)
- **5.141A** *Additional allocation:* in Uzbekistan and Kyrgyzstan, the bands 7000-7100 kHz and 7100-7200 kHz are also allocated to the fixed and land mobile services on a secondary basis.
- **5.141B** *Additional allocation:* in Algeria, Saudi Arabia, Australia, Bahrain, Botswana, Brunei Darussalam, China, Comoros, Korea (Rep. of), Diego Garcia, Djibouti, Egypt, United Arab Emirates, Eritrea, Indonesia, Iran (Islamic Republic of), Japan, Jordan, Kuwait, Libya, Morocco, Mauritania, Niger, New Zealand, Oman, Papua New Guinea, Qatar, the Syrian Arab Republic, Singapore, Sudan, South Sudan, Tunisia, Viet Nam and Yemen, the band 7100-7200 kHz is also allocated to the fixed and the mobile, except aeronautical mobile (R), services on a primary basis. (WRC-12)
- 5.142 The use of the band 7200-7300 kHz in Region 2 by the amateur service shall not impose constraints on the broadcasting service intended for use within Region 1 and Region 3. (WRC-12).
- **5.143** *Additional allocation:* **frequencies in** the band 7300-7350 kHz may be used by stations in the fixed service and in the land mobile service, communicating only within the boundary of the country in which they are located, on condition that harmful interference is not caused to the broadcasting service. When using frequencies for these services, administrations are urged to use the minimum power required and to take account of the seasonal use of frequencies by the broadcasting service published in accordance with the Radio Regulations. (WRC-07)
- **5.143A** In Region 3, frequencies in the band 7350-7450 kHz may be used by stations in the fixed service on a primary basis and land mobile service on a secondary basis, communicating only within the boundary of the country in which they are located, on condition that harmful interference is not caused to the broadcasting service. When using frequencies for these services, administrations are urged to use the minimum power required and to take account of the seasonal use of frequencies by the broadcasting service published in accordance with the Radio Regulations. (WRC-12)
- **5.143B** In Region 1, frequencies in the band 7350-7450 kHz may be used by stations in the fixed and land mobile services communicating only within the boundary of the country in which they are located on condition that harmful interference is not caused to the broadcasting service. The total radiated power of each station shall not exceed 24 dBW. (WRC-12)
- **5.143C** *Additional allocation:* in Algeria, Saudi Arabia, Bahrain, Comoros, Djibouti, Egypt, United Arab Emirates, Iran (Islamic Republic of), Jordan, Kuwait, Libya, Morocco, Mauritania, Niger, Oman, Qatar, the Syrian Arab Republic, Sudan, South Sudan, Tunisia and Yemen, the bands 7350-7400 kHz and 7400-7450 kHz are also allocated to the fixed service on a primary basis. (WRC-12)
- **5.143D** In Region 2, frequencies in the band 7350-7400 kHz may be used by stations in the fixed service and in the land mobile service, communicating only within the boundary of the country in which they are located, on condition that harmful interference is not caused to the broadcasting service. When using frequencies for these services, administrations are urged to use the minimum power required and to take account of the seasonal use of frequencies by the broadcasting service published in accordance with the Radio Regulations. (WRC-12)
- **5.144** In Region 3, the stations of those services to which the band 7995-8005 kHz is allocated may transmit standard frequency and time signals.

- **5.145** The conditions for the use of the carrier frequencies 8291 kHz, 12290 kHz and 16420 kHz are prescribed in Articles 31 and 52. (WRC-07)
- **5.145A** Stations in the radiolocation service shall not cause harmful interference to, or claim protection from, stations operating in the fixed service. Applications of the radiolocation service are limited to oceanographic radars operating in accordance with Resolution 612 (Rev.WRC-12). (WRC-12)
- **5.145B** *Alternative allocation:* in Armenia, Austria, Belarus, Moldova, Uzbekistan and Kyrgyzstan, the frequency bands 9305-9355 kHz and 16100-16200 kHz are allocated to the fixed service on a primary basis. (WRC-12)
- **5.146** *Additional allocation:* **frequencies in** the bands 9400-9500 kHz, 11600-11650 kHz, 12050-12100 kHz, 15600-15800 kHz, 17480-17550 kHz and 18900-19020 kHz may be used by stations in the fixed service, communicating only within the boundary of the country in which they are located, on condition that harmful interference is not caused to the broadcasting service. When using frequencies in the fixed service, administrations are urged to use the minimum power required and to take account of the seasonal use of frequencies by the broadcasting service published in accordance with the Radio Regulations. (WRC-07)
- **5.147** On condition that harmful interference is not caused to the broadcasting service, frequencies in the bands 9775-9900 kHz, 11650-11700 kHz and 11975-12050 kHz may be used by stations in the fixed service communicating only within the boundary of the country in which they are located, each station using a total radiated power not exceeding 24 dBW.
- **5.149** In making assignments to stations of other services to which the bands:

13360-13410 kHz,	23.07-23.12 GHz,
25550-25670 kHz,	31.2-31.3 GHz,
37.5-38.25 MHz,	31.5-31.8 GHz in Regions 1 and 3,
73-74.6 MHz in Regions 1 and 3,	36.43-36.5 GHz,
150.05-153 MHz in Region 1,	42.5-43.5 GHz,
322-328.6 MHz,	48.94-49.04 GHz,
406.1-410 MHz,	76-86 GHz,
608-614 MHz in Regions 1 and 3,	92-94 GHz,
1330-1400 MHz,	94.1-100 GHz,
1610.6-1613.8 MHz,	102-109.5 GHz,
1660-1670 MHz,	111.8-114.25 GHz,
1718.8-1722.2 MHz,	128.33-128.59 GHz,
2655-2690 MHz,	129.23-129.49 GHz,
3260-3267 MHz,	130-134 GHz,
3332-3339 MHz,	136-148.5 GHz,
3345.8-3352.5 MHz,	151.5-158.5 GHz,
4825-4835 MHz,	168.59-168.93 GHz,
4950-4990 MHz,	171.11-171.45 GHz,
4990-5000 MHz,	172.31-172.65 GHz,
6650-6675.2 MHz,	173.52-173.85 GHz,
10.6-10.68 GHz,	195.75-196.15 GHz,
14.47-14.5 GHz,	209-226 GHz,
22.01-22.21 GHz,	241-250 GHz,
22.21-22.5 GHz,	252-275 GHz
22.81-22.86 GHz,	

are allocated, administrations are urged to take all practicable steps to protect the radio astronomy service from harmful interference. Emissions from spaceborne or airborne stations can be particularly serious sources of interference to the radio astronomy service (see Nos. 4.5 and 4.6 and Article 29). (WRC-07)

5.149A Alternative allocation: in Armenia, Austria, Belarus, Moldova, Uzbekistan and Kyrgyzstan, the frequency band 13450-13550 kHz is allocated to the fixed service on a primary basis and to the mobile, except aeronautical mobile (R), service on a secondary basis. (WRC-12)

5.150 The following bands:

- 13553-13567 kHz (centre frequency 13560 kHz),
- 26957-27283 kHz (centre frequency 27120 kHz),
- 40.66-40.70 MHz (centre frequency 40.68 MHz),
- 902-928 MHz in Region 2 (centre frequency 915 MHz),
- 2400-2500 MHz (centre frequency 2450 MHz),
- 5725-5875 MHz (centre frequency 5800 MHz), and
- 24-24.25 GHz (centre frequency 24.125 GHz)

are also designated for industrial, scientific and medical (ISM) applications. Radiocommunication services operating within these bands must accept harmful interference which may be caused by these applications. ISM equipment operating in these bands is subject to the provisions of No. 15.13.

- **5.151** *Additional allocation:* frequencies in the bands 13570-13600 kHz and 13800-13870 kHz may be used by stations in the fixed service and in the mobile except aeronautical mobile (R) service, communicating only within the boundary of the country in which they are located, on the condition that harmful interference is not caused to the broadcasting service. When using frequencies in these services, administrations are urged to use the minimum power required and to take account of the seasonal use of frequencies by the broadcasting service published in accordance with the Radio Regulations. (WRC-07)
- **5.152** *Additional allocation:* in Armenia, Azerbaijan, China, Côte d'Ivoire, the Russian Federation, Georgia, Iran (Islamic Republic of), Kazakhstan, Uzbekistan, Kyrgyzstan, Tajikistan, Turkmenistan and Ukraine, the band 14250-14350 kHz is also allocated to the fixed service on a primary basis. Stations of the fixed service shall not use a radiated power exceeding 24 dBW.
- **5.153** In Region 3, the stations of those services to which the band 15995-16005 kHz is allocated may transmit standard frequency and time signals.
- **5.154** *Additional allocation:* in Armenia, Azerbaijan, the Russian Federation, Georgia, Kazakhstan, Kyrgyzstan, Tajikistan, Turkmenistan and Ukraine, the band 18068-18168 kHz is also allocated to the fixed service on a primary basis for use within their boundaries, with a peak envelope power not exceeding 1 kW.
- **5.155** *Additional allocation:* in Armenia, Azerbaijan, Belarus, the Russian Federation, Georgia, Kazakhstan, Moldova, Mongolia, Uzbekistan, Kyrgyzstan, Slovakia, Tajikistan, Turkmenistan and Ukraine, the band 21850-21870 kHz is also allocated to the aeronautical mobile (R) service on a primary basis. (WRC-07)
- **5.155A** In Armenia, Azerbaijan, Belarus, the Russian Federation, Georgia, Kazakhstan, Moldova, Mongolia, Uzbekistan, Kyrgyzstan, Slovakia, Tajikistan, Turkmenistan and Ukraine, the use of the band 21850-21870 kHz by the fixed service is limited to provision of services related to aircraft flight safety. (WRC-07)
- **5.155B** The band 21870-21924 kHz is used by the fixed service for provision of services related to aircraft flight safety.
- **5.156** Additional allocation: in Nigeria, the band 22720-23200 kHz is also allocated to the meteorological aids service (radiosondes) on a primary basis.
- **5.156A** The use of the band 23200-23350 kHz by the fixed service is limited to provision of services related to aircraft flight safety.
- **5.157** The use of the band 23350-24000 kHz by the maritime mobile service is limited to inter-ship radiotelegraphy.
- **5.158** *Alternative allocation:* in Armenia, Austria, Belarus, Moldova, Uzbekistan and Kyrgyzstan, the frequency band 24450-24600 kHz is allocated to the fixed and land mobile services on a primary basis. (WRC-12)
- **5.159** *Alternative allocation:* in Armenia, Austria, Belarus, Moldova, Uzbekistan and Kyrgyzstan, the frequency band 39-39.5 MHz is allocated to the fixed and mobile services on a primary basis. (WRC-12)
- **5.160** *Additional allocation:* in Botswana, Burundi, Dem. Rep. of the Congo and Rwanda, the band 41-44 MHz is also allocated to the aeronautical radionavigation service on a primary basis. (WRC-12)

- **5.161** *Additional allocation:* in Iran (Islamic Republic of) and Japan, the band 41-44 MHz is also allocated to the radiolocation service on a secondary basis.
- **5.161A** *Additional allocation:* in Korea (Rep. of) and the United States, the frequency bands 41.015-41.665 MHz and 43.35-44 MHz are also allocated to the radiolocation service on a primary basis. Stations in the radiolocation service shall not cause harmful interference to, or claim protection from, stations operating in the fixed or mobile services. Applications of the radiolocation service are limited to oceanographic radars operating in accordance with Resolution 612 (Rev.WRC-12). (WRC-12)
- **5.161B** *Alternative allocation:* in Albania, Germany, Armenia, Austria, Belarus, Belgium, Bosnia and Herzegovina, Bulgaria, Cyprus, Vatican, Croatia, Denmark, Spain, Estonia, Finland, France, Greece, Hungary, Ireland, Iceland, Italy, Latvia, The Former Yugoslav Rep. of Macedonia, Liechtenstein, Lithuania, Luxembourg, Malta, Moldova, Monaco, Montenegro, Norway, Uzbekistan, Netherlands, Poland, Portugal, Kyrgyzstan, Slovakia, Czech Rep., Romania, United Kingdom, San Marino, Slovenia, Sweden, Switzerland, Turkey and Ukraine, the frequency band 42-42.5 MHz is allocated to the fixed and mobile services on a primary basis. (WRC-12)
- **5.162** *Additional allocation:* in Australia, the band 44-47 MHz is also allocated to the broadcasting service on a primary basis. (WRC-12)
- **5.162A** *Additional allocation:* in Germany, Austria, Belgium, Bosnia and Herzegovina, China, Vatican, Denmark, Spain, Estonia, the Russian Federation, Finland, France, Ireland, Iceland, Italy, Latvia, The Former Yugoslav Republic of Macedonia, Liechtenstein, Lithuania, Luxembourg, Monaco, Montenegro, Norway, the Netherlands, Poland, Portugal, the Czech Rep., the United Kingdom, Serbia, Slovenia, Sweden and Switzerland the band 46-68 MHz is also allocated to the radiolocation service on a secondary basis. This use is limited to the operation of wind profiler radars in accordance with Resolution 217 (WRC-97). (WRC-12)
- **5.163** *Additional allocation:* in Armenia, Belarus, the Russian Federation, Georgia, Hungary, Kazakhstan, Latvia, Moldova, Uzbekistan, Kyrgyzstan, Tajikistan, Turkmenistan and Ukraine, the bands 47-48.5 MHz and 56.5-58 MHz are also allocated to the fixed and land mobile services on a secondary basis. (WRC-12)
- **5.164** *Additional allocation:* in Albania, Algeria, Germany, Austria, Belgium, Bosnia and Herzegovina, Botswana, Bulgaria, Côte d'Ivoire, Denmark, Spain, Estonia, Finland, France, Gabon, Greece, Ireland, Israel, Italy, Jordan, Lebanon, Libya, Liechtenstein, Lithuania, Luxembourg, Madagascar, Mali, Malta, Morocco, Mauritania, Monaco, Montenegro, Nigeria, Norway, the Netherlands, Poland, Syrian Arab Republic, Slovakia, Czech Rep., Romania, the United Kingdom, Serbia, Slovenia, Sweden, Switzerland, Swaziland, Chad, Togo, Tunisia and Turkey, the band 47-68 MHz, in South Africa the band 47-50 MHz, and in Latvia the band 48.5-56.5 MHz, are also allocated to the land mobile service on a primary basis. However, stations of the land mobile service in the countries mentioned in connection with each band referred to in this footnote shall not cause harmful interference to, or claim protection from, existing or planned broadcasting stations of countries other than those mentioned in connection with the band. (WRC-12)
- **5.165** *Additional allocation:* in Angola, Cameroon, Congo (Rep. of the), Madagascar, Mozambique, Niger, Somalia, Sudan, South Sudan, Tanzania and Chad, the band 47-68 MHz is also allocated to the fixed and mobile, except aeronautical mobile, services on a primary basis. (WRC-12)
- **5.166** Alternative allocation: in New Zealand, the band 50-51 MHz is allocated to the fixed and mobile services on a primary basis; the band 53-54 MHz is allocated to the fixed and mobile services on a primary basis. (WRC-12)
- **5.167** *Alternative allocation:* in Bangladesh, Brunei Darussalam, India, Iran (Islamic Republic of), Pakistan, Singapore and Thailand, the band 50-54 MHz is allocated to the fixed, mobile and broadcasting services on a primary basis. (WRC-07)
- **5.167A** *Additional allocation:* in Indonesia, the band 50-54 MHz is also allocated to the fixed, mobile and broadcasting services on a primary basis. (WRC-07)
- **5.168** *Additional allocation:* in Australia, China and the Dem. People's Rep. of Korea, the band 50-54 MHz is also allocated to the broadcasting service on a primary basis.
- **5.169** *Alternative allocation:* in Botswana, Lesotho, Malawi, Namibia, the Dem. Rep. of the Congo, Rwanda, South Africa, Swaziland, Zambia and Zimbabwe, the band 50-54 MHz is allocated to the amateur service on a primary basis. In Senegal, the band 50-51 MHz is allocated to the amateur service on a primary basis. (WRC-12)

- **5.170** Additional allocation: in New Zealand, the band 51-53 MHz is also allocated to the fixed and mobile services on a primary basis.
- 5.171 Additional allocation: in Botswana, Lesotho, Malawi, Mali, Namibia, Dem. Rep. of the Congo, Rwanda, South Africa, Swaziland, Zambia and Zimbabwe, the band 54-68 MHz is also allocated to the fixed and mobile. except aeronautical mobile, services on a primary basis. (WRC-12)
- 5.172 Different category of service: in the French overseas departments and communities in Region 2, Guyana. Jamaica and Mexico, the allocation of the band 54-68 MHz to the fixed and mobile services is on a primary basis (see No. 5.33).
- **5.173** Different category of service: in the French overseas departments and communities in Region 2, Guyana, Jamaica and Mexico, the allocation of the band 68-72 MHz to the fixed and mobile services is on a primary basis (see No. 5.33).
- 5.175 Alternative allocation: in Armenia, Azerbaijan, Belarus, the Russian Federation, Georgia, Kazakhstan, Moldova, Uzbekistan, Kyrgyzstan, Tajikistan, Turkmenistan and Ukraine, the bands 68-73 MHz and 76-87.5 MHz are allocated to the broadcasting service on a primary basis. In Latvia and Lithuania, the bands 68-73 MHz and 76-87.5 MHz are allocated to the broadcasting and mobile, except aeronautical mobile, services on a primary basis. The services to which these bands are allocated in other countries and the broadcasting service in the countries listed above are subject to agreements with the neighbouring countries concerned. (WRC-07)
- **5.176** Additional allocation: in Australia, China, Korea (Rep. of), the Philippines, the Dem. People's Rep. of Korea and Samoa, the band 68-74 MHz is also allocated to the broadcasting service on a primary basis. (WRC-07)
- 5.177 Additional allocation: in Armenia, Azerbaijan, Belarus, the Russian Federation, Georgia, Kazakhstan, Uzbekistan, Kyrgyzstan, Tajikistan, Turkmenistan and Ukraine, the band 73-74 MHz is also allocated to the broadcasting service on a primary basis, subject to agreement obtained under No. 9.21. (WRC-07)
- **5.178** Additional allocation: in Colombia, Cuba, El Salvador, Guatemala, Guyana, Honduras and Nicaragua, the band 73-74.6 MHz is also allocated to the fixed and mobile services on a secondary basis. (WRC-12)
- **5.179** Additional allocation: in Armenia, Azerbaijan, Belarus, China, the Russian Federation, Georgia, Kazakhstan, Lithuania, Mongolia, Kyrgyzstan, Tajikistan, Turkmenistan and Ukraine, the bands 74.6-74.8 MHz and 75.2-75.4 MHz are also allocated to the aeronautical radionavigation service, on a primary basis, for ground-based transmitters only. (WRC-12)
- **5.180** The frequency 75 MHz is assigned to marker beacons. Administrations shall refrain from assigning frequencies close to the limits of the guardband to stations of other services which, because of their power or geographical position, might cause harmful interference or otherwise place a constraint on marker beacons.

Every effort should be made to improve further the characteristics of airborne receivers and to limit the power of transmitting stations close to the limits 74.8 MHz and 75.2 MHz.

- **5.181** Additional allocation: in Egypt, Israel and the Syrian Arab Republic, the band 74.8-75.2 MHz is also allocated to the mobile service on a secondary basis, subject to agreement obtained under No. 9.21. In order to ensure that harmful interference is not caused to stations of the aeronautical radionavigation service, stations of the mobile service shall not be introduced in the band until it is no longer required for the aeronautical radionavigation service by any administration which may be identified in the application of the procedure invoked under No. 9.21.
- **5.182** Additional allocation: in Western Samoa, the band 75.4-87 MHz is also allocated to the broadcasting service on a primary basis.
- **5.183** Additional allocation: in China, Korea (Rep. of), Japan, the Philippines and the Dem. People's Rep. of Korea, the band 76-87 MHz is also allocated to the broadcasting service on a primary basis.
- **5.185** Different category of service: in the United States, the French overseas departments and communities in Region 2, Guyana, Jamaica, Mexico and Paraguay, the allocation of the band 76-88 MHz to the fixed and mobile services is on a primary basis (see No. 5.33).
- 5.187 Alternative allocation: in Albania, the band 81-87.5 MHz is allocated to the broadcasting service on a primary basis and used in accordance with the decisions contained in the Final Acts of the Special Regional Conference (Geneva, 1960).

4-82

- **5.188** *Additional allocation:* in Australia, the band 85-87 MHz is also allocated to the broadcasting service on a primary basis. The introduction of the broadcasting service in Australia is subject to special agreements between the administrations concerned.
- **5.190** Additional allocation: in Monaco, the band 87.5-88 MHz is also allocated to the land mobile service on a primary basis, subject to agreement obtained under No. 9.21.
- **5.192** *Additional allocation:* in China and Korea (Rep. of), the band 100-108 MHz is also allocated to the fixed and mobile services on a primary basis.
- **5.194** *Additional allocation:* in Azerbaijan, Kyrgyzstan, Somalia and Turkmenistan, the band 104-108 MHz is also allocated to the mobile, except aeronautical mobile (R), service on a secondary basis. (WRC-07)
- **5.197** Additional allocation: in the Syrian Arab Republic, the band 108-111.975 MHz is also allocated to the mobile service on a secondary basis, subject to agreement obtained under No. 9.21. In order to ensure that harmful interference is not caused to stations of the aeronautical radionavigation service, stations of the mobile service shall not be introduced in the band until it is no longer required for the aeronautical radionavigation service by any administration which may be identified in the application of the procedures invoked under No. 9.21. (WRC-12)
- **5.197A** *Additional allocation:* the band 108-117.975 MHz is also allocated on a primary basis to the aeronautical mobile (R) service, limited to systems operating in accordance with recognized international aeronautical standards. Such use shall be in accordance with Resolution 413 (Rev.WRC-12). The use of the band 108-112 MHz by the aeronautical mobile (R) service shall be limited to systems composed of ground-based transmitters and associated receivers that provide navigational information in support of air navigation functions in accordance with recognized international aeronautical standards. (FCC)
- **5.200** In the band 117.975-137 MHz, the frequency 121.5 MHz is the aeronautical emergency frequency and, where required, the frequency 123.1 MHz is the aeronautical frequency auxiliary to 121.5 MHz. Mobile stations of the maritime mobile service may communicate on these frequencies under the conditions laid down in Article 31 for distress and safety purposes with stations of the aeronautical mobile service. (WRC-07)
- **5.201** *Additional allocation:* in Angola, Armenia, Azerbaijan, Belarus, Bulgaria, Estonia, the Russian Federation, Georgia, Hungary, Iran (Islamic Republic of), Iraq (Republic of), Japan, Kazakhstan, Latvia, Moldova, Mongolia, Mozambique, Uzbekistan, Papua New Guinea, Poland, Kyrgyzstan, Romania, Tajikistan, Turkmenistan and Ukraine, the band 132-136 MHz is also allocated to the aeronautical mobile (OR) service on a primary basis. In assigning frequencies to stations of the aeronautical mobile (OR) service, the administration shall take account of the frequencies assigned to stations in the aeronautical mobile (R) service. (WRC-12)
- **5.202** *Additional allocation:* in Saudi Arabia, Armenia, Azerbaijan, Belarus, Bulgaria, the United Arab Emirates, the Russian Federation, Georgia, Iran (Islamic Republic of), Jordan, Latvia, Oman, Uzbekistan, Poland, the Syrian Arab Republic, Kyrgyzstan, Romania, Tajikistan, Turkmenistan and Ukraine, the band 136-137 MHz is also allocated to the aeronautical mobile (OR) service on a primary basis. In assigning frequencies to stations of the aeronautical mobile (OR) service, the administration shall take account of the frequencies assigned to stations in the aeronautical mobile (R) service. (WRC-12).
- **5.204** *Different category of service:* in Afghanistan, Saudi Arabia, Bahrain, Bangladesh, Brunei Darussalam, China, Cuba, the United Arab Emirates, India, Indonesia, Iran (Islamic Republic of), Iraq, Kuwait, Montenegro, Oman, Pakistan, the Philippines, Qatar, Serbia, Singapore, Thailand and Yemen, the band 137-138 MHz is allocated to the fixed and mobile, except aeronautical mobile (R), services on a primary basis (see No. 5.33). (WRC-07)
- **5.205** *Different category of service:* in Israel and Jordan, the allocation of the band 137-138 MHz to the fixed and mobile, except aeronautical mobile, services is on a primary basis (see No. 5.33).
- **5.206** *Different category of service:* in Armenia, Azerbaijan, Belarus, Bulgaria, Egypt, the Russian Federation, Finland, France, Georgia, Greece, Kazakhstan, Lebanon, Moldova, Mongolia, Uzbekistan, Poland, Kyrgyzstan, the Syrian Arab Republic, Slovakia, the Czech Rep., Romania, Tajikistan, Turkmenistan and Ukraine, the allocation of the band 137-138 MHz to the aeronautical mobile (OR) service is on a primary basis (see No. 5.33).
- **5.207** *Additional allocation:* in Australia, the band 137-144 MHz is also allocated to the broadcasting service on a primary basis until that service can be accommodated within regional broadcasting allocations.
- **5.208** The use of the band 137-138 MHz by the mobile-satellite service is subject to coordination under No. 9.11A.

5.208A In making assignments to space stations in the mobile-satellite service in the bands 137-138 MHz, 387-390 MHz and 400.15-401 MHz, administrations shall take all practicable steps to protect the radio astronomy service in the bands 150.05-153 MHz, 322-328.6 MHz, 406.1-410 MHz and 608-614 MHz from harmful interference from unwanted emissions. The threshold levels of interference detrimental to the radio astronomy service are shown in the relevant ITU-R Recommendation. (WRC-07)

5.208B In the bands:

137-138 MHz, 387-390 MHz, 400.15-401 MHz, 1452-1492 MHz, 1525-1610 MHz, 1613.8-1626.5 MHz, 2655-2690 MHz, 21.4-22 GHz,

Resolution 739 (Rev.WRC-07) applies. (WRC-07) (FCC)

- **5.209** The use of the bands 137-138 MHz, 148-150.05 MHz, 399.9-400.05 MHz, 400.15-401 MHz, 454-456 MHz and 459-460 MHz by the mobile-satellite service is limited to non-geostationary-satellite systems.
- **5.210** *Additional allocation:* in Italy, the Czech Rep. and the United Kingdom, the bands 138-143.6 MHz and 143.65-144 MHz are also allocated to the space research service (space-to-Earth) on a secondary basis. (WRC-07)
- **5.211** *Additional allocation:* in Germany, Saudi Arabia, Austria, Bahrain, Belgium, Denmark, the United Arab Emirates, Spain, Finland, Greece, Ireland, Israel, Kenya, Kuwait, The Former Yugoslav Republic of Macedonia, Lebanon, Liechtenstein, Luxembourg, Mali, Malta, Montenegro, Norway, the Netherlands, Qatar, Slovakia, the United Kingdom, Serbia, Slovenia, Somalia, Sweden, Switzerland, Tanzania, Tunisia and Turkey, the band 138-144 MHz is also allocated to the maritime mobile and land mobile services on a primary basis. (WRC-12)
- **5.212** Alternative allocation: in Angola, Botswana, Cameroon, the Central African Rep., Congo (Rep. of the), Gabon, Gambia, Ghana, Guinea, Iraq, Jordan, Lesotho, Liberia, Libya, Malawi, Mozambique, Namibia, Niger, Oman, Uganda, Syrian Arab Republic, the Dem. Rep. of the Congo, Rwanda, Sierra Leone, South Africa, Swaziland, Chad, Togo, Zambia and Zimbabwe, the band 138-144 MHz is allocated to the fixed and mobile services on a primary basis. (WRC-12)
- **5.213** *Additional allocation:* in China, the band 138-144 MHz is also allocated to the radiolocation service on a primary basis.
- **5.214** *Additional allocation:* in Eritrea, Ethiopia, Kenya, The Former Yugoslav Republic of Macedonia, Montenegro, Serbia, Somalia, Sudan, South Sudan and Tanzania, the band 138-144 MHz is also allocated to the fixed service on a primary basis. (WRC-12)
- **5.216** *Additional allocation:* in China, the band 144-146 MHz is also allocated to the aeronautical mobile (OR) service on a secondary basis.
- **5.217** *Alternative allocation:* in Afghanistan, Bangladesh, Cuba, Guyana and India, the band 146-148 MHz is allocated to the fixed and mobile services on a primary basis.
- **5.218** *Additional allocation:* the band 148-149.9 MHz is also allocated to the space operation service (Earth-to-space) on a primary basis, subject to agreement obtained under No. 9.21. The bandwidth of any individual transmission shall not exceed \pm 25 kHz.
- **5.219** The use of the band 148-149.9 MHz by the mobile-satellite service is subject to coordination under No. 9.11A. The mobile-satellite service shall not constrain the development and use of the fixed, mobile and space operation services in the band 148-149.9 MHz.
- **5.220** The use of the bands 149.9-150.05 MHz and 399.9-400.05 MHz by the mobile-satellite service is subject to coordination under No. 9.11A. The mobile-satellite service shall not constrain the development and use of the radionavigation-satellite service in the bands 149.9-150.05 MHz and 399.9-400.05 MHz.

- 5.221 Stations of the mobile-satellite service in the band 148-149.9 MHz shall not cause harmful interference to, or claim protection from, stations of the fixed or mobile services operating in accordance with the Table of Frequency Allocations in the following countries: Albania, Algeria, Germany, Saudi Arabia, Australia, Austria, Bahrain, Bangladesh, Barbados, Belarus, Belgium, Benin, Bosnia and Herzegovina, Botswana, Brunei Darussalam, Bulgaria, Cameroon, China, Cyprus, Congo (Rep. of the), Korea (Rep. of), Côte d'Ivoire, Croatia, Cuba, Denmark, Djibouti, Egypt, the United Arab Emirates, Eritrea, Spain, Estonia, Ethiopia, the Russian Federation, Finland, France, Gabon, Ghana, Greece, Guinea, Guinea Bissau, Hungary, India, Iran (Islamic Republic of), Ireland, Iceland, Israel, Italy, Jamaica, Japan, Jordan, Kazakhstan, Kenya, Kuwait, The Former Yugoslav Republic of Macedonia, Lesotho, Latvia, Lebanon, Libya, Liechtenstein, Lithuania, Luxembourg, Malaysia, Mali, Malta, Mauritania, Moldova, Mongolia, Montenegro, Mozambique, Namibia, Norway, New Zealand, Oman, Uganda, Uzbekistan, Pakistan, Panama, Papua New Guinea, Paraguay, the Netherlands, the Philippines, Poland, Portugal, Qatar, the Syrian Arab Republic, Kyrgyzstan, Dem. People's Rep. of Korea, Slovakia, Romania, the United Kingdom, Senegal, Serbia, Sierra Leone, Singapore, Slovenia, Sudan, Sri Lanka, South Africa, Sweden, Switzerland, Swaziland, Tanzania, Chad, Thailand, Togo, Tonga, Trinidad and Tobago, Tunisia, Turkey, Ukraine, Viet Nam, Yemen, Zambia and Zimbabwe. (WRC-12)
- **5.222** Emissions of the radionavigation-satellite service in the bands 149.9-150.05 MHz and 399.9-400.05 MHz may also be used by receiving earth stations of the space research service.
- **5.223** Recognizing that the use of the band 149.9-150.05 MHz by the fixed and mobile services may cause harmful interference to the radionavigation-satellite service, administrations are urged not to authorize such use in application of No. 4.4.
- **5.224A** The use of the bands 149.9-150.05 MHz and 399.9-400.05 MHz by the mobile-satellite service (Earth-to-space) is limited to the land mobile-satellite service (Earth-to-space) until 1 January 2015.
- **5.224B** The allocation of the bands 149.9-150.05 MHz and 399.9-400.05 MHz to the radionavigation-satellite service shall be effective until 1 January 2015.
- **5.225** *Additional allocation:* in Australia and India, the band 150.05-153 MHz is also allocated to the radio astronomy service on a primary basis.
- **5.225A** Additional allocation: in Algeria, Armenia, Azerbaijan, Belarus, China, the Russian Federation, France, Iran (Islamic Republic of), Kazakhstan, Uzbekistan, Kyrgyzstan, Tajikistan, Turkmenistan, Ukraine and Viet Nam, the frequency band 154-156 MHz is also allocated to the radiolocation service on a primary basis. The usage of the frequency band 154-156 MHz by the radiolocation service shall be limited to space-object detection systems operating from terrestrial locations. The operation of stations in the radiolocation service in the frequency band 154-156 MHz shall be subject to agreement obtained under No. 9.21. For the identification of potentially affected administrations in Region 1, the instantaneous field-strength value of 12 dB(µV/m) for 10% of the time produced at 10 m above ground level in the 25 kHz reference frequency band at the border of the territory of any other administration shall be used. For the identification of potentially affected administrations in Region 3, the interference-to-noise ratio (I/N) value of -6 dB (N = -161 dBW/4 kHz), or -10 dB for applications with greater protection requirements, such as public protection and disaster relief (PPDR (N = -161 dBW/4 kHz)), for 1% of the time produced at 60 m above ground level at the border of the territory of any other administration shall be used. In the frequency bands 156.7625-156.8375 MHz, 156.5125-156.5375 MHz, 161.9625-161.9875 MHz, 162.0125-162.0375 MHz, out-of-band e.i.r.p. of space surveillance radars shall not exceed -16 dBW. Frequency assignments to the radiolocation service under this allocation in Ukraine shall not be used without the agreement of Moldova. (WRC-12)
- **5.226** The frequency 156.525 MHz is the international distress, safety and calling frequency for the maritime mobile VHF radiotelephone service using digital selective calling (DSC). The conditions for the use of this frequency and the band 156.4875-156.5625 MHz are contained in Articles 31 and 52, and in Appendix 18.

The frequency 156.8 MHz is the international distress, safety and calling frequency for the maritime mobile VHF radiotelephone service. The conditions for the use of this frequency and the band 156.7625-156.8375 MHz are contained in Article 31 and Appendix 18.

In the bands 156-156.4875 MHz, 156.5625-156.7625 MHz, 156.8375-157.45 MHz, 160.6-160.975 MHz and 161.475-162.05 MHz, each administration shall give priority to the maritime mobile service on only such frequencies as are assigned to stations of the maritime mobile service by the administration (see Articles 31 and 52, and Appendix 18).

Any use of frequencies in these bands by stations of other services to which they are allocated should be avoided in areas where such use might cause harmful interference to the maritime mobile VHF radiocommunication service.

However, the frequencies 156.8 MHz and 156.525 MHz and the frequency bands in which priority is given to the maritime mobile service may be used for radiocommunications on inland waterways subject to agreement between interested and affected administrations and taking into account current frequency usage and existing agreements. (WRC-07)

- **5.227** *Additional allocation:* the bands 156.4875-156.5125 MHz and 156.5375-156.5625 MHz are also allocated to the fixed and land mobile services on a primary basis. The use of these bands by the fixed and land mobile services shall not cause harmful interference to nor claim protection from the maritime mobile VHF radiocommunication service. (WRC-07)
- **5.228** The use of the frequency bands 156.7625-156.7875 MHz and 156.8125-156.8375 MHz by the mobile-satellite service (Earth-to-space) is limited to the reception of automatic identification system (AIS) emissions of long-range AIS broadcast messages (Message 27, see the most recent version of Recommendation ITU-R M.1371). With the exception of AIS emissions, emissions in these frequency bands by systems operating in the maritime mobile service for communications shall not exceed 1 W. (WRC-12)
- **5.228A** The frequency bands 161.9625-161.9875 MHz and 162.0125-162.0375 MHz may be used by aircraft stations for the purpose of search and rescue operations and other safety-related communications. (WRC-12)
- **5.228B** The use of the frequency bands 161.9625-161.9875 MHz and 162.0125-162.0375 MHz by the fixed and land mobile services shall not cause harmful interference to, or claim protection from, the maritime mobile service. (WRC-12)
- **5.228C** The use of the frequency bands 161.9625-161.9875 MHz and 162.0125-162.0375 MHz by the maritime mobile service and the mobile-satellite (Earth-to-space) service is limited to the automatic identification system (AIS). The use of these frequency bands by the aeronautical mobile (OR) service is limited to AIS emissions from search and rescue aircraft operations. The AIS operations in these frequency bands shall not constrain the development and use of the fixed and mobile services operating in the adjacent frequency bands. (WRC-12)
- **5.228D** The frequency bands 161.9625-161.9875 MHz (AIS 1) and 162.0125-162.0375 MHz (AIS 2) may continue to be used by the fixed and mobile services on a primary basis until 1 January 2025, at which time this allocation shall no longer be valid. Administrations are encouraged to make all practicable efforts to discontinue the use of these bands by the fixed and mobile services prior to the transition date. During this transition period, the maritime mobile service in these frequency bands has priority over the fixed, land mobile and aeronautical mobile services. (WRC-12)
- **5.228E** The use of the automatic identification system in the frequency bands 161.9625-161.9875 MHz and 162.0125-162.0375 MHz by the aeronautical mobile (OR) service is limited to aircraft stations for the purpose of search and rescue operations and other safety-related communications. (WRC-12)
- **5.228F** The use of the frequency bands 161.9625-161.9875 MHz and 162.0125-162.0375 MHz by the mobile-satellite service (Earth-to-space) is limited to the reception of automatic identification system emissions from stations operating in the maritime mobile service. (WRC-12)
- **5.229** Alternative allocation: in Morocco, the band 162-174 MHz is allocated to the broadcasting service on a primary basis. The use of this band shall be subject to agreement with administrations having services, operating or planned, in accordance with the Table which are likely to be affected. Stations in existence on 1 January 1981, with their technical characteristics as of that date, are not affected by such agreement.
- **5.230** Additional allocation: in China, the band 163-167 MHz is also allocated to the space operation service (space-to-Earth) on a primary basis, subject to agreement obtained under No. 9.21.
- **5.231** *Additional allocation:* in Afghanistan and China, the band 167-174 MHz is also allocated to the broadcasting service on a primary basis. The introduction of the broadcasting service into this band shall be subject to agreement with the neighbouring countries in Region 3 whose services are likely to be affected. (WRC-12)
- **5.232** Additional allocation: in Japan, the band 170-174 MHz is also allocated to the broadcasting service on a primary basis.

- **5.233** *Additional allocation:* in China, the band 174-184 MHz is also allocated to the space research (space-to-Earth) and the space operation (space-to-Earth) services on a primary basis, subject to agreement obtained under No. 9.21. These services shall not cause harmful interference to, or claim protection from, existing or planned broadcasting stations.
- **5.234** *Different category of service:* in Mexico, the allocation of the band 174-216 MHz to the fixed and mobile services is on a primary basis (see No. 5.33).
- **5.235** Additional allocation: in Germany, Austria, Belgium, Denmark, Spain, Finland, France, Israel, Italy, Liechtenstein, Malta, Monaco, Norway, the Netherlands, the United Kingdom, Sweden and Switzerland, the band 174-223 MHz is also allocated to the land mobile service on a primary basis. However, the stations of the land mobile service shall not cause harmful interference to, or claim protection from, broadcasting stations, existing or planned, in countries other than those listed in this footnote.
- **5.237** *Additional allocation:* in Congo (Rep. of the), Egypt, Eritrea, Ethiopia, Gambia, Guinea, Libya, Mali, Sierra Leone, Somalia and Chad, the band 174-223 MHz is also allocated to the fixed and mobile services on a secondary basis. (WRC-12)
- **5.238** *Additional allocation:* in Bangladesh, India, Pakistan and the Philippines, the band 200-216 MHz is also allocated to the aeronautical radionavigation service on a primary basis.
- **5.240** *Additional allocation:* in China and India, the band 216-223 MHz is also allocated to the aeronautical radionavigation service on a primary basis and to the radiolocation service on a secondary basis.
- **5.241** In Region 2, no new stations in the radiolocation service may be authorized in the band 216-225 MHz. Stations authorized prior to 1 January 1990 may continue to operate on a secondary basis.
- **5.242** *Additional allocation:* in Canada, the band 216-220 MHz is also allocated to the land mobile service on a primary basis.
- **5.243** *Additional allocation:* in Somalia, the band 216-225 MHz is also allocated to the aeronautical radionavigation service on a primary basis, subject to not causing harmful interference to existing or planned broadcasting services in other countries.
- **5.245** *Additional allocation:* in Japan, the band 222-223 MHz is also allocated to the aeronautical radionavigation service on a primary basis and to the radiolocation service on a secondary basis.
- **5.246** Alternative allocation: in Spain, France, Israel and Monaco, the band 223-230 MHz is allocated to the broadcasting and land mobile services on a primary basis (see No. 5.33) on the basis that, in the preparation of frequency plans, the broadcasting service shall have prior choice of frequencies; and allocated to the fixed and mobile, except land mobile, services on a secondary basis. However, the stations of the land mobile service shall not cause harmful interference to, or claim protection from, existing or planned broadcasting stations in Morocco and Algeria.
- **5.247** *Additional allocation:* in Saudi Arabia, Bahrain, the United Arab Emirates, Jordan, Oman, Qatar and Syrian Arab Republic, the band 223-235 MHz is also allocated to the aeronautical radionavigation service on a primary basis.
- **5.250** *Additional allocation:* in China, the band 225-235 MHz is also allocated to the radio astronomy service on a secondary basis.
- **5.251** Additional allocation: in Nigeria, the band 230-235 MHz is also allocated to the aeronautical radionavigation service on a primary basis, subject to agreement obtained under No. 9.21.
- **5.252** *Alternative allocation:* in Botswana, Lesotho, Malawi, Mozambique, Namibia, South Africa, Swaziland, Zambia and Zimbabwe, the bands 230-238 MHz and 246-254 MHz are allocated to the broadcasting service on a primary basis, subject to agreement obtained under No. 9.21.
- **5.254** The bands 235-322 MHz and 335.4-399.9 MHz may be used by the mobile-satellite service, subject to agreement obtained under No. 9.21, on condition that stations in this service do not cause harmful interference to those of other services operating or planned to be operated in accordance with the Table of Frequency Allocations except for the additional allocation made in footnote No. 5.256A.

- **5.255** The bands 312-315 MHz (Earth-to-space) and 387-390 MHz (space-to-Earth) in the mobile-satellite service may also be used by non-geostationary-satellite systems. Such use is subject to coordination under No. 9.11A.
- **5.256** The frequency 243 MHz is the frequency in this band for use by survival craft stations and equipment used for survival purposes. (WRC-07)
- **5.256A** Additional allocation: in China, the Russian Federation, Kazakhstan and Ukraine, the band 258-261 MHz is also allocated to the space research service (Earth-to-space) and space operation service (Earth-to-space) on a primary basis. Stations in the space research service (Earth-to-space) and space operation service (Earth-to-space) shall not cause harmful interference to, nor claim protection from, nor constrain the use and development of the mobile service systems and mobile-satellite service systems operating in the band. Stations in space research service (Earth-to-space) and space operation service (Earth-to-space) shall not constrain the future development of fixed service systems of other countries.
- **5.257** The band 267-272 MHz may be used by administrations for space telemetry in their countries on a primary basis, subject to agreement obtained under No. 9.21.
- **5.258** The use of the band 328.6-335.4 MHz by the aeronautical radionavigation service is limited to Instrument Landing Systems (glide path).
- **5.259** Additional allocation: in Egypt and the Syrian Arab Republic, the band 328.6-335.4 MHz is also allocated to the mobile service on a secondary basis, subject to agreement obtained under No. 9.21. In order to ensure that harmful interference is not caused to stations of the aeronautical radionavigation service, stations of the mobile service shall not be introduced in the band until it is no longer required for the aeronautical radionavigation service by any administration which may be identified in the application of the procedure invoked under No. 9.21. (WRC-12)
- **5.260** Recognizing that the use of the band 399.9-400.05 MHz by the fixed and mobile services may cause harmful interference to the radionavigation satellite service, administrations are urged not to authorize such use in application of No. 4.4.
- **5.261** Emissions shall be confined in a band of \pm 25 kHz about the standard frequency 400.1 MHz.
- **5.262** Additional allocation: in Saudi Arabia, Armenia, Azerbaijan, Bahrain, Belarus, Botswana, Colombia, Cuba, Egypt, the United Arab Emirates, Ecuador, the Russian Federation, Georgia, Hungary, Iran (Islamic Republic of), Iraq, Israel, Jordan, Kazakhstan, Kuwait, Liberia, Malaysia, Moldova, Oman, Uzbekistan, Pakistan, the Philippines, Qatar, the Syrian Arab Republic, Kyrgyzstan, Singapore, Somalia, Tajikistan, Chad, Turkmenistan and Ukraine, the band 400.05-401 MHz is also allocated to the fixed and mobile services on a primary basis. (WRC-12)
- **5.263** The band 400.15-401 MHz is also allocated to the space research service in the space-to-space direction for communications with manned space vehicles. In this application, the space research service will not be regarded as a safety service.
- **5.264** The use of the band 400.15-401 MHz by the mobile-satellite service is subject to coordination under No. 9.11A. The power flux-density limit indicated in Annex 1 of Appendix 5 shall apply until such time as a competent world radiocommunication conference revises it.
- **5.266** The use of the band 406-406.1 MHz by the mobile-satellite service is limited to low power satellite emergency position-indicating radiobeacons (see also Article 31). (WRC-07)
- **5.267** Any emission capable of causing harmful interference to the authorized uses of the band 406-406.1 MHz is prohibited.
- **5.268** Use of the band 410-420 MHz by the space research service is limited to communications within 5 km of an orbiting, manned space vehicle. The power flux-density at the surface of the Earth produced by emissions from extra-vehicular activities shall not exceed -153 dB(W/m²) for $0^{\circ} \le \delta \le 5^{\circ}$, -153 + 0.077 ($\delta 5$) dB(W/m²) for $5^{\circ} \le \delta \le 70^{\circ}$ and -148 dB(W/m²) for $70^{\circ} \le \delta \le 90^{\circ}$, where δ is the angle of arrival of the radio-frequency wave and the reference bandwidth is 4 kHz. No. 4.10 does not apply to extra-vehicular activities. In this frequency band the space research (space-to-space) service shall not claim protection from, nor constrain the use and development of, stations of the fixed and mobile services.

- **5.269** *Different category of service:* in Australia, the United States, India, Japan and the United Kingdom, the allocation of the bands 420-430 MHz and 440-450 MHz to the radiolocation service is on a primary basis (see No. 5.33).
- **5.270** *Additional allocation:* in Australia, the United States, Jamaica and the Philippines, the bands 420-430 MHz and 440-450 MHz are also allocated to the amateur service on a secondary basis.
- **5.271** *Additional allocation:* in Belarus, China, India, Kyrgyzstan and Turkmenistan, the band 420-460 MHz is also allocated to the aeronautical radionavigation service (radio altimeters) on a secondary basis. (WRC-07)
- **5.274** *Alternative allocation:* in Denmark, Norway, Sweden and Chad, the bands 430-432 MHz and 438-440 MHz are allocated to the fixed and mobile, except aeronautical mobile, services on a primary basis. (WRC-12)
- **5.275** *Additional allocation:* in Croatia, Estonia, Finland, Libya, The Former Yugoslav Republic of Macedonia, Montenegro, Serbia and Slovenia, the bands 430-432 MHz and 438-440 MHz are also allocated to the fixed and mobile, except aeronautical mobile, services on a primary basis. (WRC-07)
- **5.276** *Additional allocation:* in Afghanistan, Algeria, Saudi Arabia, Bahrain, Bangladesh, Brunei Darussalam, Burkina Faso, Djibouti, Egypt, the United Arab Emirates, Ecuador, Eritrea, Ethiopia, Greece, Guinea, India, Indonesia, Iran (Islamic Republic of), Iraq, Israel, Italy, Jordan, Kenya, Kuwait, Libya, Malaysia, Niger, Nigeria, Oman, Pakistan, the Philippines, Qatar, the Syrian Arab Republic, the Dem. People's Rep. of Korea, Singapore, Somalia, Sudan, Switzerland, Tanzania, Thailand, Togo, Turkey and Yemen, the band 430-440 MHz is also allocated to the fixed service on a primary basis and the bands 430-435 MHz and 438-440 MHz are also allocated to the mobile, except aeronautical mobile, service on a primary basis. (WRC-12)
- **5.277** *Additional allocation:* in Angola, Armenia, Azerbaijan, Belarus, Cameroon, Congo (Rep. of the), Djibouti, the Russian Federation, Georgia, Hungary, Israel, Kazakhstan, Mali, Mongolia, Uzbekistan, Poland, the Dem. Rep. of the Congo, Kyrgyzstan, Slovakia, Romania, Rwanda, Tajikistan, Chad, Turkmenistan and Ukraine, the band 430-440 MHz is also allocated to the fixed service on a primary basis. (WRC-12)
- **5.278** *Different category of service:* in Argentina, Colombia, Costa Rica, Cuba, Guyana, Honduras, Panama and Venezuela, the allocation of the band 430-440 MHz to the amateur service is on a primary basis (see No. 5.33).
- **5.279** *Additional allocation:* in Mexico, the bands 430-435 MHz and 438-440 MHz are also allocated on a primary basis to the land mobile service, subject to agreement obtained under No. 9.21.
- **5.279A** The use of this band by sensors in the Earth exploration-satellite service (active) shall be in accordance with Recommendation ITU-R RS.1260-1. Additionally, the Earth exploration-satellite service (active) in the band 432-438 MHz shall not cause harmful interference to the aeronautical radionavigation service in China. The provisions of this footnote in no way diminish the obligation of the Earth exploration-satellite service (active) to operate as a secondary service in accordance with Nos. 5.29 and 5.30.
- **5.280** In Germany, Austria, Bosnia and Herzegovina, Croatia, The Former Yugoslav Republic of Macedonia, Liechtenstein, Montenegro, Portugal, Serbia, Slovenia and Switzerland, the band 433.05-434.79 MHz (centre frequency 433.92 MHz) is designated for industrial, scientific and medical (ISM) applications. Radiocommunication services of these countries operating within this band must accept harmful interference which may be caused by these applications. ISM equipment operating in this band is subject to the provisions of No. 15.13. (WRC-07)
- **5.281** *Additional allocation:* in the French overseas departments and communities in Region 2 and India, the band 433.75-434.25 MHz is also allocated to the space operation service (Earth-to-space) on a primary basis. In France and in Brazil, the band is allocated to the same service on a secondary basis.
- **5.282** In the bands 435-438 MHz, 1260-1270 MHz, 2400-2450 MHz, 3400-3410 MHz (in Regions 2 and 3 only) and 5650-5670 MHz, the amateur-satellite service may operate subject to not causing harmful interference to other services operating in accordance with the Table (see No. 5.43). Administrations authorizing such use shall ensure that any harmful interference caused by emissions from a station in the amateur-satellite service is immediately eliminated in accordance with the provisions of No. 25.11. The use of the bands 1260-1270 MHz and 5650-5670 MHz by the amateur-satellite service is limited to the Earth-to-space direction.
- **5.283** *Additional allocation:* in Austria, the band 438-440 MHz is also allocated to the fixed and mobile, except aeronautical mobile, services on a primary basis.

- **5.284** Additional allocation: in Canada, the band 440-450 MHz is also allocated to the amateur service on a secondary basis.
- **5.285** *Different category of service:* in Canada, the allocation of the band 440-450 MHz to the radiolocation service is on a primary basis (see No. 5.33).
- **5.286** The band 449.75-450.25 MHz may be used for the space operation service (Earth-to-space) and the space research service (Earth-to-space), subject to agreement obtained under No. 9.21.
- **5.286A** The use of the bands 454-456 MHz and 459-460 MHz by the mobile-satellite service is subject to coordination under No. 9.11A.
- **5.286AA** The band 450-470 MHz is identified for use by administrations wishing to implement International Mobile Telecommunications (IMT). See Resolution 224 (Rev.WRC-15). This identification does not preclude the use of this band by any application of the services to which it is allocated and does not establish priority in the Radio Regulations. (WRC-15)
- **5.286B** The use of the band 454-455 MHz in the countries listed in No. 5.286D, 455-456 MHz and 459-460 MHz in Region 2, and 454-456 MHz and 459-460 MHz in the countries listed in No. 5.286E, by stations in the mobile-satellite service, shall not cause harmful interference to, or claim protection from, stations of the fixed or mobile services operating in accordance with the Table of Frequency Allocations.
- **5.286C** The use of the band 454-455 MHz in the countries listed in No. 5.286D, 455-456 MHz and 459-460 MHz in Region 2, and 454-456 MHz and 459-460 MHz in the countries listed in No. 5.286E, by stations in the mobile-satellite service, shall not constrain the development and use of the fixed and mobile services operating in accordance with the Table of Frequency Allocations.
- **5.286D** *Additional allocation:* in Canada, the United States and Panama, the band 454-455 MHz is also allocated to the mobile-satellite service (Earth-to-space) on a primary basis. (WRC-07)
- **5.286E** Additional allocation: in Cape Verde, Nepal and Nigeria, the bands 454-456 MHz and 459-460 MHz are also allocated to the mobile-satellite (Earth-to-space) service on a primary basis. (WRC-07)
- **5.287** In the maritime mobile service, the frequencies 457.525 MHz, 457.550 MHz, 457.575 MHz, 467.525 MHz, 467.550 MHz and 467.575 MHz may be used by on-board communication stations. Where needed, equipment designed for 12.5 kHz channel spacing using also the additional frequencies 457.5375 MHz, 457.5625 MHz, 467.5375 MHz and 467.5625 MHz may be introduced for on-board communications. The use of these frequencies in territorial waters may be subject to the national regulations of the administration concerned. The characteristics of the equipment used shall conform to those specified in Recommendation ITU-R M.1174-2. (WRC-07)
- **5.288** In the territorial waters of the United States and the Philippines, the preferred frequencies for use by on-board communication stations shall be 457.525 MHz, 457.550 MHz, 457.575 MHz and 457.600 MHz paired, respectively, with 467.750 MHz, 467.775 MHz, 467.800 MHz and 467.825 MHz. The characteristics of the equipment used shall conform to those specified in Recommendation ITU-R M.1174-2. (WRC-03)
- **5.289** Earth exploration-satellite service applications, other than the meteorological-satellite service, may also be used in the bands 460-470 MHz and 1690-1710 MHz for space-to-Earth transmissions subject to not causing harmful interference to stations operating in accordance with the Table.
- **5.290** *Different category of service:* in Afghanistan, Azerbaijan, Belarus, China, the Russian Federation, Japan, Kyrgyzstan, Tajikistan and Turkmenistan, the allocation of the band 460-470 MHz to the meteorological-satellite service (space-to-Earth) is on a primary basis (see No. 5.33), subject to agreement obtained under No. 9.21. (WRC-12)
- **5.291** *Additional allocation:* in China, the band 470-485 MHz is also allocated to the space research (space-to-Earth) and the space operation (space-to-Earth) services on a primary basis subject to agreement obtained under No. 9.21 and subject to not causing harmful interference to existing and planned broadcasting stations.
- **5.291A** *Additional allocation:* in Germany, Austria, Denmark, Estonia, Finland, Liechtenstein, Norway, Netherlands, the Czech Rep. and Switzerland, the band 470-494 MHz is also allocated to the radiolocation service on a secondary basis. This use is limited to the operation of wind profiler radars in accordance with Resolution 217 (WRC-97).

- **5.292** *Different category of service:* in Mexico, the allocation of the band 470-512 MHz to the fixed and mobile services, and in Argentina, Uruguay and Venezuela to the mobile service, is on a primary basis (see No. 5.33), subject to agreement obtained under No. 9.21. (WRC-07)
- **5.293** *Different category of service:* in Canada, Chile, Cuba, the United States, Guyana, Honduras, Jamaica, Mexico, Panama and Peru, the allocation of the bands 470-512 MHz and 614-806 MHz to the fixed service is on a primary basis (see No. 5.33), subject to agreement obtained under No. 9.21. In Canada, Chile, Cuba, the United States, Guyana, Honduras, Jamaica, Mexico, Panama and Peru, the allocation of the bands 470-512 MHz and 614-698 MHz to the mobile service is on a primary basis (see No. 5.33), subject to agreement obtained under No. 9.21. In Argentina and Ecuador, the allocation of the band 470-512 MHz to the fixed and mobile services is on a primary basis (see No. 5.33), subject to agreement obtained under No. 9.21. (WRC-12)
- **5.294** *Additional allocation:* in Saudi Arabia, Cameroon, Côte d'Ivoire, Egypt, Ethiopia, Israel, Kenya, Libya, the Syrian Arab Republic, South Sudan, Chad and Yemen, the band 470-582 MHz is also allocated to the fixed service on a secondary basis. (WRC-12)
- **5.296** Additional allocation: in Albania, Germany, Saudi Arabia, Austria, Bahrain, Belgium, Benin, Bosnia and Herzegovina, Burkina Faso, Cameroon, Congo (Rep. of the), Côte d'Ivoire, Croatia, Denmark, Djibouti, Egypt, United Arab Emirates, Spain, Estonia, Finland, France, Gabon, Ghana, Iraq, Ireland, Iceland, Israel, Italy, Jordan, Kuwait, Latvia, The Former Yugoslav Republic of Macedonia, Libya, Liechtenstein, Lithuania, Luxembourg, Mali, Malta, Morocco, Moldova, Monaco, Niger, Norway, Oman, the Netherlands, Poland, Portugal, Qatar, the Syrian Arab Republic, Slovakia, the Czech Republic, the United Kingdom, Sudan, Sweden, Switzerland, Swaziland, Chad, Togo, Tunisia and Turkey, the band 470-790 MHz, and in Angola, Botswana, Lesotho, Malawi, Mauritius, Mozambique, Namibia, Nigeria, South Africa, Tanzania, Zambia and Zimbabwe, the band 470-698 MHz are also allocated on a secondary basis to the land mobile service, intended for applications ancillary to broadcasting. Stations of the land mobile service in the countries listed in this footnote shall not cause harmful interference to existing or planned stations operating in accordance with the Table in countries other than those listed in this footnote. (WRC-12)
- **5.297** *Additional allocation:* in Canada, Costa Rica, Cuba, El Salvador, the United States, Guatemala, Guyana, Honduras, Jamaica and Mexico, the band 512-608 MHz is also allocated to the fixed and mobile services on a primary basis, subject to agreement obtained under No. 9.21. (WRC-07)
- **5.298** *Additional allocation:* in India, the band 549.75-550.25 MHz is also allocated to the space operation service (space-to-Earth) on a secondary basis.
- **5.300** Additional allocation: in Saudi Arabia, Cameroon, Egypt, United Arab Emirates, Israel, Jordan, Libya, Oman, Qatar, the Syrian Arab Republic, Sudan and South Sudan, the band 582-790 MHz is also allocated to the fixed and mobile, except aeronautical mobile, services on a secondary basis. (WRC-12)
- **5.304** Additional allocation: in the African Broadcasting Area (see Nos. 5.10 to 5.13), the band 606-614 MHz is also allocated to the radio astronomy service on a primary basis.
- **5.305** *Additional allocation:* in China, the band 606-614 MHz is also allocated to the radio astronomy service on a primary basis.
- **5.306** *Additional allocation:* in Region 1, except in the African Broadcasting Area (see Nos. 5.10 to 5.13), and in Region 3, the band 608-614 MHz is also allocated to the radio astronomy service on a secondary basis.
- **5.307** *Additional allocation:* in India, the band 608-614 MHz is also allocated to the radio astronomy service on a primary basis.
- **5.309** *Different category of service:* in Costa Rica, El Salvador and Honduras, the allocation of the band 614-806 MHz to the fixed service is on a primary basis (see No. 5.33), subject to agreement obtained under No. 9.21.
- **5.311A** For the frequency band 620-790 MHz, see also Resolution 549 (WRC-07). (WRC-07)
- **5.312** *Additional allocation:* in Armenia, Azerbaijan, Belarus, the Russian Federation, Georgia, Kazakhstan, Uzbekistan, Kyrgyzstan, Tajikistan, Turkmenistan and Ukraine, the band 645-862 MHz, in Bulgaria the bands 646-686 MHz, 726-758 MHz, 766-814 MHz and 822-862 MHz, in Romania the band 830-862 MHz, and in Poland, the band 830-860 MHz until 31 December 2012 and the band 860-862 MHz until 31 December 2017, are also allocated to the aeronautical radionavigation service on a primary basis. (WRC-12)

- **5.312A** In Region 1, the use of the band 694-790 MHz by the mobile, except aeronautical mobile, service is subject to the provisions of Resolution 232 (WRC-12). See also Resolution 224 (Rev.WRC-12). (WRC-12)
- **5.313A** The band, or portions of the band 698-790 MHz, in Bangladesh, China, Korea (Rep. of), India, Japan, New Zealand, Pakistan, Papua New Guinea, Philippines and Singapore are identified for use by these administrations wishing to implement International Mobile Telecommunications (IMT). This identification does not preclude the use of these bands by any application of the services to which they are allocated and does not establish priority in the Radio Regulations. In China, the use of IMT in this band will not start until 2015. (WRC-12)
- **5.313B** *Different category of service:* in Brazil, the allocation of the band 698-806 MHz to the mobile service is on a secondary basis (see No. 5.32). (WRC-07)
- **5.314** *Additional allocation:* in Austria, Italy, Moldova, Uzbekistan, Kyrgyzstan and the United Kingdom, the band 790-862 MHz is also allocated to the land mobile service on a secondary basis. (WRC-12)
- **5.315** *Alternative allocation:* in Greece, the band 790-838 MHz is allocated to the broadcasting service on a primary basis. (WRC-12)
- **5.316** *Additional allocation:* in Germany, Saudi Arabia, Bosnia and Herzegovina, Burkina Faso, Cameroon, Côte d'Ivoire, Croatia, Denmark, Egypt, Finland, Greece, Israel, Jordan, Kenya, Libya, The Former Yugoslav Republic of Macedonia, Liechtenstein, Mali, Monaco, Montenegro, Norway, the Netherlands, Portugal, the United Kingdom, the Syrian Arab Republic, Serbia, Sweden and Switzerland, the band 790-830 MHz, and in these same countries and in Spain, France, Gabon and Malta, the band 830-862 MHz, are also allocated to the mobile, except aeronautical mobile, service on a primary basis. However, stations of the mobile service in the countries mentioned in connection with each band referred to in this footnote shall not cause harmful interference to, or claim protection from, stations of services operating in accordance with the Table in countries other than those mentioned in connection with the band. This allocation is effective until 16 June 2015. (WRC-07)
- **5.316A** *Additional allocation:* in Spain, France, Gabon and Malta, the band 790-830 MHz, in Albania, Angola, Bahrain, Benin, Botswana, Burundi, Congo (Rep. of the), Egypt, United Arab Emirates, Estonia, Gambia, Ghana, Guinea, Guinea-Bissau, Hungary, Iraq, Kuwait, Lesotho, Latvia, Lebanon, Lithuania, Luxembourg, Malawi, Morocco, Mauritania, Mozambique, Namibia, Niger, Nigeria, Oman, Uganda, Poland, Qatar, Slovakia, Czech Rep., Romania, Rwanda, Senegal, Sudan, South Sudan, South Africa, Swaziland, Tanzania, Chad, Togo, Yemen, Zambia, Zimbabwe and French overseas departments and communities of Region 1, the band 790-862 MHz and in Georgia, the band 806-862 MHz are also allocated to the mobile, except aeronautical mobile, service on a primary basis subject to the agreement by the administrations concerned obtained under No. 9.21 and under the GE06 Agreement, as appropriate, including those administrations mentioned in No. 5.312 where appropriate. See Resolutions 224 (Rev.WRC-12) and 749 (Rev.WRC-12). This allocation is effective until 16 June 2015. (WRC-12)
- **5.316B** In Region 1, the allocation to the mobile, except aeronautical mobile, service on a primary basis in the frequency band 790-862 MHz shall come into effect from 17 June 2015 and shall be subject to agreement obtained under No. 9.21 with respect to the aeronautical radionavigation service in countries mentioned in No. 5.312. For countries party to the GE06 Agreement, the use of stations of the mobile service is also subject to the successful application of the procedures of that Agreement. Resolutions 224 (Rev.WRC-12) and 749 (Rev.WRC-12) shall apply, as appropriate. (WRC-12)
- **5.317** *Additional allocation:* in Region 2 (except Brazil and the United States), the band 806-890 MHz is also allocated to the mobile-satellite service on a primary basis, subject to agreement obtained under No. 9.21. The use of this service is intended for operation within national boundaries.
- **5.317A** Those parts of the band 698-960 MHz in Region 2 and the band 790-960 MHz in Regions 1 and 3 which are allocated to the mobile service on a primary basis are identified for use by administrations wishing to implement International Mobile Telecommunications (IMT) see Resolutions 224 (Rev.WRC-12) and 749 (Rev.WRC-12), as appropriate. This identification does not preclude the use of these bands by any application of the services to which they are allocated and does not establish priority in the Radio Regulations. (WRC-12)
- **5.318** *Additional allocation:* in Canada, the United States and Mexico, the bands 849-851 MHz and 894-896 MHz are also allocated to the aeronautical mobile service on a primary basis, for public correspondence with aircraft. The use of the band 849-851 MHz is limited to transmissions from aeronautical stations and the use of the band 894-896 MHz is limited to transmissions from aircraft stations.

- **5.319** Additional allocation: in Belarus, the Russian Federation and Ukraine, the bands 806-840 MHz (Earth-to-space) and 856-890 MHz (space-to-Earth) are also allocated to the mobile-satellite, except aeronautical mobile-satellite (R), service. The use of these bands by this service shall not cause harmful interference to, or claim protection from, services in other countries operating in accordance with the Table of Frequency Allocations and is subject to special agreements between the administrations concerned.
- **5.320** Additional allocation: in Region 3, the bands 806-890 MHz and 942-960 MHz are also allocated to the mobile-satellite, except aeronautical mobile-satellite (R), service on a primary basis, subject to agreement obtained under No. 9.21. The use of this service is limited to operation within national boundaries. In seeking such agreement, appropriate protection shall be afforded to services operating in accordance with the Table, to ensure that no harmful interference is caused to such services.
- **5.322** In Region 1, in the band 862-960 MHz, stations of the broadcasting service shall be operated only in the African Broadcasting Area (see Nos. 5.10 to 5.13) excluding Algeria, Burundi, Egypt, Spain, Lesotho, Libya, Morocco, Malawi, Namibia, Nigeria, South Africa, Tanzania, Zimbabwe and Zambia, subject to agreement obtained under No. 9.21. (WRC-12)
- **5.323** *Additional allocation:* in Armenia, Azerbaijan, Belarus, the Russian Federation, Kazakhstan, Uzbekistan, Kyrgyzstan, Tajikistan, Turkmenistan and Ukraine, the band 862-960 MHz, in Bulgaria the bands 862-890.2 MHz and 900-935.2 MHz, in Poland the band 862-876 MHz until 31 December 2017, and in Romania the bands 862-880 MHz and 915-925 MHz, are also allocated to the aeronautical radionavigation service on a primary basis. Such use is subject to agreement obtained under No. 9.21 with administrations concerned and limited to ground-based radiobeacons in operation on 27 October 1997 until the end of their lifetime. (WRC-12)
- **5.325** Different category of service: in the United States, the allocation of the band 890-942 MHz to the radiolocation service is on a primary basis (see No. 5.33), subject to agreement obtained under No. 9.21.
- **5.325A** *Different category of service:* in Cuba, the allocation of the band 902-915 MHz to the land mobile service is on a primary basis.
- **5.326** *Different category of service*: in Chile, the band 903-905 MHz is allocated to the mobile, except aeronautical mobile, service on a primary basis, subject to agreement obtained under No. 9.21.
- **5.327** *Different category of service:* in Australia, the allocation of the band 915-928 MHz to the radiolocation service is on a primary basis (see No. 5.33).
- **5.327A** The use of the frequency band 960-1164 MHz by the aeronautical mobile (R) service is limited to systems that operate in accordance with recognized international aeronautical standards. Such use shall be in accordance with Resolution 417 (Rev.WRC-12). (WRC-12)
- **5.328** The use of the band 960-1215 MHz by the aeronautical radionavigation service is reserved on a worldwide basis for the operation and development of airborne electronic aids to air navigation and any directly associated ground-based facilities.
- **5.328A** Stations in the radionavigation-satellite service in the band 1164-1215 MHz shall operate in accordance with the provisions of Resolution 609 (Rev.WRC-07) and shall not claim protection from stations in the aeronautical radionavigation service in the band 960-1215 MHz. No. 5.43A does not apply. The provisions of No. 21.18 shall apply. (WRC-07)
- **5.328B** The use of the bands 1164-1300 MHz, 1559-1610 MHz and 5010-5030 MHz by systems and networks in the radionavigation-satellite service for which complete coordination or notification information, as appropriate, is received by the Radiocommunication Bureau after 1 January 2005 is subject to the application of the provisions of Nos. 9.12, 9.12A and 9.13. Resolution 610 (WRC-03) shall also apply; however, in the case of radionavigation-satellite service (space-to-space) networks and systems, Resolution 610 (WRC-03) shall only apply to transmitting space stations. In accordance with No. 5.329A, for systems and networks in the radionavigation-satellite service (space-to-space) in the bands 1215-1300 MHz and 1559-1610 MHz, the provisions of Nos. 9.7, 9.12, 9.12A and 9.13 shall only apply with respect to other systems and networks in the radionavigation-satellite service (space-to-space). (WRC-07)
- **5.329** Use of the radionavigation-satellite service in the band 1215-1300 MHz shall be subject to the condition that no harmful interference is caused to, and no protection is claimed from, the radionavigation service authorized under

- No. 5.331. Furthermore, the use of the radionavigation-satellite service in the band 1215-1300 MHz shall be subject to the condition that no harmful interference is caused to the radiolocation service. No. 5.43 shall not apply in respect of the radiolocation service. Resolution 608 (WRC-03) shall apply.
- **5.329A** Use of systems in the radionavigation-satellite service (space-to-space) operating in the bands 1215-1300 MHz and 1559-1610 MHz is not intended to provide safety service applications, and shall not impose any additional constraints on radionavigation-satellite service (space-to-Earth) systems or on other services operating in accordance with the Table of Frequency Allocations. (WRC-07)
- **5.330** *Additional allocation:* in Angola, Saudi Arabia, Bahrain, Bangladesh, Cameroon, China, Djibouti, Egypt, the United Arab Emirates, Eritrea, Ethiopia, Guyana, India, Indonesia, Iran (Islamic Republic of), Iraq, Israel, Japan, Jordan, Kuwait, Nepal, Oman, Pakistan, the Philippines, Qatar, the Syrian Arab Republic, Somalia, Sudan, South Sudan, Chad, Togo and Yemen, the band 1215-1300 MHz is also allocated to the fixed and mobile services on a primary basis. (WRC-12)
- **5.331** Additional allocation: in Algeria, Germany, Saudi Arabia, Australia, Australia, Bahrain, Belarus, Belgium, Benin, Bosnia and Herzegovina, Brazil, Burkina Faso, Burundi, Cameroon, China, Korea (Rep. of), Croatia, Denmark, Egypt, the United Arab Emirates, Estonia, the Russian Federation, Finland, France, Ghana, Greece, Guinea, Equatorial Guinea, Hungary, India, Indonesia, Iran (Islamic Republic of), Iraq, Ireland, Israel, Jordan, Kenya, Kuwait, The Former Yugoslav Republic of Macedonia, Lesotho, Latvia, Lebanon, Liechtenstein, Lithuania, Luxembourg, Madagascar, Mali, Mauritania, Montenegro, Nigeria, Norway, Oman, Pakistan, the Netherlands, Poland, Portugal, Qatar, the Syrian Arab Republic, Dem. People's Rep. of Korea, Slovakia, the United Kingdom, Serbia, Slovenia, Somalia, Sudan, South Sudan, Sri Lanka, South Africa, Sweden, Switzerland, Thailand, Togo, Turkey, Venezuela and Viet Nam, the band 1215-1300 MHz is also allocated to the radionavigation service on a primary basis. In Canada and the United States, the band 1240-1300 MHz is also allocated to the radionavigation service, and use of the radionavigation service shall be limited to the aeronautical radionavigation service. (WRC-12)
- **5.332** In the band 1215-1260 MHz, active spaceborne sensors in the Earth exploration-satellite and space research services shall not cause harmful interference to, claim protection from, or otherwise impose constraints on operation or development of the radiolocation service, the radionavigation-satellite service and other services allocated on a primary basis.
- **5.334** *Additional allocation:* in Canada and the United States, the band 1350-1370 MHz is also allocated to the aeronautical radionavigation service on a primary basis.
- **5.335** In Canada and the United States in the band 1240-1300 MHz, active spaceborne sensors in the Earth exploration-satellite and space research services shall not cause interference to, claim protection from, or otherwise impose constraints on operation or development of the aeronautical radionavigation service.
- **5.335A** In the band 1260-1300 MHz, active spaceborne sensors in the Earth exploration-satellite and space research services shall not cause harmful interference to, claim protection from, or otherwise impose constraints on operation or development of the radiolocation service and other services allocated by footnotes on a primary basis.
- **5.337** The use of the bands 1300-1350 MHz, 2700-2900 MHz and 9000-9200 MHz by the aeronautical radionavigation service is restricted to ground-based radars and to associated airborne transponders which transmit only on frequencies in these bands and only when actuated by radars operating in the same band.
- **5.337A** The use of the band 1300-1350 MHz by earth stations in the radionavigation-satellite service and by stations in the radiolocation service shall not cause harmful interference to, nor constrain the operation and development of, the aeronautical-radionavigation service.
- **5.338** In Kyrgyzstan, Slovakia and Turkmenistan, existing installations of the radionavigation service may continue to operate in the band 1350-1400 MHz. (WRC-12)
- **5.338A** In the bands 1350-1400 MHz, 1427-1452 MHz, 22.55-23.55 GHz, 30-31.3 GHz, 49.7-50.2 GHz, 50.4-50.9 GHz, 51.4-52.6 GHz, 81-86 GHz and 92-94 GHz, Resolution 750 (Rev.WRC-12) applies. (WRC-12)
- **5.339** The bands 1370-1400 MHz, 2640-2655 MHz, 4950-4990 MHz and 15.20-15.35 GHz are also allocated to the space research (passive) and Earth exploration-satellite (passive) services on a secondary basis.
- **5.340** All emissions are prohibited in the following bands:

```
1400-1427 MHz,
2690-2700 MHz, except those provided for by
 No. 5.422.
10.68-10.7 GHz, except those provided for by
 No. 5.483.
15.35-15.4 GHz, except those provided for by
 No. 5.511,
23.6-24 GHz.
31.3-31.5 GHz,
31.5-31.8 GHz, in Region 2,
48.94-49.04 GHz, from airborne stations
50.2-50.4 GHz<sup>2</sup>.
52.6-54.25 GHz.
86-92 GHz,
100-102 GHz,
109.5-111.8 GHz,
114.25-116 GHz,
148.5-151.5 GHz.
164-167 GHz,
182-185 GHz,
190-191.8 GHz,
200-209 GHz.
226-231.5 GHz,
250-252 GHz.
```

- **5.341** In the bands 1400-1727 MHz, 101-120 GHz and 197-220 GHz, passive research is being conducted by some countries in a programme for the search for intentional emissions of extraterrestrial origin.
- **5.342** *Additional allocation:* in Armenia, Azerbaijan, Belarus, the Russian Federation, Uzbekistan, Kyrgyzstan and Ukraine, the band 1429-1535 MHz, and in Bulgaria the band 1525-1535 MHz, are also allocated to the aeronautical mobile service on a primary basis exclusively for the purposes of aeronautical telemetry within the national territory. As of 1 April 2007, the use of the band 1452-1492 MHz is subject to agreement between the administrations concerned. (WRC-12)
- **5.343** In Region 2, the use of the band 1435-1535 MHz by the aeronautical mobile service for telemetry has priority over other uses by the mobile service.
- **5.344** *Alternative allocation:* in the United States, the band 1452-1525 MHz is allocated to the fixed and mobile services on a primary basis (see also No. 5.343).
- **5.345** Use of the band 1452-1492 MHz by the broadcasting-satellite service, and by the broadcasting service, is limited to digital audio broadcasting and is subject to the provisions of Resolution 528 (Rev.WRC-03). (FCC)
- **5.348** The use of the band 1518-1525 MHz by the mobile-satellite service is subject to coordination under No. 9.11A. In the band 1518-1525 MHz stations in the mobile-satellite service shall not claim protection from the stations in the fixed service. No. 5.43A does not apply.
- **5.348A** In the band 1518-1525 MHz, the coordination threshold in terms of the power flux-density levels at the surface of the Earth in application of No. 9.11A for space stations in the mobile-satellite (space-to-Earth) service, with respect to the land mobile service use for specialized mobile radios or used in conjunction with public switched telecommunication networks (PSTN) operating within the territory of Japan, shall be $-150 \, \mathrm{dB(W/m^2)}$ in any 4 kHz band for all angles of arrival, instead of those given in Table 5-2 of Appendix 5. In the band 1518-1525 MHz stations

² **5.340.1** The allocation to the Earth exploration-satellite service (passive) and the space research service (passive) in the band 50.2-50.4 GHz should not impose undue constraints on the use of the adjacent bands by the primary allocated services in those bands.

- in the mobile-satellite service shall not claim protection from stations in the mobile service in the territory of Japan. No. 5.43A does not apply.
- **5.348B** In the band 1518-1525 MHz, stations in the mobile-satellite service shall not claim protection from aeronautical mobile telemetry stations in the mobile service in the territory of the United States (see Nos. 5.343 and 5.344) and in the countries listed in No. 5.342. No. 5.43A does not apply.
- **5.349** *Different category of service:* in Saudi Arabia, Azerbaijan, Bahrain, Cameroon, Egypt, France, Iran (Islamic Republic of), Iraq, Israel, Kazakhstan, Kuwait, The Former Yugoslav Republic of Macedonia, Lebanon, Morocco, Qatar, Syrian Arab Republic, Kyrgyzstan, Turkmenistan and Yemen, the allocation of the band 1525-1530 MHz to the mobile, except aeronautical mobile, service is on a primary basis (see No. 5.33). (WRC-07)
- **5.350** *Additional allocation:* in Azerbaijan, Kyrgyzstan and Turkmenistan, the band 1525-1530 MHz is also allocated to the aeronautical mobile service on a primary basis.
- **5.351** The bands 1525-1544 MHz, 1545-1559 MHz, 1626.5-1645.5 MHz and 1646.5-1660.5 MHz shall not be used for feeder links of any service. In exceptional circumstances, however, an earth station at a specified fixed point in any of the mobile-satellite services may be authorized by an administration to communicate via space stations using these bands.
- **5.351A** For the use of the bands 1518-1544 MHz, 1545-1559 MHz, 1610-1645.5 MHz, 1646.5-1660.5 MHz, 1668-1675 MHz, 1980-2010 MHz, 2170-2200 MHz, 2483.5-2520 MHz and 2670-2690 MHz by the mobile-satellite service, see Resolutions 212 (Rev.WRC-07) and 225 (Rev.WRC-12). (FCC)
- **5.352A** In the band 1525-1530 MHz, stations in the mobile-satellite service, except stations in the maritime mobile-satellite service, shall not cause harmful interference to, or claim protection from, stations of the fixed service in Algeria, Saudi Arabia, Egypt, France and French overseas communities of Region 3, Guinea, India, Israel, Italy, Jordan, Kuwait, Mali, Morocco, Mauritania, Nigeria, Oman, Pakistan, the Philippines, Qatar, Syrian Arab Republic, Tanzania, Viet Nam and Yemen notified prior to 1 April 1998. (WRC-12)
- **5.353A** In applying the procedures of Section II of Article 9 to the mobile-satellite service in the bands 1530-1544 MHz and 1626.5-1645.5 MHz, priority shall be given to accommodating the spectrum requirements for distress, urgency and safety communications of the Global Maritime Distress and Safety System (GMDSS). Maritime mobile-satellite distress, urgency and safety communications shall have priority access and immediate availability over all other mobile satellite communications operating within a network. Mobile-satellite systems shall not cause unacceptable interference to, or claim protection from, distress, urgency and safety communications of the GMDSS. Account shall be taken of the priority of safety-related communications in the other mobile-satellite services. (The provisions of Resolution 222 (Rev.WRC-12) shall apply.) (FCC)
- **5.354** The use of the bands 1525-1559 MHz and 1626.5-1660.5 MHz by the mobile-satellite services is subject to coordination under No. 9.11A.
- **5.355** *Additional allocation:* in Bahrain, Bangladesh, Congo (Rep. of the), Djibouti, Egypt, Eritrea, Iraq, Israel, Kuwait, Qatar, Syrian Arab Republic, Somalia, Sudan, South Sudan, Chad, Togo and Yemen, the bands 1540-1559 MHz, 1610-1645.5 MHz and 1646.5-1660 MHz are also allocated to the fixed service on a secondary basis. (WRC-12)
- **5.356** The use of the band 1544-1545 MHz by the mobile-satellite service (space-to-Earth) is limited to distress and safety communications (see Article 31).
- **5.357** Transmissions in the band 1545-1555 MHz from terrestrial aeronautical stations directly to aircraft stations, or between aircraft stations, in the aeronautical mobile (R) service are also authorized when such transmissions are used to extend or supplement the satellite-to-aircraft links.
- **5.357A** In applying the procedures of Section II of Article 9 to the mobile-satellite service in the frequency bands 1545-1555 MHz and 1646.5-1656.5 MHz, priority shall be given to accommodating the spectrum requirements of the aeronautical mobile-satellite (R) service providing transmission of messages with priority 1 to 6 in Article 44. Aeronautical mobile-satellite (R) service communications with priority 1 to 6 in Article 44 shall have priority access and immediate availability, by pre-emption if necessary, over all other mobile-satellite communications operating within a network. Mobile-satellite systems shall not cause unacceptable interference to, or claim protection from, aeronautical mobile-satellite (R) service communications with priority 1 to 6 in Article 44. Account shall be taken

- of the priority of safety-related communications in the other mobile-satellite services. (The provisions of Resolution 222 (Rev.WRC-12) shall apply.) (WRC-12)
- **5.359** Additional allocation: in Germany, Saudi Arabia, Armenia, Austria, Azerbaijan, Belarus, Benin, Cameroon, the Russian Federation, France, Georgia, Greece, Guinea, Guinea-Bissau, Jordan, Kazakhstan, Kuwait, Lithuania, Mauritania, Uganda, Uzbekistan, Pakistan, Poland, the Syrian Arab Republic, Kyrgyzstan, the Dem. People's Rep. of Korea, Romania, Tajikistan, Tanzania, Tunisia, Turkmenistan and Ukraine, the bands 1550-1559 MHz, 1610-1645.5 MHz and 1646.5-1660 MHz are also allocated to the fixed service on a primary basis. Administrations are urged to make all practicable efforts to avoid the implementation of new fixed-service stations in these bands. (WRC-12)
- **5.362A** In the United States, in the bands 1555-1559 MHz and 1656.5-1660.5 MHz, the aeronautical mobile-satellite (R) service shall have priority access and immediate availability, by pre-emption if necessary, over all other mobile-satellite communications operating within a network. Mobile-satellite systems shall not cause unacceptable interference to, or claim protection from, aeronautical mobile-satellite (R) service communications with priority 1 to 6 in Article 44. Account shall be taken of the priority of safety-related communications in the other mobile-satellite services.
- **5.362B** Additional allocation: The band 1559-1610 MHz is also allocated to the fixed service on a secondary basis in Algeria, Saudi Arabia, Armenia, Azerbaijan, Belarus, Benin, Cameroon, Russian Federation, Gabon, Georgia, Guinea, Guinea-Bissau, Jordan, Kazakhstan, Libya, Lithuania, Mali, Mauritania, Nigeria, Uzbekistan, Pakistan, Poland, the Syrian Arab Republic, Kyrgyzstan, Dem. People's Rep. of Korea, Romania, Senegal, Tajikistan, Tanzania, Turisia, Turkmenistan and Ukraine until 1 January 2015, at which time this allocation shall no longer be valid. Administrations are urged to take all practicable steps to protect the radionavigation-satellite service and the aeronautical radionavigation service and not authorize new frequency assignments to fixed-service systems in this band. (WRC-12)
- **5.362C** Additional allocation: in Congo (Rep. of the), Eritrea, Iraq, Israel, Jordan, Qatar, the Syrian Arab Republic, Somalia, Sudan, South Sudan, Chad, Togo and Yemen, the band 1559-1610 MHz is also allocated to the fixed service on a secondary basis until 1 January 2015, at which time this allocation shall no longer be valid. Administrations are urged to take all practicable steps to protect the radionavigation-satellite service and not authorize new frequency assignments to fixed-service systems in this band. (WRC-12)
- **5.364** The use of the band 1610-1626.5 MHz by the mobile-satellite service (Earth-to-space) and by the radiodetermination-satellite service (Earth-to-space) is subject to coordination under No. 9.11A. A mobile earth station operating in either of the services in this band shall not produce a peak e.i.r.p. density in excess of -15 dB(W/4 kHz) in the part of the band used by systems operating in accordance with the provisions of No. 5.366 (to which No. 4.10 applies), unless otherwise agreed by the affected administrations. In the part of the band where such systems are not operating, the mean e.i.r.p. density of a mobile earth station shall not exceed –3 dB(W/4 kHz). Stations of the mobile-satellite service shall not claim protection from stations in the aeronautical radionavigation service, stations operating in accordance with the provisions of No. 5.366 and stations in the fixed service operating in accordance with the provisions of No. 5.359. Administrations responsible for the coordination of mobile-satellite networks shall make all practicable efforts to ensure protection of stations operating in accordance with the provisions of No. 5.366.
- **5.365** The use of the band 1613.8-1626.5 MHz by the mobile-satellite service (space-to-Earth) is subject to coordination under No. 9.11A.
- **5.366** The band 1610-1626.5 MHz is reserved on a worldwide basis for the use and development of airborne electronic aids to air navigation and any directly associated ground-based or satellite-borne facilities. Such satellite use is subject to agreement obtained under No. 9.21.
- **5.367** Additional allocation: The frequency band 1610-1626.5 MHz is also allocated to the aeronautical mobile-satellite (R) service on a primary basis, subject to agreement obtained under No. 9.21. (WRC-12)
- **5.368** With respect to the radiodetermination-satellite and mobile-satellite services the provisions of No. 4.10 do not apply in the band 1610-1626.5 MHz, with the exception of the aeronautical radionavigation-satellite service.
- **5.369** *Different category of service:* in Angola, Australia, China, Eritrea, Ethiopia, India, Iran (Islamic Republic of), Israel, Lebanon, Liberia, Madagascar, Mali, Pakistan, Papua New Guinea, Syrian Arab Republic, the Dem. Rep.

- of the Congo, Sudan, South Sudan, Togo and Zambia, the allocation of the band 1610-1626.5 MHz to the radiodetermination-satellite service (Earth-to-space) is on a primary basis (see No. 5.33), subject to agreement obtained under No. 9.21 from countries not listed in this provision. (WRC-12)
- **5.370** *Different category of service:* in Venezuela, the allocation to the radiodetermination-satellite service in the band 1610-1626.5 MHz (Earth-to-space) is on a secondary basis.
- **5.371** *Additional allocation:* in Region 1, the band 1610-1626.5 MHz (Earth-to-space) is also allocated to the radiodetermination-satellite service on a secondary basis, subject to agreement obtained under No. 9.21. (WRC-12)
- **5.372** Harmful interference shall not be caused to stations of the radio astronomy service using the band 1610.6-1613.8 MHz by stations of the radiodetermination-satellite and mobile-satellite services (No. 29.13 applies).
- **5.374** Mobile earth stations in the mobile-satellite service operating in the bands 1631.5-1634.5 MHz and 1656.5-1660 MHz shall not cause harmful interference to stations in the fixed service operating in the countries listed in No. 5.359.
- **5.375** The use of the band 1645.5-1646.5 MHz by the mobile-satellite service (Earth-to-space) and for inter-satellite links is limited to distress and safety communications (see Article 31).
- **5.376** Transmissions in the band 1646.5-1656.5 MHz from aircraft stations in the aeronautical mobile (R) service directly to terrestrial aeronautical stations, or between aircraft stations, are also authorized when such transmissions are used to extend or supplement the aircraft-to-satellite links.
- **5.376A** Mobile earth stations operating in the band 1660-1660.5 MHz shall not cause harmful interference to stations in the radio astronomy service.
- **5.379** *Additional allocation:* in Bangladesh, India, Indonesia, Nigeria and Pakistan, the band 1660.5-1668.4 MHz is also allocated to the meteorological aids service on a secondary basis.
- **5.379A** Administrations are urged to give all practicable protection in the band 1660.5-1668.4 MHz for future research in radio astronomy, particularly by eliminating air-to-ground transmissions in the meteorological aids service in the band 1664.4-1668.4 MHz as soon as practicable.
- **5.379B** The use of the band 1668-1675 MHz by the mobile-satellite service is subject to coordination under No. 9.11A. In the band 1668-1668.4 MHz, Resolution 904 (WRC-07) shall apply. (WRC-07)
- **5.379C** In order to protect the radio astronomy service in the band 1668-1670 MHz, the aggregate power flux-density values produced by mobile earth stations in a network of the mobile-satellite service operating in this band shall not exceed –181 dB(W/m²) in 10 MHz and –194 dB(W/m²) in any 20 kHz at any radio astronomy station recorded in the Master International Frequency Register, for more than 2% of integration periods of 2000 s.
- **5.379D** For sharing of the band 1668.4-1675 MHz between the mobile-satellite service and the fixed and mobile services, Resolution 744 (Rev.WRC-07) shall apply. (WRC-07)
- **5.379E** In the band 1668.4-1675 MHz, stations in the mobile-satellite service shall not cause harmful interference to stations in the meteorological aids service in China, Iran (Islamic Republic of), Japan and Uzbekistan. In the band 1668.4-1675 MHz, administrations are urged not to implement new systems in the meteorological aids service and are encouraged to migrate existing meteorological aids service operations to other bands as soon as practicable.
- **5.380A** In the band 1670-1675 MHz, stations in the mobile-satellite service shall not cause harmful interference to, nor constrain the development of, existing earth stations in the meteorological-satellite service notified before 1 January 2004. Any new assignment to these earth stations in this band shall also be protected from harmful interference from stations in the mobile-satellite service. (WRC-07)
- **5.381** *Additional allocation:* in Afghanistan, Cuba, India, Iran (Islamic Republic of) and Pakistan, the band 1690-1700 MHz is also allocated to the fixed and mobile, except aeronautical mobile, services on a primary basis. (WRC-12)
- **5.382** *Different category of service:* in Saudi Arabia, Armenia, Azerbaijan, Bahrain, Belarus, Congo (Rep. of the), Egypt, the United Arab Emirates, Eritrea, Ethiopia, the Russian Federation, Guinea, Iraq, Israel, Jordan, Kazakhstan, Kuwait, the Former Yugoslav Republic of Macedonia, Lebanon, Mauritania, Moldova, Mongolia, Oman, Uzbekistan, Poland, Qatar, the Syrian Arab Republic, Kyrgyzstan, Somalia, Tajikistan, Tanzania, Turkmenistan, Ukraine and Yemen, the allocation of the band 1690-1700 MHz to the fixed and mobile, except aeronautical mobile,

- services is on a primary basis (see No. 5.33), and in the Dem. People's Rep. of Korea, the allocation of the band 1690-1700 MHz to the fixed service is on a primary basis (see No. 5.33) and to the mobile, except aeronautical mobile, service on a secondary basis. (WRC-12)
- **5.384** *Additional allocation:* in India, Indonesia and Japan, the band 1700-1710 MHz is also allocated to the space research service (space-to-Earth) on a primary basis.
- **5.384A** The bands, or portions of the bands, 1710-1885 MHz, 2300-2400 MHz and 2500-2690 MHz, are identified for use by administrations wishing to implement International Mobile Telecommunications (IMT) in accordance with Resolution 223 (Rev.WRC-15). This identification does not preclude the use of these bands by any application of the services to which they are allocated and does not establish priority in the Radio Regulations. (WRC-15)
- **5.385** *Additional allocation:* the band 1718.8-1722.2 MHz is also allocated to the radio astronomy service on a secondary basis for spectral line observations.
- **5.386** *Additional allocation:* the band 1750-1850 MHz is also allocated to the space operation (Earth-to-space) and space research (Earth-to-space) services in Region 2, in Australia, Guam, India, Indonesia and Japan on a primary basis, subject to agreement obtained under No. 9.21, having particular regard to troposcatter systems.
- **5.387** *Additional allocation:* in Belarus, Georgia, Kazakhstan, Kyrgyzstan, Romania, Tajikistan and Turkmenistan, the band 1770-1790 MHz is also allocated to the meteorological-satellite service on a primary basis, subject to agreement obtained under No. 9.21. (WRC-12)
- **5.388** The bands 1885-2025 MHz and 2110-2200 MHz are intended for use, on a worldwide basis, by administrations wishing to implement International Mobile Telecommunications (IMT). Such use does not preclude the use of these bands by other services to which they are allocated. The bands should be made available for IMT in accordance with Resolution 212 (Rev.WRC-15). (See also Resolution 223 (Rev.WRC-15).) (WRC-15)
- **5.388A** In Regions 1 and 3, the bands 1885-1980 MHz, 2010-2025 MHz and 2110-2170 MHz and, in Region 2, the bands 1885-1980 MHz and 2110-2160 MHz may be used by high altitude platform stations as base stations to provide International Mobile Telecommunications (IMT), in accordance with Resolution 221 (Rev.WRC-07). Their use by IMT applications using high altitude platform stations as base stations does not preclude the use of these bands by any station in the services to which they are allocated and does not establish priority in the Radio Regulations. (WRC-12)
- **5.388B** In Algeria, Saudi Arabia, Bahrain, Benin, Burkina Faso, Cameroon, Comoros, Côte d'Ivoire, China, Cuba, Djibouti, Egypt, United Arab Emirates, Eritrea, Ethiopia, Gabon, Ghana, India, Iran (Islamic Republic of), Israel, Jordan, Kenya, Kuwait, Libya, Mali, Morocco, Mauritania, Nigeria, Oman, Uganda, Pakistan, Qatar, the Syrian Arab Republic, Senegal, Singapore, Sudan, South Sudan, Tanzania, Chad, Togo, Tunisia, Yemen, Zambia and Zimbabwe, for the purpose of protecting fixed and mobile services, including IMT mobile stations, in their territories from cochannel interference, a high altitude platform station (HAPS) operating as an IMT base station in neighbouring countries, in the bands referred to in No. 5.388A, shall not exceed a co-channel power flux-density of $-127 \text{ dB}(W/(m^2 \cdot MHz))$ at the Earth's surface outside a country's borders unless explicit agreement of the affected administration is provided at the time of the notification of HAPS. (WRC-12)
- **5.389A** The use of the bands 1980-2010 MHz and 2170-2200 MHz by the mobile-satellite service is subject to coordination under No. 9.11A and to the provisions of Resolution 716 (Rev.WRC-12). (FCC)
- **5.389B** The use of the band 1980-1990 MHz by the mobile-satellite service shall not cause harmful interference to or constrain the development of the fixed and mobile services in Argentina, Brazil, Canada, Chile, Ecuador, the United States, Honduras, Jamaica, Mexico, Peru, Suriname, Trinidad and Tobago, Uruguay and Venezuela.
- **5.389C** The use of the bands 2010-2025 MHz and 2160-2170 MHz in Region 2 by the mobile-satellite service is subject to coordination under No. 9.11A and to the provisions of Resolution 716 (Rev.WRC-12). (FCC)
- **5.389E** The use of the bands 2010-2025 MHz and 2160-2170 MHz by the mobile-satellite service in Region 2 shall not cause harmful interference to or constrain the development of the fixed and mobile services in Regions 1 and 3.
- **5.389F** In Algeria, Benin, Cape Verde, Egypt, Iran (Islamic Republic of), Mali, Syrian Arab Republic and Tunisia, the use of the bands 1980-2010 MHz and 2170-2200 MHz by the mobile-satellite service shall neither cause harmful

- interference to the fixed and mobile services, nor hamper the development of those services prior to 1 January 2005, nor shall the former service request protection from the latter services.
- **5.391** In making assignments to the mobile service in the bands 2025-2110 MHz and 2200-2290 MHz, administrations shall not introduce high-density mobile systems, as described in Recommendation ITU-R SA.1154, and shall take that Recommendation into account for the introduction of any other type of mobile system.
- **5.392** Administrations are urged to take all practicable measures to ensure that space-to-space transmissions between two or more non-geostationary satellites, in the space research, space operations and Earth exploration-satellite services in the bands 2025-2110 MHz and 2200-2290 MHz, shall not impose any constraints on Earth-to-space, space-to-Earth and other space-to-space transmissions of those services and in those bands between geostationary and non-geostationary satellites.
- **5.393** *Additional allocation:* in Canada, the United States, India and Mexico, the band 2310-2360 MHz is also allocated to the broadcasting-satellite service (sound) and complementary terrestrial sound broadcasting service on a primary basis. Such use is limited to digital audio broadcasting and is subject to the provisions of Resolution 528 (Rev.WRC-03), with the exception of *resolves* 3 in regard to the limitation on broadcasting-satellite systems in the upper 25 MHz. (WRC-07)
- **5.394** In the United States, the use of the band 2300-2390 MHz by the aeronautical mobile service for telemetry has priority over other uses by the mobile services. In Canada, the use of the band 2360-2400 MHz by the aeronautical mobile service for telemetry has priority over other uses by the mobile services. (WRC-07)
- **5.395** In France and Turkey, the use of the band 2310-2360 MHz by the aeronautical mobile service for telemetry has priority over other uses by the mobile service.
- **5.396** Space stations of the broadcasting-satellite service in the band 2310-2360 MHz operating in accordance with No. 5.393 that may affect the services to which this band is allocated in other countries shall be coordinated and notified in accordance with Resolution 33 (Rev.WRC-03). Complementary terrestrial broadcasting stations shall be subject to bilateral coordination with neighbouring countries prior to their bringing into use. (FCC)
- **5.398** In respect of the radiodetermination-satellite service in the band 2483.5-2500 MHz, the provisions of No. 4.10 do not apply.
- **5.398A** *Different category of service:* In Armenia, Azerbaijan, Belarus, the Russian Federation, Kazakhstan, Uzbekistan, Kyrgyzstan, Tajikistan and Ukraine, the band 2483.5-2500 MHz is allocated on a primary basis to the radiolocation service. The radiolocation stations in these countries shall not cause harmful interference to, or claim protection from, stations of the fixed, mobile and mobile-satellite services operating in accordance with the Radio Regulations in the frequency band 2483.5-2500 MHz. (WRC-12)
- **5.399** Except for cases referred to in No. 5.401, stations of the radiodetermination-satellite service operating in the frequency band 2483.5-2500 MHz for which notification information is received by the Bureau after 17 February 2012, and the service area of which includes Armenia, Azerbaijan, Belarus, the Russian Federation, Kazakhstan, Uzbekistan, Kyrgyzstan, Tajikistan and Ukraine, shall not cause harmful interference to, and shall not claim protection from stations of the radiolocation service operating in these countries in accordance with No. 5.398A. (WRC-12)
- **5.401** In Angola, Australia, Bangladesh, Burundi, China, Eritrea, Ethiopia, India, Iran (Islamic Republic of), Lebanon, Liberia, Libya, Madagascar, Mali, Pakistan, Papua New Guinea, Syrian Arab Republic, Dem. Rep. of the Congo, Sudan, Swaziland, Togo and Zambia, the band 2483.5-2500 MHz was already allocated on a primary basis to the radiodetermination-satellite service before WRC-12, subject to agreement obtained under No. 9.21 from countries not listed in this provision. Systems in the radiodetermination-satellite service for which complete coordination information has been received by the Radiocommunication Bureau before 18 February 2012 will retain their regulatory status, as of the date of receipt of the coordination request information. (WRC-12)
- **5.402** The use of the band 2483.5-2500 MHz by the mobile-satellite and the radiodetermination-satellite services is subject to the coordination under No. 9.11A. Administrations are urged to take all practicable steps to prevent harmful interference to the radio astronomy service from emissions in the 2483.5-2500 MHz band, especially those caused by second-harmonic radiation that would fall into the 4990-5000 MHz band allocated to the radio astronomy service worldwide.

- **5.403** Subject to agreement obtained under No. 9.21, the band 2520-2535 MHz may also be used for the mobile-satellite (space-to-Earth), except aeronautical mobile-satellite, service for operation limited to within national boundaries. The provisions of No. 9.11A apply. (WRC-07)
- **5.404** *Additional allocation:* in India and Iran (Islamic Republic of), the band 2500-2516.5 MHz may also be used for the radiodetermination-satellite service (space-to-Earth) for operation limited to within national boundaries, subject to agreement obtained under No. 9.21.
- **5.407** In the band 2500-2520 MHz, the power flux-density at the surface of the Earth from space stations operating in the mobile-satellite (space-to-Earth) service shall not exceed -152 dB (W/(m² · 4 kHz)) in Argentina, unless otherwise agreed by the administrations concerned.
- **5.410** The band 2500-2690 MHz may be used for tropospheric scatter systems in Region 1, subject to agreement obtained under No. 9.21. No. 9.21 does not apply to tropospheric scatter links situated entirely outside Region 1. Administrations shall make all practicable efforts to avoid developing new tropospheric scatter systems in this band. When planning new tropospheric scatter radio-relay links in this band, all possible measures shall be taken to avoid directing the antennas of these links towards the geostationary-satellite orbit. (WRC-12)
- **5.412** *Alternative allocation:* in Kyrgyzstan and Turkmenistan, the band 2500-2690 MHz is allocated to the fixed and mobile, except aeronautical mobile, services on a primary basis. (WRC-12)
- **5.413** In the design of systems in the broadcasting-satellite service in the bands between 2500 MHz and 2690 MHz, administrations are urged to take all necessary steps to protect the radio astronomy service in the band 2690-2700 MHz.
- **5.414** The allocation of the frequency band 2500-2520 MHz to the mobile-satellite service (space-to-Earth) is subject to coordination under No. 9.11A. (WRC-07)
- **5.414A** In Japan and India, the use of the bands 2500-2520 MHz and 2520-2535 MHz, under No. 5.403, by a satellite network in the mobile-satellite service (space-to-Earth) is limited to operation within national boundaries and subject to the application of No. 9.11A. The following pfd values shall be used as a threshold for coordination under No. 9.11A, for all conditions and for all methods of modulation, in an area of 1000 km around the territory of the administration notifying the mobile-satellite service network:

```
-136 dB(W/(m<sup>2</sup> · MHz)) for 0^{\circ} \le \theta \le 5^{\circ}

-136 + 0.55 (\theta - 5) dB(W/(m<sup>2</sup> · MHz)) for 5^{\circ} < \theta \le 25^{\circ}

-125 dB(W/(m<sup>2</sup> · MHz)) for 25^{\circ} < \theta \le 90^{\circ}
```

where θ is the angle of arrival of the incident wave above the horizontal plane, in degrees. Outside this area Table 21-4 of Article 21 shall apply. Furthermore, the coordination thresholds in Table 5-2 of Annex 1 to Appendix 5 of the Radio Regulations (Edition of 2004), in conjunction with the applicable provisions of Articles 9 and 11 associated with No. 9.11A, shall apply to systems for which complete notification information has been received by the Radicommunication Bureau by 14 November 2007 and that have been brought into use by that date. (WRC-07)

- **5.415** The use of the bands 2500-2690 MHz in Region 2 and 2500-2535 MHz and 2655-2690 MHz in Region 3 by the fixed-satellite service is limited to national and regional systems, subject to agreement obtained under No. 9.21, giving particular attention to the broadcasting-satellite service in Region 1. (WRC-07)
- **5.415A** *Additional allocation:* in India and Japan, subject to agreement obtained under No. 9.21, the band 2515-2535 MHz may also be used for the aeronautical mobile-satellite service (space-to-Earth) for operation limited to within their national boundaries.
- **5.416** The use of the band 2520-2670 MHz by the broadcasting-satellite service is limited to national and regional systems for community reception, subject to agreement obtained under No. 9.21. The provisions of No. 9.19 shall be applied by administrations in this band in their bilateral and multilateral negotiations. (WRC-07)
- **5.417A** In applying provision No. 5.418, in Korea (Rep. of) and Japan, *resolves* 3 of Resolution 528 (Rev.WRC-03) is relaxed to allow the broadcasting-satellite service (sound) and the complementary terrestrial broadcasting service to additionally operate on a primary basis in the band 2605-2630 MHz. This use is limited to systems intended for national coverage. An administration listed in this provision shall not have simultaneously two overlapping

frequency assignments, one under this provision and the other under No. 5.416. The provisions of No. 5.416 and Table 21-4 of Article 21 do not apply. Use of non-geostationary-satellite systems in the broadcasting-satellite service (sound) in the band 2605-2630 MHz is subject to the provisions of Resolution 539 (Rev.WRC-03). The power flux-density at the Earth's surface produced by emissions from a geostationary broadcasting-satellite service (sound) space station operating in the band 2605-2630 MHz for which complete Appendix 4 coordination information, or notification information, has been received after 4 July 2003, for all conditions and for all methods of modulation, shall not exceed the following limits:

```
-130 \text{ dB(W/(m^2 \cdot \text{MHz})) for } 0^{\circ} \le \theta \le 5^{\circ}

-130 + 0.4 (\theta - 5) \text{ dB(W/(m^2 \cdot \text{MHz})) for } 5^{\circ} < \theta \le 25^{\circ}

-122 \text{ dB(W/(m^2 \cdot \text{MHz})) for } 25^{\circ} < \theta \le 90^{\circ}
```

where θ is the angle of arrival of the incident wave above the horizontal plane, in degrees. These limits may be exceeded on the territory of any country whose administration has so agreed. In the case of the broadcasting-satellite service (sound) networks of Korea (Rep. of), as an exception to the limits above, the power flux-density value of $-122 \ dB(W/(m^2 \cdot MHz))$ shall be used as a threshold for coordination under No. 9.11 in an area of 1000 km around the territory of the administration notifying the broadcasting-satellite service (sound) system, for angles of arrival greater than 35°.

- **5.417B** In Korea (Rep. of) and Japan, use of the band 2605-2630 MHz by non-geostationary-satellite systems in the broadcasting-satellite service (sound), pursuant to No. 5.417A, for which complete Appendix 4 coordination information, or notification information, has been received after 4 July 2003, is subject to the application of the provisions of No. 9.12A, in respect of geostationary-satellite networks for which complete Appendix 4 coordination information, or notification information, is considered to have been received after 4 July 2003, and No. 22.2 does not apply. No. 22.2 shall continue to apply with respect to geostationary-satellite networks for which complete Appendix 4 coordination information, or notification information, is considered to have been received before 5 July 2003.
- **5.417C** Use of the band 2605-2630 MHz by non-geostationary-satellite systems in the broadcasting-satellite service (sound), pursuant to No. 5.417A, for which complete Appendix 4 coordination information, or notification information, has been received after 4 July 2003, is subject to the application of the provisions of No. 9.12.
- **5.417D** Use of the band 2605-2630 MHz by geostationary-satellite networks for which complete Appendix 4 coordination information, or notification information, has been received after 4 July 2003 is subject to the application of the provisions of No. 9.13 with respect to non-geostationary-satellite systems in the broadcasting-satellite service (sound), pursuant to No. 5.417A, and No. 22.2 does not apply.
- **5.418** *Additional allocation:* in Korea (Rep. of), India, Japan and Thailand, the band 2535-2655 MHz is also allocated to the broadcasting-satellite service (sound) and complementary terrestrial broadcasting service on a primary basis. Such use is limited to digital audio broadcasting and is subject to the provisions of Resolution 528 (Rev.WRC-03). The provisions of No. 5.416 and Table 21-4 of Article 21, do not apply to this additional allocation. Use of non-geostationary-satellite systems in the broadcasting-satellite service (sound) is subject to Resolution 539 (Rev.WRC-03). Geostationary broadcasting-satellite service (sound) systems for which complete Appendix 4 coordination information has been received after 1 June 2005 are limited to systems intended for national coverage. The power flux-density at the Earth's surface produced by emissions from a geostationary broadcasting-satellite service (sound) space station operating in the band 2630-2655 MHz, and for which complete Appendix 4 coordination information has been received after 1 June 2005, shall not exceed the following limits, for all conditions and for all methods of modulation:

```
-130 \text{ dB(W/(m}^2 \cdot \text{MHz)) for } 0^{\circ} \le \theta \le 5^{\circ}

-130 + 0.4 (\theta - 5) \text{ dB(W/(m}^2 \cdot \text{MHz)) for } 5^{\circ} < \theta \le 25^{\circ}

-122 \text{ dB(W/(m}^2 \cdot \text{MHz)) for } 25^{\circ} < \theta \le 90^{\circ}
```

where θ is the angle of arrival of the incident wave above the horizontal plane, in degrees. These limits may be exceeded on the territory of any country whose administration has so agreed. As an exception to the limits above, the pfd value of $-122 \text{ dB}(W/(m^2 \cdot \text{MHz}))$ shall be used as a threshold for coordination under No. 9.11 in an area of

1500 km around the territory of the administration notifying the broadcasting-satellite service (sound) system.

In addition, an administration listed in this provision shall not have simultaneously two overlapping frequency assignments, one under this provision and the other under No. 5.416 for systems for which complete Appendix 4 coordination information has been received after 1 June 2005. (WRC-12)

- **5.418A** In certain Region 3 countries listed in No. 5.418, use of the band 2630-2655 MHz by non-geostationary-satellite systems in the broadcasting-satellite service (sound) for which complete Appendix 4 coordination information, or notification information, has been received after 2 June 2000, is subject to the application of the provisions of No. 9.12A, in respect of geostationary-satellite networks for which complete Appendix 4 coordination information, or notification information, is considered to have been received after 2 June 2000, and No. 22.2 does not apply. No. 22.2 shall continue to apply with respect to geostationary-satellite networks for which complete Appendix 4 coordination information, or notification information, is considered to have been received before 3 June 2000.
- **5.418B** Use of the band 2630-2655 MHz by non-geostationary-satellite systems in the broadcasting-satellite service (sound), pursuant to No. 5.418, for which complete Appendix 4 coordination information, or notification information, has been received after 2 June 2000, is subject to the application of the provisions of No. 9.12.
- **5.418C** Use of the band 2630-2655 MHz by geostationary-satellite networks for which complete Appendix 4 coordination information, or notification information, has been received after 2 June 2000 is subject to the application of the provisions of No. 9.13 with respect to non-geostationary-satellite systems in the broadcasting-satellite service (sound), pursuant to No. 5.418 and No. 22.2 does not apply.
- **5.419** When introducing systems of the mobile-satellite service in the band 2670-2690 MHz, administrations shall take all necessary steps to protect the satellite systems operating in this band prior to 3 March 1992. The coordination of mobile-satellite systems in the band shall be in accordance with No. 9.11A. (WRC-07)
- **5.420** The band 2655-2670 MHz may also be used for the mobile-satellite (Earth-to-space), except aeronautical mobile-satellite, service for operation limited to within national boundaries, subject to agreement obtained under No. 9.21. The coordination under No. 9.11A applies. (WRC-07)
- **5.422** *Additional allocation:* in Saudi Arabia, Armenia, Azerbaijan, Bahrain, Belarus, Brunei Darussalam, Congo (Rep. of the), Côte d'Ivoire, Cuba, Djibouti, Egypt, the United Arab Emirates, Eritrea, Ethiopia, Gabon, Georgia, Guinea, Guinea-Bissau, Iran (Islamic Republic of), Iraq, Israel, Jordan, Kuwait, Lebanon, Mauritania, Mongolia, Montenegro, Nigeria, Oman, Pakistan, the Philippines, Qatar, Syrian Arab Republic, Kyrgyzstan, the Dem. Rep. of the Congo, Romania, Somalia, Tajikistan, Tunisia, Turkmenistan, Ukraine and Yemen, the band 2690-2700 MHz is also allocated to the fixed and mobile, except aeronautical mobile, services on a primary basis. Such use is limited to equipment in operation by 1 January 1985. (WRC-12)
- **5.423** In the band 2700-2900 MHz, ground-based radars used for meteorological purposes are authorized to operate on a basis of equality with stations of the aeronautical radionavigation service.
- **5.424** *Additional allocation:* in Canada, the band 2850-2900 MHz is also allocated to the maritime radionavigation service, on a primary basis, for use by shore-based radars.
- **5.424A** In the band 2900-3100 MHz, stations in the radiolocation service shall not cause harmful interference to, nor claim protection from, radar systems in the radionavigation service.
- **5.425** In the band 2900-3100 MHz, the use of the shipborne interrogator-transponder (SIT) system shall be confined to the sub-band 2930-2950 MHz.
- **5.426** The use of the band 2900-3100 MHz by the aeronautical radionavigation service is limited to ground-based radars.
- **5.427** In the bands 2900-3100 MHz and 9300-9500 MHz, the response from radar transponders shall not be capable of being confused with the response from radar beacons (racons) and shall not cause interference to ship or aeronautical radars in the radionavigation service, having regard, however, to No. 4.9.
- **5.428** *Additional allocation:* in Azerbaijan, Mongolia, Kyrgyzstan and Turkmenistan, the band 3100-3300 MHz is also allocated to the radionavigation service on a primary basis. (WRC-12)
- 5.429 Additional allocation: in Saudi Arabia, Bahrain, Bangladesh, Brunei Darussalam, Cameroon, China, Congo

(Rep. of the), Korea (Rep. of), Côte d'Ivoire, Egypt, the United Arab Emirates, India, Indonesia, Iran (Islamic Republic of), Iraq, Israel, Japan, Jordan, Kenya, Kuwait, Lebanon, Libya, Malaysia, Oman, Uganda, Pakistan, Qatar, the Syrian Arab Republic, the Dem. Rep. of the Congo, the Dem. People's Rep. of Korea and Yemen, the band 3300-3400 MHz is also allocated to the fixed and mobile services on a primary basis. The countries bordering the Mediterranean shall not claim protection for their fixed and mobile services from the radiolocation service. (WRC-12)

5.430 *Additional allocation:* in Azerbaijan, Mongolia, Kyrgyzstan and Turkmenistan, the band 3300-3400 MHz is also allocated to the radionavigation service on a primary basis. (WRC-12)

5.430A Different category of service: in Albania, Algeria, Germany, Andorra, Saudi Arabia, Austria, Azerbaijan, Bahrain, Belgium, Benin, Bosnia and Herzegovina, Botswana, Bulgaria, Burkina Faso, Cameroon, Cyprus, Vatican, Congo (Rep. of the), Côte d'Ivoire, Croatia, Denmark, Egypt, Spain, Estonia, Finland, France and French overseas departments and communities in Region 1, Gabon, Georgia, Greece, Guinea, Hungary, Ireland, Iceland, Israel, Italy, Jordan, Kuwait, Lesotho, Latvia, The Former Yugoslav Republic of Macedonia, Liechtenstein, Lithuania, Malawi, Mali, Malta, Morocco, Mauritania, Moldova, Monaco, Mongolia, Montenegro, Mozambique, Namibia, Niger, Norway, Oman, Netherlands, Poland, Portugal, Qatar, the Syrian Arab Republic, the Dem. Rep. of the Congo, Slovakia, Czech Rep., Romania, United Kingdom, San Marino, Senegal, Serbia, Sierra Leone, Slovenia, South Africa, Sweden, Switzerland, Swaziland, Chad, Togo, Tunisia, Turkey, Ukraine, Zambia and Zimbabwe, the band 3400-3600 MHz is allocated to the mobile, except aeronautical mobile, service on a primary basis subject to agreement obtained under No. 9.21 with other administrations and is identified for International Mobile Telecommunications (IMT). This identification does not preclude the use of this band by any application of the services to which it is allocated and does not establish priority in the Radio Regulations. At the stage of coordination the provisions of Nos. 9.17 and 9.18 also apply. Before an administration brings into use a (base or mobile) station of the mobile service in this band, it shall ensure that the power flux-density (pfd) produced at 3 m above ground does not exceed -154.5 dB(W/(m² · 4 kHz)) for more than 20% of time at the border of the territory of any other administration. This limit may be exceeded on the territory of any country whose administration has so agreed. In order to ensure that the pfd limit at the border of the territory of any other administration is met, the calculations and verification shall be made, taking into account all relevant information, with the mutual agreement of both administrations (the administration responsible for the terrestrial station and the administration responsible for the earth station), with the assistance of the Bureau if so requested. In case of disagreement, the calculation and verification of the pfd shall be made by the Bureau, taking into account the information referred to above. Stations of the mobile service in the band 3400-3600 MHz shall not claim more protection from space stations than that provided in Table 21-4 of the Radio Regulations (Edition of 2004). This allocation is effective from 17 November 2010. (WRC-12)

5.431 Additional allocation: in Germany, Israel and the United Kingdom, the band 3400-3475 MHz is also allocated to the amateur service on a secondary basis.

5.431A *Different category of service:* in Argentina, Brazil, Chile, Costa Rica, Cuba, French overseas departments and communities in Region 2, Dominican Republic, El Salvador, Guatemala, Mexico, Paraguay, Suriname, Uruguay and Venezuela, the band 3400-3500 MHz is allocated to the mobile, except aeronautical mobile, service on a primary basis, subject to agreement obtained under No. 9.21. Stations of the mobile service in the band 3400-3500 MHz shall not claim more protection from space stations than that provided in Table 21-4 of the Radio Regulations (Edition of 2004). (WRC-12)

5.432 *Different category of service:* in Korea (Rep. of), Japan and Pakistan, the allocation of the band 3400-3500 MHz to the mobile, except aeronautical mobile, service is on a primary basis (see No. 5.33).

5.432A In Korea (Rep. of), Japan and Pakistan, the band 3400-3500 MHz is identified for International Mobile Telecommunications (IMT). This identification does not preclude the use of this band by any application of the services to which it is allocated and does not establish priority in the Radio Regulations. At the stage of coordination the provisions of Nos. 9.17 and 9.18 also apply. Before an administration brings into use a (base or mobile) station of the mobile service in this band it shall ensure that the power flux-density (pfd) produced at 3 m above ground does not exceed -154.5 dB(W/(m² · 4 kHz)) for more than 20% of time at the border of the territory of any other administration. This limit may be exceeded on the territory of any country whose administration has so agreed. In order to ensure that the pfd limit at the border of the territory of any other administration is met, the calculations and verification shall be made, taking into account all relevant information, with the mutual agreement of both administrations (the administration responsible for the terrestrial station and the administration responsible for the

earth station), with the assistance of the Bureau if so requested. In case of disagreement, the calculation and verification of the pfd shall be made by the Bureau, taking into account the information referred to above. Stations of the mobile service in the band 3400-3500 MHz shall not claim more protection from space stations than that provided in Table 21-4 of the Radio Regulations (Edition of 2004). (WRC-07)

- **5.432B** Different category of service: in Bangladesh, China, French overseas communities of Region 3, India, Iran (Islamic Republic of), New Zealand and Singapore, the band 3400-3500 MHz is allocated to the mobile, except aeronautical mobile, service on a primary basis, subject to agreement obtained under No. 9.21 with other administrations and is identified for International Mobile Telecommunications (IMT). This identification does not preclude the use of this band by any application of the services to which it is allocated and does not establish priority in the Radio Regulations. At the stage of coordination the provisions of Nos. 9.17 and 9.18 also apply. Before an administration brings into use a (base or mobile) station of the mobile service in this band it shall ensure that the power flux-density (pfd) produced at 3 m above ground does not exceed -154.5 dB(W/(m² · 4 kHz)) for more than 20% of time at the border of the territory of any other administration. This limit may be exceeded on the territory of any country whose administration has so agreed. In order to ensure that the pfd limit at the border of the territory of any other administration is met, the calculations and verification shall be made, taking into account all relevant information, with the mutual agreement of both administrations (the administration responsible for the terrestrial station and the administration responsible for the earth station) with the assistance of the Bureau if so requested. In case of disagreement, the calculation and verification of the pfd shall be made by the Bureau, taking into account the information referred to above. Stations of the mobile service in the band 3400-3500 MHz shall not claim more protection from space stations than that provided in Table 21-4 of the Radio Regulations (Edition of 2004). This allocation is effective from 17 November 2010. (WRC-12)
- **5.433** In Regions 2 and 3, in the band 3400-3600 MHz the radiolocation service is allocated on a primary basis. However, all administrations operating radiolocation systems in this band are urged to cease operations by 1985. Thereafter, administrations shall take all practicable steps to protect the fixed-satellite service and coordination requirements shall not be imposed on the fixed-satellite service.
- **5.433A** In Bangladesh, China, French overseas communities of Region 3, Korea (Rep. of), India, Iran (Islamic Republic of), Japan, New Zealand and Pakistan, the band 3500-3600 MHz is identified for International Mobile Telecommunications (IMT). This identification does not preclude the use of this band by any application of the services to which it is allocated and does not establish priority in the Radio Regulations. At the stage of coordination the provisions of Nos. 9.17 and 9.18 also apply. Before an administration brings into use a (base or mobile) station of the mobile service in this band it shall ensure that the power flux-density (pfd) produced at 3 m above ground does not exceed -154.5 dB (W/(m² · 4 kHz)) for more than 20% of time at the border of the territory of any other administration. This limit may be exceeded on the territory of any country whose administration has so agreed. In order to ensure that the pfd limit at the border of the territory of any other administration is met, the calculations and verification shall be made, taking into account all relevant information, with the mutual agreement of both administrations (the administration responsible for the terrestrial station and the administration responsible for the earth station), with the assistance of the Bureau if so requested. In case of disagreement, the calculation and verification of the pfd shall be made by the Bureau, taking into account the information referred to above. Stations of the mobile service in the band 3500-3600 MHz shall not claim more protection from space stations than that provided in Table 21-4 of the Radio Regulations (Edition of 2004). (WRC-12)
- **5.435** In Japan, in the band 3620-3700 MHz, the radiolocation service is excluded.
- **5.438** Use of the band 4200-4400 MHz by the aeronautical radionavigation service is reserved exclusively for radio altimeters installed on board aircraft and for the associated transponders on the ground. However, passive sensing in the Earth exploration-satellite and space research services may be authorized in this band on a secondary basis (no protection is provided by the radio altimeters).
- **5.439** *Additional allocation:* in Iran (Islamic Republic of), the band 4200-4400 MHz is also allocated to the fixed service on a secondary basis. (WRC-12)
- **5.440** The standard frequency and time signal-satellite service may be authorized to use the frequency 4202 MHz for space-to-Earth transmissions and the frequency 6427 MHz for Earth-to-space transmissions. Such transmissions shall be confined within the limits of \pm 2 MHz of these frequencies, subject to agreement obtained under No. 9.21.

- **5.440A** In Region 2 (except Brazil, Cuba, French overseas departments and communities, Guatemala, Paraguay, Uruguay and Venezuela), and in Australia, the band 4400-4940 MHz may be used for aeronautical mobile telemetry for flight testing by aircraft stations (see No. 1.83). Such use shall be in accordance with Resolution 416 (WRC-07) and shall not cause harmful interference to, nor claim protection from, the fixed-satellite and fixed services. Any such use does not preclude the use of this band by other mobile service applications or by other services to which this band is allocated on a co-primary basis and does not establish priority in the Radio Regulations. (WRC-07)
- **5.441** The use of the bands 4500-4800 MHz (space-to-Earth), 6725-7025 MHz (Earth-to-space) by the fixed-satellite service shall be in accordance with the provisions of Appendix 30B. The use of the bands 10.7-10.95 GHz (space-to-Earth), 11.2-11.45 GHz (space-to-Earth) and 12.75-13.25 GHz (Earth-to-space) by geostationary-satellite systems in the fixed-satellite service shall be in accordance with the provisions of Appendix 30B. The use of the bands 10.7-10.95 GHz (space-to-Earth), 11.2-11.45 GHz (space-to-Earth) and 12.75-13.25 GHz (Earth-to-space) by a non-geostationary-satellite system in the fixed-satellite service is subject to application of the provisions of No. 9.12 for coordination with other non-geostationary-satellite systems in the fixed-satellite service. Non-geostationary-satellite systems in the fixed-satellite service operating in accordance with the Radio Regulations, irrespective of the dates of receipt by the Bureau of the complete coordination or notification information, as appropriate, for the non-geostationary-satellite systems in the fixed-satellite service and of the complete coordination or notification information, as appropriate, for the geostationary-satellite networks, and No. 5.43A does not apply. Non-geostationary-satellite systems in the fixed-satellite service in the above bands shall be operated in such a way that any unacceptable interference that may occur during their operation shall be rapidly eliminated.
- **5.442** In the bands 4825-4835 MHz and 4950-4990 MHz, the allocation to the mobile service is restricted to the mobile, except aeronautical mobile, service. In Region 2 (except Brazil, Cuba, Guatemala, Paraguay, Uruguay and Venezuela), and in Australia, the band 4825-4835 MHz is also allocated to the aeronautical mobile service, limited to aeronautical mobile telemetry for flight testing by aircraft stations. Such use shall be in accordance with Resolution 416 (WRC-07) and shall not cause harmful interference to the fixed service. (WRC-07)
- **5.443** *Different category of service:* in Argentina, Australia and Canada, the allocation of the bands 4825-4835 MHz and 4950-4990 MHz to the radio astronomy service is on a primary basis (see No. 5.33).
- **5.443AA** In the frequency bands 5000-5030 MHz and 5091-5150 MHz, the aeronautical mobile-satellite (R) service is subject to agreement obtained under No. 9.21. The use of these bands by the aeronautical mobile-satellite (R) service is limited to internationally standardized aeronautical systems. (WRC-12)
- **5.443B** In order not to cause harmful interference to the microwave landing system operating above 5030 MHz, the aggregate power flux-density produced at the Earth's surface in the band 5030-5150 MHz by all the space stations within any radionavigation-satellite service system (space-to-Earth) operating in the band 5010-5030 MHz shall not exceed –124.5 dB(W/m²) in a 150 kHz band. In order not to cause harmful interference to the radio astronomy service in the band 4990-5000 MHz, radionavigation-satellite service systems operating in the band 5010-5030 MHz shall comply with the limits in the band 4990-5000 MHz defined in Resolution 741 (Rev.WRC-12). (WRC-12)
- **5.443C** The use of the frequency band 5030-5091 MHz by the aeronautical mobile (R) service is limited to internationally standardized aeronautical systems. Unwanted emissions from the aeronautical mobile (R) service in the frequency band 5030-5091 MHz shall be limited to protect RNSS system downlinks in the adjacent 5010-5030 MHz band. Until such time that an appropriate value is established in a relevant ITU-R Recommendation, the e.i.r.p. density limit of -75 dBW/MHz in the frequency band 5010-5030 MHz for any AM(R)S station unwanted emission should be used. (WRC-12)
- **5.443D** In the frequency band 5030-5091 MHz, the aeronautical mobile-satellite (R) service is subject to coordination under No. 9.11A. The use of this frequency band by the aeronautical mobile-satellite (R) service is limited to internationally standardized aeronautical systems. (WRC-12)
- **5.444** The frequency band 5030-5150 MHz is to be used for the operation of the international standard system (microwave landing system) for precision approach and landing. In the frequency band 5030-5091 MHz, the requirements of this system shall have priority over other uses of this band. For the use of the frequency band 5091-5150 MHz, No. 5.444A and Resolution 114 (Rev.WRC-12) apply. (WRC-12)
- **5.444A** Additional allocation: the band 5091-5150 MHz is also allocated to the fixed-satellite service (Earth-to-

space) on a primary basis. This allocation is limited to feeder links of non-geostationary satellite systems in the mobile-satellite service and is subject to coordination under No. 9.11A.

In the band 5091-5150 MHz, the following conditions also apply:

- prior to 1 January 2018, the use of the band 5091-5150 MHz by feeder links of non-geostationary-satellite systems in the mobile-satellite service shall be made in accordance with Resolution 114 (Rev.WRC-12);
- -after 1 January 2016, no new assignments shall be made to earth stations providing feeder links of non-geostationary mobile-satellite systems;
- -after 1 January 2018, the fixed-satellite service will become secondary to the aeronautical radionavigation service. (FCC)
- **5.444B** The use of the frequency band 5091-5150 MHz by the aeronautical mobile service is limited to:
- -systems operating in the aeronautical mobile (R) service and in accordance with international aeronautical standards, limited to surface applications at airports. Such use shall be in accordance with Resolution 748 (Rev.WRC-12);
- -aeronautical telemetry transmissions from aircraft stations (see No. 1.83) in accordance with Resolution 418 (Rev.WRC-12). (WRC-12)
- **5.446** Additional allocation: in the countries listed in No. 5.369, the band 5150-5216 MHz is also allocated to the radiodetermination-satellite service (space-to-Earth) on a primary basis, subject to agreement obtained under No. 9.21. In Region 2, the band is also allocated to the radiodetermination-satellite service (space-to-Earth) on a primary basis. In Regions 1 and 3, except those countries listed in Nos. 5.369 and Bangladesh, the band is also allocated to the radiodetermination-satellite service (space-to-Earth) on a secondary basis. The use by the radiodetermination-satellite service is limited to feeder links in conjunction with the radiodetermination-satellite service operating in the bands 1610-1626.5 MHz and/or 2483.5-2500 MHz. The total power flux-density at the Earth's surface shall in no case exceed –159 dB (W/m²) in any 4 kHz band for all angles of arrival. (WRC-12)
- **5.446A** The use of the bands 5150-5350 MHz and 5470-5725 MHz by the stations in the mobile, except aeronautical mobile, service shall be in accordance with Resolution 229 (Rev.WRC-12). (WRC-12)
- **5.446B** In the band 5150-5250 MHz, stations in the mobile service shall not claim protection from earth stations in the fixed-satellite service. No. 5.43A does not apply to the mobile service with respect to fixed-satellite service earth stations.
- **5.446**C *Additional allocation:* in Region 1 (except in Algeria, Saudi Arabia, Bahrain, Egypt, United Arab Emirates, Jordan, Kuwait, Lebanon, Morocco, Oman, Qatar, Syrian Arab Republic, Sudan, South Sudan and Tunisia) and in Brazil, the band 5150-5250 MHz is also allocated to the aeronautical mobile service on a primary basis, limited to aeronautical telemetry transmissions from aircraft stations (see No. 1.83), in accordance with Resolution 418 (Rev.WRC-12). These stations shall not claim protection from other stations operating in accordance with Article 5. No. 5.43A does not apply. (WRC-12)
- **5.447** *Additional allocation:* in Côte d'Ivoire, Egypt, Israel, Lebanon, the Syrian Arab Republic and Tunisia, the band 5150-5250 MHz is also allocated to the mobile service, on a primary basis, subject to agreement obtained under No. 9.21. In this case, the provisions of Resolution 229 (Rev.WRC-12) do not apply. (WRC-12)
- **5.447A** The allocation to the fixed-satellite service (Earth-to-space) in the band 5150-5250 MHz is limited to feeder links of non-geostationary-satellite systems in the mobile-satellite service and is subject to coordination under No. 9.11A.
- **5.447B** Additional allocation: the band 5150-5216 MHz is also allocated to the fixed-satellite service (space-to-Earth) on a primary basis. This allocation is limited to feeder links of non-geostationary-satellite systems in the mobile-satellite service and is subject to provisions of No. 9.11A. The power flux-density at the Earth's surface produced by space stations of the fixed-satellite service operating in the space-to-Earth direction in the band 5150-5216 MHz shall in no case exceed $-164 \text{ dB}(\text{W/m}^2)$ in any 4 kHz band for all angles of arrival.
- **5.447**C Administrations responsible for fixed-satellite service networks in the band 5150-5250 MHz operated under Nos. 5.447A and 5.447B shall coordinate on an equal basis in accordance with No. 9.11A with administrations responsible for non-geostationary-satellite networks operated under No. 5.446 and brought into use prior to 17

- November 1995. Satellite networks operated under No. 5.446 brought into use after 17 November 1995 shall not claim protection from, and shall not cause harmful interference to, stations of the fixed-satellite service operated under Nos. 5.447A and 5.447B.
- **5.447D** The allocation of the band 5250-5255 MHz to the space research service on a primary basis is limited to active spaceborne sensors. Other uses of the band by the space research service are on a secondary basis.
- **5.447E** *Additional allocation:* The band 5250-5350 MHz is also allocated to the fixed service on a primary basis in the following countries in Region 3: Australia, Korea (Rep. of), India, Indonesia, Iran (Islamic Republic of), Japan, Malaysia, Papua New Guinea, the Philippines, Dem. People's Rep. of Korea, Sri Lanka, Thailand and Viet Nam. The use of this band by the fixed service is intended for the implementation of fixed wireless access systems and shall comply with Recommendation ITU-R F.1613. In addition, the fixed service shall not claim protection from the radiodetermination, Earth exploration-satellite (active) and space research (active) services, but the provisions of No. 5.43A do not apply to the fixed service with respect to the Earth exploration-satellite (active) and space research (active) services. After implementation of fixed wireless access systems in the fixed service with protection for the existing radiodetermination systems, no more stringent constraints should be imposed on the fixed wireless access systems by future radiodetermination implementations. (WRC-07)
- **5.447F** In the band 5250-5350 MHz, stations in the mobile service shall not claim protection from the radiolocation service, the Earth exploration-satellite service (active) and the space research service (active). These services shall not impose on the mobile service more stringent protection criteria, based on system characteristics and interference criteria, than those stated in Recommendations ITU-R M.1638 and ITU-R RS.1632.
- **5.448** *Additional allocation:* in Azerbaijan, Kyrgyzstan, Romania and Turkmenistan, the band 5250-5350 MHz is also allocated to the radionavigation service on a primary basis. (WRC-12)
- **5.448A** The Earth exploration-satellite (active) and space research (active) services in the frequency band 5250-5350 MHz shall not claim protection from the radiolocation service. No. 5.43A does not apply.
- **5.448B** The Earth exploration-satellite service (active) operating in the band 5350-5570 MHz and space research service (active) operating in the band 5460-5570 MHz shall not cause harmful interference to the aeronautical radionavigation service in the band 5350-5460 MHz, the radionavigation service in the band 5460-5470 MHz and the maritime radionavigation service in the band 5470-5570 MHz.
- **5.448C** The space research service (active) operating in the band 5350-5460 MHz shall not cause harmful interference to nor claim protection from other services to which this band is allocated.
- **5.448D** In the frequency band 5350-5470 MHz, stations in the radiolocation service shall not cause harmful interference to, nor claim protection from, radar systems in the aeronautical radionavigation service operating in accordance with No. 5.449.
- **5.449** The use of the band 5350-5470 MHz by the aeronautical radionavigation service is limited to airborne radars and associated airborne beacons.
- **5.450** *Additional allocation:* in Austria, Azerbaijan, Iran (Islamic Republic of), Kyrgyzstan, Romania, Turkmenistan and Ukraine, the band 5470-5650 MHz is also allocated to the aeronautical radionavigation service on a primary basis. (WRC-12)
- **5.450A** In the band 5470-5725 MHz, stations in the mobile service shall not claim protection from radiodetermination services. Radiodetermination services shall not impose on the mobile service more stringent protection criteria, based on system characteristics and interference criteria, than those stated in Recommendation ITU-R M.1638.
- **5.450B** In the frequency band 5470-5650 MHz, stations in the radiolocation service, except ground-based radars used for meteorological purposes in the band 5600-5650 MHz, shall not cause harmful interference to, nor claim protection from, radar systems in the maritime radionavigation service.
- **5.451** *Additional allocation:* in the United Kingdom, the band 5470-5850 MHz is also allocated to the land mobile service on a secondary basis. The power limits specified in Nos. 21.2, 21.3, 21.4 and 21.5 shall apply in the band 5725-5850 MHz.

- **5.452** Between 5600 MHz and 5650 MHz, ground-based radars used for meteorological purposes are authorized to operate on a basis of equality with stations of the maritime radionavigation service.
- **5.453** *Additional allocation:* in Saudi Arabia, Bahrain, Bangladesh, Brunei Darussalam, Cameroon, China, Congo (Rep. of the), Korea (Rep. of), Côte d'Ivoire, Djibouti, Egypt, the United Arab Emirates, Gabon, Guinea, Equatorial Guinea, India, Indonesia, Iran (Islamic Republic of), Iraq, Israel, Japan, Jordan, Kenya, Kuwait, Lebanon, Libya, Madagascar, Malaysia, Niger, Nigeria, Oman, Uganda, Pakistan, the Philippines, Qatar, the Syrian Arab Republic, the Dem. People's Rep. of Korea, Singapore, Sri Lanka, Swaziland, Tanzania, Chad, Thailand, Togo, Viet Nam and Yemen, the band 5650-5850 MHz is also allocated to the fixed and mobile services on a primary basis. In this case, the provisions of Resolution 229 (Rev.WRC-12) do not apply. (WRC-12)
- **5.454** *Different category of service:* in Azerbaijan, the Russian Federation, Georgia, Kyrgyzstan, Tajikistan and Turkmenistan, the allocation of the band 5670-5725 MHz to the space research service is on a primary basis (see No. 5.33). (WRC-12)
- **5.455** *Additional allocation:* in Armenia, Azerbaijan, Belarus, Cuba, the Russian Federation, Georgia, Hungary, Kazakhstan, Moldova, Mongolia, Uzbekistan, Kyrgyzstan, Tajikistan, Turkmenistan and Ukraine, the band 5670-5850 MHz is also allocated to the fixed service on a primary basis. (WRC-07)
- **5.456** Additional allocation: in Cameroon, the band 5755-5850 MHz is also allocated to the fixed service on a primary basis.
- **5.457** In Australia, Burkina Faso, Cote d'Ivoire, Mali and Nigeria, the allocation to the fixed service in the bands 6440-6520 MHz (HAPS-to-ground direction) and 6560-6640 MHz (ground-to-HAPS direction) may also be used by gateway links for high-altitude platform stations (HAPS) within the territory of these countries. Such use is limited to operation in HAPS gateway links and shall not cause harmful interference to, and shall not claim protection from, existing services, and shall be in compliance with Resolution 150 (WRC-12). Existing services shall not be constrained in future development by HAPS gateway links. The use of HAPS gateway links in these bands requires explicit agreement with other administrations whose territories are located within 1000 kilometres from the border of an administration intending to use the HAPS gateway links. (WRC-12)
- **5.457A** In the bands 5925-6425 MHz and 14-14.5 GHz, earth stations located on board vessels may communicate with space stations of the fixed-satellite service. Such use shall be in accordance with Resolution 902 (WRC-03).
- **5.457B** In the bands 5925-6425 MHz and 14-14.5 GHz, earth stations located on board vessels may operate with the characteristics and under the conditions contained in Resolution 902 (WRC-03) in Algeria, Saudi Arabia, Bahrain, Comoros, Djibouti, Egypt, United Arab Emirates, Jordan, Kuwait, Libya, Morocco, Mauritania, Oman, Qatar, the Syrian Arab Republic, Sudan, South Sudan, Tunisia and Yemen, in the maritime mobile-satellite service on a secondary basis. Such use shall be in accordance with Resolution 902 (WRC-03). (WRC-12)
- **5.457C** In Region 2 (except Brazil, Cuba, French overseas departments and communities, Guatemala, Paraguay, Uruguay and Venezuela), the band 5925-6700 MHz may be used for aeronautical mobile telemetry for flight testing by aircraft stations (see No. 1.83). Such use shall be in accordance with Resolution 416 (WRC-07) and shall not cause harmful interference to, nor claim protection from, the fixed-satellite and fixed services. Any such use does not preclude the use of this band by other mobile service applications or by other services to which this band is allocated on a co-primary basis and does not establish priority in the Radio Regulations. (WRC-07)
- **5.458** In the band 6425-7075 MHz, passive microwave sensor measurements are carried out over the oceans. In the band 7075-7250 MHz, passive microwave sensor measurements are carried out. Administrations should bear in mind the needs of the Earth exploration-satellite (passive) and space research (passive) services in their future planning of the bands 6425-7025 MHz and 7075-7250 MHz.
- **5.458A** In making assignments in the band 6700-7075 MHz to space stations of the fixed-satellite service, administrations are urged to take all practicable steps to protect spectral line observations of the radio astronomy service in the band 6650-6675.2 MHz from harmful interference from unwanted emissions.
- **5.458B** The space-to-Earth allocation to the fixed-satellite service in the band 6700-7075 MHz is limited to feeder links for non-geostationary satellite systems of the mobile-satellite service and is subject to coordination under No. 9.11A. The use of the band 6700-7075 MHz (space-to-Earth) by feeder links for non-geostationary satellite systems in the mobile-satellite service is not subject to No. 22.2.

- **5.458C** Administrations making submissions in the band 7025-7075 MHz (Earth-to-space) for geostationary-satellite systems in the fixed-satellite service after 17 November 1995 shall consult on the basis of relevant ITU-R Recommendations with the administrations that have notified and brought into use non-geostationary-satellite systems in this frequency band before 18 November 1995 upon request of the latter administrations. This consultation shall be with a view to facilitating shared operation of both geostationary-satellite systems in the fixed-satellite service and non-geostationary-satellite systems in this band.
- **5.459** Additional allocation: in the Russian Federation, the frequency bands 7100-7155 MHz and 7190-7235 MHz are also allocated to the space operation service (Earth-to-space) on a primary basis, subject to agreement obtained under No. 9.21.
- **5.460** The use of the band 7145-7190 MHz by the space research service (Earth-to-space) is restricted to deep space; no emissions to deep space shall be effected in the band 7190-7235 MHz. Geostationary satellites in the space research service operating in the band 7190-7235 MHz shall not claim protection from existing and future stations of the fixed and mobile services and No. 5.43A does not apply.
- **5.461** *Additional allocation:* the bands 7250-7375 MHz (space-to-Earth) and 7900-8025 MHz (Earth-to-space) are also allocated to the mobile-satellite service on a primary basis, subject to agreement obtained under No. 9.21.
- **5.461A** The use of the band 7450-7550 MHz by the meteorological-satellite service (space-to-Earth) is limited to geostationary-satellite systems. Non-geostationary meteorological-satellite systems in this band notified before 30 November 1997 may continue to operate on a primary basis until the end of their lifetime.
- **5.461B** The use of the band 7750-7900 MHz by the meteorological-satellite service (space-to-Earth) is limited to non-geostationary satellite systems. (WRC-12)
- **5.462A** In Regions 1 and 3 (except for Japan), in the band 8025-8400 MHz, the Earth exploration-satellite service using geostationary satellites shall not produce a power flux-density in excess of the following values for angles of arrival (θ) , without the consent of the affected administration:
 - $-135 \text{ dB(W/m}^2)$ in a 1 MHz band for $0 \le \theta < 5^\circ$
 - $-135 + 0.5 (\theta 5) dB(W/m^2)$ in a 1 MHz band for $5 \le \theta < 25^{\circ}$
 - $-125 \text{ dB}(W/m^2)$ in a 1 MHz band for $25 \le \theta \le 90^{\circ}$ (WRC-12)
- **5.463** Aircraft stations are not permitted to transmit in the band 8025-8400 MHz.
- **5.465** In the space research service, the use of the band 8400-8450 MHz is limited to deep space.
- **5.466** *Different category of service:* in Singapore and Sri Lanka, the allocation of the band 8400-8500 MHz to the space research service is on a secondary basis (see No. 5.32). (WRC-12)
- **5.468** *Additional allocation:* in Saudi Arabia, Bahrain, Bangladesh, Brunei Darussalam, Burundi, Cameroon, China, Congo (Rep. of the), Costa Rica, Djibouti, Egypt, the United Arab Emirates, Gabon, Guyana, Indonesia, Iran (Islamic Republic of), Iraq, Jamaica, Jordan, Kenya, Kuwait, Lebanon, Libya, Malaysia, Mali, Morocco, Mauritania, Nepal, Nigeria, Oman, Uganda, Pakistan, Qatar, Syrian Arab Republic, the Dem. People's Rep. of Korea, Senegal, Singapore, Somalia, Sudan, Swaziland, Tanzania, Chad, Togo, Tunisia and Yemen, the band 8500-8750 MHz is also allocated to the fixed and mobile services on a primary basis. (WRC-12)
- **5.469** *Additional allocation:* in Armenia, Azerbaijan, Belarus, the Russian Federation, Georgia, Hungary, Lithuania, Mongolia, Uzbekistan, Poland, Kyrgyzstan, the Czech Rep., Romania, Tajikistan, Turkmenistan and Ukraine, the band 8500-8750 MHz is also allocated to the land mobile and radionavigation services on a primary basis. (WRC-12)
- **5.469A** In the band 8550-8650 MHz, stations in the Earth exploration-satellite service (active) and space research service (active) shall not cause harmful interference to, or constrain the use and development of, stations of the radiolocation service.
- **5.470** The use of the band 8750-8850 MHz by the aeronautical radionavigation service is limited to airborne Doppler navigation aids on a centre frequency of 8800 MHz.
- **5.471** Additional allocation: in Algeria, Germany, Bahrain, Belgium, China, Egypt, the United Arab Emirates, France, Greece, Indonesia, Iran (Islamic Republic of), Libya, the Netherlands, Qatar, Sudan and South Sudan, the

- bands 8825-8850 MHz and 9000-9200 MHz are also allocated to the maritime radionavigation service, on a primary basis, for use by shore-based radars only. (WRC-12)
- **5.472** In the bands 8850-9000 MHz and 9200-9225 MHz, the maritime radionavigation service is limited to shore-based radars.
- **5.473** *Additional allocation:* in Armenia, Austria, Azerbaijan, Belarus, Cuba, the Russian Federation, Georgia, Hungary, Mongolia, Uzbekistan, Poland, Kyrgyzstan, Romania, Tajikistan, Turkmenistan and Ukraine, the bands 8850-9000 MHz and 9200-9300 MHz are also allocated to the radionavigation service on a primary basis. (WRC-07)
- **5.473A** In the band 9000-9200 MHz, stations operating in the radiolocation service shall not cause harmful interference to, nor claim protection from, systems identified in No. 5.337 operating in the aeronautical radionavigation service, or radar systems in the maritime radionavigation service operating in this band on a primary basis in the countries listed in No. 5.471. (WRC-07)
- **5.474** In the band 9200-9500 MHz, search and rescue transponders (SART) may be used, having due regard to the appropriate ITU-R Recommendation (see also Article 31).
- **5.475** The use of the band 9300-9500 MHz by the aeronautical radionavigation service is limited to airborne weather radars and ground-based radars. In addition, ground-based radar beacons in the aeronautical radionavigation service are permitted in the band 9300-9320 MHz on condition that harmful interference is not caused to the maritime radionavigation service. (WRC-07)
- **5.475A** The use of the band 9300-9500 MHz by the Earth exploration-satellite service (active) and the space research service (active) is limited to systems requiring necessary bandwidth greater than 300 MHz that cannot be fully accommodated within the 9500-9800 MHz band. (WRC-07)
- **5.475B** In the band 9300-9500 MHz, stations operating in the radiolocation service shall not cause harmful interference to, nor claim protection from, radars operating in the radionavigation service in conformity with the Radio Regulations. Ground-based radars used for meteorological purposes have priority over other radiolocation uses. (WRC-07)
- **5.476A** In the band 9300-9800 MHz, stations in the Earth exploration-satellite service (active) and space research service (active) shall not cause harmful interference to, nor claim protection from, stations of the radionavigation and radiolocation services. (WRC-07)
- **5.477** *Different category of service:* in Algeria, Saudi Arabia, Bahrain, Bangladesh, Brunei Darussalam, Cameroon, Djibouti, Egypt, the United Arab Emirates, Eritrea, Ethiopia, Guyana, India, Indonesia, Iran (Islamic Republic of), Iraq, Jamaica, Japan, Jordan, Kuwait, Lebanon, Liberia, Malaysia, Nigeria, Oman, Pakistan, Qatar, Syrian Arab Republic, the Dem. People's Rep. of Korea, Singapore, Somalia, Sudan, South Sudan, Trinidad and Tobago, and Yemen, the allocation of the band 9800-10000 MHz to the fixed service is on a primary basis (see No. 5.33). (WRC-12)
- **5.478** *Additional allocation:* in Azerbaijan, Mongolia, Kyrgyzstan, Romania, Turkmenistan and Ukraine, the band 9800-10000 MHz is also allocated to the radionavigation service on a primary basis. (WRC-07)
- **5.478A** The use of the band 9800-9900 MHz by the Earth exploration-satellite service (active) and the space research service (active) is limited to systems requiring necessary bandwidth greater than 500 MHz that cannot be fully accommodated within the 9300-9800 MHz band. (WRC-07)
- **5.478B** In the band 9800-9900 MHz, stations in the Earth exploration-satellite service (active) and space research service (active) shall not cause harmful interference to, nor claim protection from stations of the fixed service to which this band is allocated on a secondary basis. (WRC-07)
- **5.479** The band 9975-10025 MHz is also allocated to the meteorological-satellite service on a secondary basis for use by weather radars.
- **5.480** *Additional allocation:* in Argentina, Brazil, Chile, Costa Rica, Cuba, El Salvador, Ecuador, Guatemala, Honduras, Mexico, Paraguay, the Netherlands Antilles, Peru and Uruguay, the band 10-10.45 GHz is also allocated to the fixed and mobile services on a primary basis. In Venezuela, the band 10-10.45 GHz is also allocated to the fixed service on a primary basis. (WRC-07)

- **5.481** *Additional allocation:* in Germany, Angola, Brazil, China, Costa Rica, Côte d'Ivoire, El Salvador, Ecuador, Spain, Guatemala, Hungary, Japan, Kenya, Morocco, Nigeria, Oman, Uzbekistan, Pakistan, Paraguay, Peru, the Dem. People's Rep. of Korea, Romania, Tanzania, Thailand and Uruguay, the band 10.45-10.5 GHz is also allocated to the fixed and mobile services on a primary basis. (WRC-12)
- **5.482** In the band 10.6-10.68 GHz, the power delivered to the antenna of stations of the fixed and mobile, except aeronautical mobile, services shall not exceed –3 dBW. This limit may be exceeded, subject to agreement obtained under No. 9.21. However, in Algeria, Saudi Arabia, Armenia, Azerbaijan, Bahrain, Bangladesh, Belarus, Egypt, United Arab Emirates, Georgia, India, Indonesia, Iran (Islamic Republic of), Iraq, Jordan, Kazakhstan, Kuwait, Lebanon, Libya, Morocco, Mauritania, Moldova, Nigeria, Oman, Uzbekistan, Pakistan, Philippines, Qatar, Syrian Arab Republic, Kyrgyzstan, Singapore, Tajikistan, Tunisia, Turkmenistan and Viet Nam, this restriction on the fixed and mobile, except aeronautical mobile, services is not applicable. (WRC-07)
- **5.482A** For sharing of the band 10.6-10.68 GHz between the Earth exploration-satellite (passive) service and the fixed and mobile, except aeronautical mobile, services, Resolution 751 (WRC-07) applies. (WRC-07)
- **5.483** *Additional allocation:* in Saudi Arabia, Armenia, Azerbaijan, Bahrain, Belarus, China, Colombia, Korea (Rep. of), Costa Rica, Egypt, the United Arab Emirates, Georgia, Iran (Islamic Republic of), Iraq, Israel, Jordan, Kazakhstan, Kuwait, Lebanon, Mongolia, Qatar, Kyrgyzstan, the Dem. People's Rep. of Korea, Tajikistan, Turkmenistan and Yemen, the band 10.68-10.7 GHz is also allocated to the fixed and mobile, except aeronautical mobile, services on a primary basis. Such use is limited to equipment in operation by 1 January 1985. (WRC-12)
- **5.484** In Region 1, the use of the band 10.7-11.7 GHz by the fixed-satellite service (Earth-to-space) is limited to feeder links for the broadcasting-satellite service.
- **5.484A** The use of the bands 10.95-11.2 GHz (space-to-Earth), 11.45-11.7 GHz (space-to-Earth), 11.7-12.2 GHz (space-to-Earth) in Region 2, 12.2-12.75 GHz (space-to-Earth) in Region 3, 12.5-12.75 GHz (space-to-Earth) in Region 1, 13.75-14.5 GHz (Earth-to-space), 17.8-18.6 GHz (space-to-Earth), 19.7-20.2 GHz (space-to-Earth), 27.5-28.6 GHz (Earth-to-space), 29.5-30 GHz (Earth-to-space) by a non-geostationary-satellite system in the fixed-satellite service is subject to application of the provisions of No. 9.12 for coordination with other non-geostationary-satellite systems in the fixed-satellite service shall not claim protection from geostationary-satellite networks in the fixed-satellite service operating in accordance with the Radio Regulations, irrespective of the dates of receipt by the Bureau of the complete coordination or notification information, as appropriate, for the non-geostationary-satellite systems in the fixed-satellite service and of the complete coordination or notification information, as appropriate, for the geostationary-satellite networks, and No. 5.43A does not apply. Non-geostationary-satellite systems in the fixed-satellite service in the above bands shall be operated in such a way that any unacceptable interference that may occur during their operation shall be rapidly eliminated.
- **5.485** In Region 2, in the band 11.7-12.2 GHz, transponders on space stations in the fixed-satellite service may be used additionally for transmissions in the broadcasting-satellite service, provided that such transmissions do not have a maximum e.i.r.p. greater than 53 dBW per television channel and do not cause greater interference or require more protection from interference than the coordinated fixed-satellite service frequency assignments. With respect to the space services, this band shall be used principally for the fixed-satellite service.
- **5.486** *Different category of service:* in Mexico and the United States, the allocation of the band 11.7-12.1 GHz to the fixed service is on a secondary basis (see No. 5.32).
- **5.487** In the band 11.7-12.5 GHz in Regions 1 and 3, the fixed, fixed-satellite, mobile, except aeronautical mobile, and broadcasting services, in accordance with their respective allocations, shall not cause harmful interference to, or claim protection from, broadcasting-satellite stations operating in accordance with the Regions 1 and 3 Plan in Appendix 30.
- **5.487A** *Additional allocation:* in Region 1, the band 11.7-12.5 GHz, in Region 2, the band 12.2-12.7 GHz and, in Region 3, the band 11.7-12.2 GHz, are also allocated to the fixed-satellite service (space-to-Earth) on a primary basis, limited to non-geostationary systems and subject to application of the provisions of No. 9.12 for coordination with other non-geostationary-satellite systems in the fixed-satellite service. Non-geostationary-satellite systems in the fixed-satellite service operating in accordance with the Radio Regulations, irrespective of the dates of receipt by the Bureau

- of the complete coordination or notification information, as appropriate, for the non-geostationary-satellite systems in the fixed-satellite service and of the complete coordination or notification information, as appropriate, for the geostationary-satellite networks, and No. 5.43A does not apply. Non-geostationary-satellite systems in the fixed-satellite service in the above bands shall be operated in such a way that any unacceptable interference that may occur during their operation shall be rapidly eliminated.
- **5.488** The use of the band 11.7-12.2 GHz by geostationary-satellite networks in the fixed-satellite service in Region 2 is subject to application of the provisions of No. 9.14 for coordination with stations of terrestrial services in Regions 1, 2 and 3. For the use of the band 12.2-12.7 GHz by the broadcasting-satellite service in Region 2, see Appendix 30.
- **5.489** Additional allocation: in Peru, the band 12.1-12.2 GHz is also allocated to the fixed service on a primary basis.
- **5.490** In Region 2, in the band 12.2-12.7 GHz, existing and future terrestrial radiocommunication services shall not cause harmful interference to the space services operating in conformity with the broadcasting-satellite Plan for Region 2 contained in Appendix 30.
- **5.492** Assignments to stations of the broadcasting-satellite service which are in conformity with the appropriate regional Plan or included in the Regions 1 and 3 List in Appendix 30 may also be used for transmissions in the fixed-satellite service (space-to-Earth), provided that such transmissions do not cause more interference, or require more protection from interference, than the broadcasting-satellite service transmissions operating in conformity with the Plan or the List, as appropriate.
- **5.493** The broadcasting-satellite service in the band 12.5-12.75 GHz in Region 3 is limited to a power flux-density not exceeding $-111 \, dB(W/(m^2 \cdot 27 \, MHz))$ for all conditions and for all methods of modulation at the edge of the service area.
- **5.494** *Additional allocation:* in Algeria, Angola, Saudi Arabia, Bahrain, Cameroon, the Central African Rep., Congo (Rep. of the), Côte d'Ivoire, Djibouti, Egypt, the United Arab Emirates, Eritrea, Ethiopia, Gabon, Ghana, Guinea, Iraq, Israel, Jordan, Kuwait, Lebanon, Libya, Madagascar, Mali, Morocco, Mongolia, Nigeria, Oman, Qatar, the Syrian Arab Republic, the Dem. Rep. of the Congo, Somalia, Sudan, South Sudan, Chad, Togo and Yemen, the band 12.5-12.75 GHz is also allocated to the fixed and mobile, except aeronautical mobile, services on a primary basis. (WRC-12)
- **5.495** *Additional allocation:* in France, Greece, Monaco, Montenegro, Uganda, Romania, Tanzania and Tunisia, the band 12.5-12.75 GHz is also allocated to the fixed and mobile, except aeronautical mobile, services on a secondary basis. (WRC-12)
- **5.496** Additional allocation: in Austria, Azerbaijan, Kyrgyzstan and Turkmenistan, the band 12.5-12.75 GHz is also allocated to the fixed service and the mobile, except aeronautical mobile, service on a primary basis. However, stations in these services shall not cause harmful interference to fixed-satellite service earth stations of countries in Region 1 other than those listed in this footnote. Coordination of these earth stations is not required with stations of the fixed and mobile services of the countries listed in this footnote. The power flux-density limit at the Earth's surface given in Table 21-4 of Article 21, for the fixed-satellite service shall apply on the territory of the countries listed in this footnote.
- **5.497** The use of the band 13.25-13.4 GHz by the aeronautical radionavigation service is limited to Doppler navigation aids.
- **5.498A** The Earth exploration-satellite (active) and space research (active) services operating in the band 13.25-13.4 GHz shall not cause harmful interference to, or constrain the use and development of, the aeronautical radionavigation service.
- **5.499** *Additional allocation:* in Bangladesh and India, the band 13.25-14 GHz is also allocated to the fixed service on a primary basis. In Pakistan, the band 13.25-13.75 GHz is allocated to the fixed service on a primary basis. (WRC-12)
- **5.500** Additional allocation: in Algeria, Angola, Saudi Arabia, Bahrain, Brunei Darussalam, Cameroon, Egypt, the United Arab Emirates, Gabon, Indonesia, Iran (Islamic Republic of), Iraq, Israel, Jordan, Kuwait, Lebanon, Madagascar, Malaysia, Mali, Morocco, Mauritania, Niger, Nigeria, Oman, Qatar, the Syrian Arab Republic,

Singapore, Sudan, South Sudan, Chad and Tunisia, the band 13.4-14 GHz is also allocated to the fixed and mobile services on a primary basis. In Pakistan, the band 13.4-13.75 GHz is also allocated to the fixed and mobile services on a primary basis. (WRC-12)

- **5.501** *Additional allocation:* in Azerbaijan, Hungary, Japan, Kyrgyzstan, Romania and Turkmenistan, the band 13.4-14 GHz is also allocated to the radionavigation service on a primary basis. (WRC-12)
- **5.501A** The allocation of the band 13.4-13.75 GHz to the space research service on a primary basis is limited to active spaceborne sensors. Other uses of the band by the space research service are on a secondary basis.
- **5.501B** In the band 13.4-13.75 GHz, the Earth exploration-satellite (active) and space research (active) services shall not cause harmful interference to, or constrain the use and development of, the radiolocation service.
- **5.502** In the band 13.75-14 GHz, an earth station of a geostationary fixed-satellite service network shall have a minimum antenna diameter of 1.2 m and an earth station of a non-geostationary fixed-satellite service system shall have a minimum antenna diameter of 4.5 m. In addition, the e.i.r.p., averaged over one second, radiated by a station in the radiolocation or radionavigation services shall not exceed 59 dBW for elevation angles above 2° and 65 dBW at lower angles. Before an administration brings into use an earth station in a geostationary-satellite network in the fixed-satellite service in this band with an antenna diameter smaller than 4.5 m, it shall ensure that the power flux-density produced by this earth station does not exceed:
- 115 dB(W/(m² · 10 MHz)) for more than 1% of the time produced at 36 m above sea level at the low water mark, as officially recognized by the coastal State;
- 115 dB(W/(m² · 10 MHz)) for more than 1% of the time produced 3 m above ground at the border of the territory of an administration deploying or planning to deploy land mobile radars in this band, unless prior agreement has been obtained.

For earth stations within the fixed-satellite service having an antenna diameter greater than or equal to 4.5 m, the e.i.r.p. of any emission should be at least 68 dBW and should not exceed 85 dBW.

- **5.503** In the band 13.75-14 GHz, geostationary space stations in the space research service for which information for advance publication has been received by the Bureau prior to 31 January 1992 shall operate on an equal basis with stations in the fixed-satellite service; after that date, new geostationary space stations in the space research service will operate on a secondary basis. Until those geostationary space stations in the space research service for which information for advance publication has been received by the Bureau prior to 31 January 1992 cease to operate in this band:
- in the band 13.77-13.78 GHz, the e.i.r.p. density of emissions from any earth station in the fixed-satellite service operating with a space station in geostationary-satellite orbit shall not exceed:
- i) 4.7D + 28 dB (W/40 kHz), where D is the fixed-satellite service earth station antenna diameter (m) for antenna diameters equal to or greater than 1.2 m and less than 4.5 m;
- ii) $49.2 + 20 \log (D/4.5) dB(W/40 kHz)$, where D is the fixed-satellite service earth station antenna diameter (m) for antenna diameters equal to or greater than 4.5 m and less than 31.9 m;
- iii) 66.2 dB(W/40 kHz) for any fixed-satellite service earth station for antenna diameters (m) equal to or greater than 31.9 m;
- iv) 56.2 dB(W/4 kHz) for narrow-band (less than 40 kHz of necessary bandwidth) fixed-satellite service earth station emissions from any fixed-satellite service earth station having an antenna diameter of 4.5 m or greater;
- the e.i.r.p. density of emissions from any earth station in the fixed-satellite service operating with a space station in non-geostationary-satellite orbit shall not exceed 51 dBW in the 6 MHz band from 13.772 to 13.778 GHz.

Automatic power control may be used to increase the e.i.r.p. density in these frequency ranges to compensate for rain attenuation, to the extent that the power flux-density at the fixed-satellite service space station does not exceed the value resulting from use by an earth station of an e.i.r.p. meeting the above limits in clear-sky conditions.

5.504 The use of the band 14-14.3 GHz by the radionavigation service shall be such as to provide sufficient protection to space stations of the fixed-satellite service.

- **5.504A** In the band 14-14.5 GHz, aircraft earth stations in the secondary aeronautical mobile-satellite service may also communicate with space stations in the fixed-satellite service. The provisions of Nos. 5.29, 5.30 and 5.31 apply.
- **5.504B** Aircraft earth stations operating in the aeronautical mobile-satellite service in the band 14-14.5 GHz shall comply with the provisions of Annex 1, Part C of Recommendation ITU-R M.1643, with respect to any radio astronomy station performing observations in the 14.47-14.5 GHz band located on the territory of Spain, France, India, Italy, the United Kingdom and South Africa.
- **5.504C** In the band 14-14.25 GHz, the power flux-density produced on the territory of the countries of Saudi Arabia, Botswana, Côte d'Ivoire, Egypt, Guinea, India, Iran (Islamic Republic of), Kuwait, Nigeria, Oman, the Syrian Arab Republic and Tunisia by any aircraft earth station in the aeronautical mobile-satellite service shall not exceed the limits given in Annex 1, Part B of Recommendation ITU-R M.1643, unless otherwise specifically agreed by the affected administration(s). The provisions of this footnote in no way derogate the obligations of the aeronautical mobile-satellite service to operate as a secondary service in accordance with No. 5.29. (WRC-12)
- **5.505** *Additional allocation:* in Algeria, Angola, Saudi Arabia, Bahrain, Botswana, Brunei Darussalam, Cameroon, China, Congo (Rep. of the), Korea (Rep. of), Djibouti, Egypt, the United Arab Emirates, Gabon, Guinea, India, Indonesia, Iran (Islamic Republic of), Iraq, Israel, Japan, Jordan, Kuwait, Lebanon, Malaysia, Mali, Morocco, Mauritania, Oman, the Philippines, Qatar, the Syrian Arab Republic, the Dem. People's Rep. of Korea, Singapore, Somalia, Sudan, South Sudan, Swaziland, Tanzania, Chad, Viet Nam and Yemen, the band 14-14.3 GHz is also allocated to the fixed service on a primary basis. (WRC-12)
- **5.506** The band 14-14.5 GHz may be used, within the fixed-satellite service (Earth-to-space), for feeder links for the broadcasting-satellite service, subject to coordination with other networks in the fixed-satellite service. Such use of feeder links is reserved for countries outside Europe.
- **5.506A** In the band 14-14.5 GHz, ship earth stations with an e.i.r.p. greater than 21 dBW shall operate under the same conditions as earth stations located on board vessels, as provided in Resolution 902 (WRC-03). This footnote shall not apply to ship earth stations for which the complete Appendix 4 information has been received by the Bureau prior to 5 July 2003.
- **5.506B** Earth stations located on board vessels communicating with space stations in the fixed-satellite service may operate in the frequency band 14-14.5 GHz without the need for prior agreement from Cyprus, Greece and Malta, within the minimum distance given in Resolution 902 (WRC-03) from these countries.
- **5.508** *Additional allocation:* in Germany, France, Italy, Libya, The Former Yugoslav Rep. of Macedonia and the United Kingdom, the band 14.25-14.3 GHz is also allocated to the fixed service on a primary basis. (WRC-12)
- **5.508A** In the band 14.25-14.3 GHz, the power flux-density produced on the territory of the countries of Saudi Arabia, Botswana, China, Côte d'Ivoire, Egypt, France, Guinea, India, Iran (Islamic Republic of), Italy, Kuwait, Nigeria, Oman, the Syrian Arab Republic, the United Kingdom and Tunisia by any aircraft earth station in the aeronautical mobile-satellite service shall not exceed the limits given in Annex 1, Part B of Recommendation ITU-R M.1643, unless otherwise specifically agreed by the affected administration(s). The provisions of this footnote in no way derogate the obligations of the aeronautical mobile-satellite service to operate as a secondary service in accordance with No. 5.29. (WRC-12)
- **5.509A** In the band 14.3-14.5 GHz, the power flux-density produced on the territory of the countries of Saudi Arabia, Botswana, Cameroon, China, Côte d'Ivoire, Egypt, France, Gabon, Guinea, India, Iran (Islamic Republic of), Italy, Kuwait, Morocco, Nigeria, Oman, the Syrian Arab Republic, the United Kingdom, Sri Lanka, Tunisia and Viet Nam by any aircraft earth station in the aeronautical mobile-satellite service shall not exceed the limits given in Annex 1, Part B of Recommendation ITU-R M.1643, unless otherwise specifically agreed by the affected administration(s). The provisions of this footnote in no way derogate the obligations of the aeronautical mobile-satellite service to operate as a secondary service in accordance with No. 5.29. (WRC-12)
- **5.510** The use of the band 14.5-14.8 GHz by the fixed-satellite service (Earth-to-space) is limited to feeder links for the broadcasting-satellite service. This use is reserved for countries outside Europe.
- **5.511** *Additional allocation:* in Saudi Arabia, Bahrain, Cameroon, Egypt, the United Arab Emirates, Guinea, Iran (Islamic Republic of), Iraq, Israel, Kuwait, Lebanon, Oman, Pakistan, Qatar, the Syrian Arab Republic and Somalia, the band 15.35-15.4 GHz is also allocated to the fixed and mobile services on a secondary basis. (WRC-12)

- **5.511A** The band 15.43-15.63 GHz is also allocated to the fixed-satellite service (space-to-Earth) on a primary basis. Use of the band 15.43-15.63 GHz by the fixed-satellite service (space-to-Earth and Earth-to-space) is limited to feeder links of non-geostationary systems in the mobile-satellite service, subject to coordination under No. 9.11A. The use of the frequency band 15.43-15.63 GHz by the fixed-satellite service (space-to-Earth) is limited to feeder links of non-geostationary systems in the mobile-satellite service for which advance publication information has been received by the Bureau prior to 2 June 2000. In the space-to-Earth direction, the minimum earth station elevation angle above and gain towards the local horizontal plane and the minimum coordination distances to protect an earth station from harmful interference shall be in accordance with Recommendation ITU-R S.1341. In order to protect the radio astronomy service in the band 15.35-15.4 GHz, the aggregate power flux-density radiated in the 15.35-15.4 GHz band by all the space stations within any feeder-link of a non-geostationary system in the mobile-satellite service (space-to-Earth) operating in the 15.43-15.63 GHz band shall not exceed the level of -156 dB(W/m²) in a 50 MHz bandwidth, into any radio astronomy observatory site for more than 2% of the time.
- **5.511C** Stations operating in the aeronautical radionavigation service shall limit the effective e.i.r.p. in accordance with Recommendation ITU-R S.1340. The minimum coordination distance required to protect the aeronautical radionavigation stations (No. 4.10 applies) from harmful interference from feeder-link earth stations and the maximum e.i.r.p. transmitted towards the local horizontal plane by a feeder-link earth station shall be in accordance with Recommendation ITU-R S.1340.
- **5.511D** Fixed-satellite service systems for which complete information for advance publication has been received by the Bureau by 21 November 1997 may operate in the bands 15.4-15.43 GHz and 15.63-15.7 GHz in the space-to-Earth direction and 15.63-15.65 GHz in the Earth-to-space direction. In the bands 15.4-15.43 GHz and 15.65-15.7 GHz, emissions from a non-geostationary space station shall not exceed the power flux-density limits at the Earth's surface of $-146 \, \text{dB}(\text{W}/(\text{m}^2 \cdot \text{MHz}))$ for any angle of arrival. In the band 15.63-15.65 GHz, where an administration plans emissions from a non-geostationary space station that exceed $-146 \, \text{dB}(\text{W}/(\text{m}^2 \cdot \text{MHz}))$ for any angle of arrival, it shall coordinate under No. 9.11A with the affected administrations. Stations in the fixed-satellite service operating in the band 15.63-15.65 GHz in the Earth-to-space direction shall not cause harmful interference to stations in the aeronautical radionavigation service (No. 4.10 applies).
- **5.511E** In the frequency band 15.4-15.7 GHz, stations operating in the radiolocation service shall not cause harmful interference to, or claim protection from, stations operating in the aeronautical radionavigation service. (WRC-12)
- **5.511F** In order to protect the radio astronomy service in the frequency band 15.35-15.4 GHz, radiolocation stations operating in the frequency band 15.4-15.7 GHz shall not exceed the power flux-density level of –156 dB(W/m²) in a 50 MHz bandwidth in the frequency band 15.35-15.4 GHz, at any radio astronomy observatory site for more than 2 per cent of the time. (WRC-12)
- **5.512** *Additional allocation:* in Algeria, Angola, Saudi Arabia, Austria, Bahrain, Bangladesh, Brunei Darussalam, Cameroon, Congo (Rep. of the), Costa Rica, Egypt, El Salvador, the United Arab Emirates, Eritrea, Finland, Guatemala, India, Indonesia, Iran (Islamic Republic of), Jordan, Kenya, Kuwait, Lebanon, Libya, Malaysia, Mali, Morocco, Mauritania, Montenegro, Nepal, Nicaragua, Niger, Oman, Pakistan, Qatar, Syrian Arab Republic, the Dem. Rep. of the Congo, Serbia, Singapore, Somalia, Sudan, South Sudan, Tanzania, Chad, Togo and Yemen, the band 15.7-17.3 GHz is also allocated to the fixed and mobile services on a primary basis. (WRC-12)
- **5.513** *Additional allocation:* in Israel, the band 15.7-17.3 GHz is also allocated to the fixed and mobile services on a primary basis. These services shall not claim protection from or cause harmful interference to services operating in accordance with the Table in countries other than those included in No. 5.512.
- **5.513A** Spaceborne active sensors operating in the band 17.2-17.3 GHz shall not cause harmful interference to, or constrain the development of, the radiolocation and other services allocated on a primary basis.
- **5.514** *Additional allocation:* in Algeria, Angola, Saudi Arabia, Bahrain, Bangladesh, Cameroon, El Salvador, the United Arab Emirates, Guatemala, India, Iran (Islamic Republic of), Iraq, Israel, Italy, Japan, Jordan, Kuwait, Libya, Lithuania, Nepal, Nicaragua, Nigeria, Oman, Uzbekistan, Pakistan, Qatar, Kyrgyzstan, Sudan and South Sudan, the band 17.3-17.7 GHz is also allocated to the fixed and mobile services on a secondary basis. The power limits given in Nos. 21.3 and 21.5 shall apply. (WRC-12)
- **5.515** In the band 17.3-17.8 GHz, sharing between the fixed-satellite service (Earth-to-space) and the broadcasting-satellite service shall also be in accordance with the provisions of § 1 of Annex 4 of Appendix 30A.

- **5.516** The use of the band 17.3-18.1 GHz by geostationary-satellite systems in the fixed-satellite service (Earth-to-space) is limited to feeder links for the broadcasting-satellite service. The use of the band 17.3-17.8 GHz in Region 2 by systems in the fixed-satellite service (Earth-to-space) is limited to geostationary satellites. For the use of the band 17.3-17.8 GHz in Region 2 by feeder links for the broadcasting-satellite service in the band 12.2-12.7 GHz, see Article 11. The use of the bands 17.3-18.1 GHz (Earth-to-space) in Regions 1 and 3 and 17.8-18.1 GHz (Earth-to-space) in Region 2 by non-geostationary-satellite systems in the fixed-satellite service is subject to application of the provisions of No. 9.12 for coordination with other non-geostationary-satellite systems in the fixed-satellite service. Non-geostationary-satellite systems in the fixed-satellite service shall not claim protection from geostationary-satellite networks in the fixed-satellite service operating in accordance with the Radio Regulations, irrespective of the dates of receipt by the Bureau of the complete coordination or notification information, as appropriate, for the non-geostationary-satellite systems in the fixed-satellite service and of the complete coordination or notification information, as appropriate, for the geostationary-satellite networks, and No. 5.43A does not apply. Non-geostationary-satellite systems in the fixed-satellite service in the above bands shall be operated in such a way that any unacceptable interference that may occur during their operation shall be rapidly eliminated.
- **5.516A** In the band 17.3-17.7 GHz, earth stations of the fixed-satellite service (space-to-Earth) in Region 1 shall not claim protection from the broadcasting-satellite service feeder-link earth stations operating under Appendix 30A, nor put any limitations or restrictions on the locations of the broadcasting-satellite service feeder-link earth stations anywhere within the service area of the feeder link.
- **5.516B** The following bands are identified for use by high-density applications in the fixed-satellite service:

```
17.3-17.7 GHz (space-to-Earth) in Region 1, 18.3-19.3 GHz (space-to-Earth) in Region 2, 19.7-20.2 GHz (space-to-Earth) in all Regions,
```

39.5-40 GHz (space-to-Earth) in Region 1,

40-40.5 GHz (space-to-Earth) in all Regions,

40.5-42 GHz (space-to-Earth) in Region 2,

47.5-47.9 GHz (space-to-Earth) in Region 1,

48.2-48.54 GHz (space-to-Earth) in Region 1,

49.44-50.2 GHz (space-to-Earth) in Region 1, and

27.5-27.82 GHz (Earth-to-space) in Region 1,

28.35-28.45 GHz (Earth-to-space) in Region 2,

28.45-28.94 GHz (Earth-to-space) in all Regions,

28.94-29.1 GHz (Earth-to-space) in Region 2 and 3,

29.25-29.46 GHz (Earth-to-space) in Region 2,

29.46-30 GHz (Earth-to-space) in all Regions,

48.2-50.2 GHz (Earth-to-space) in Region 2.

This identification does not preclude the use of these bands by other fixed-satellite service applications or by other services to which these bands are allocated on a co-primary basis and does not establish priority in these Radio Regulations among users of the bands. Administrations should take this into account when considering regulatory provisions in relation to these bands. See Resolution 143 (Rev.WRC-07). (FCC)

- **5.517** In Region 2, use of the fixed-satellite (space-to-Earth) service in the band 17.7-17.8 GHz shall not cause harmful interference to nor claim protection from assignments in the broadcasting-satellite service operating in conformity with the Radio Regulations. (WRC-07)
- **5.519** *Additional allocation:* the bands 18-18.3 GHz in Region 2 and 18.1-18.4 GHz in Regions 1 and 3 are also allocated to the meteorological-satellite service (space-to-Earth) on a primary basis. Their use is limited to geostationary satellites. (WRC-07)
- **5.520** The use of the band 18.1-18.4 GHz by the fixed-satellite service (Earth-to-space) is limited to feeder links of geostationary-satellite systems in the broadcasting-satellite service.

- **5.521** *Alternative allocation:* in Germany, Denmark, the United Arab Emirates and Greece, the band 18.1-18.4 GHz is allocated to the fixed, fixed-satellite (space-to-Earth) and mobile services on a primary basis (see No. 5.33). The provisions of No. 5.519 also apply.
- **5.522A** The emissions of the fixed service and the fixed-satellite service in the band 18.6-18.8 GHz are limited to the values given in Nos. 21.5A and 21.16.2, respectively.
- **5.522B** The use of the band 18.6-18.8 GHz by the fixed-satellite service is limited to geostationary systems and systems with an orbit of apogee greater than 20000 km.
- **5.522C** In the band 18.6-18.8 GHz, in Algeria, Saudi Arabia, Bahrain, Egypt, the United Arab Emirates, Jordan, Lebanon, Libya, Morocco, Oman, Qatar, the Syrian Arab Republic, Tunisia and Yemen, fixed-service systems in operation at the date of entry into force of the Final Acts of WRC-2000 are not subject to the limits of No. 21.5A.
- **5.523A** The use of the bands 18.8-19.3 GHz (space-to-Earth) and 28.6-29.1 GHz (Earth-to-space) by geostationary and non-geostationary fixed-satellite service networks is subject to the application of the provisions of No. 9.11A and No. 22.2 does not apply. Administrations having geostationary-satellite networks under coordination prior to 18 November 1995 shall cooperate to the maximum extent possible to coordinate pursuant to No. 9.11A with non-geostationary-satellite networks for which notification information has been received by the Bureau prior to that date, with a view to reaching results acceptable to all the parties concerned. Non-geostationary-satellite networks shall not cause unacceptable interference to geostationary fixed-satellite service networks for which complete Appendix 4 notification information is considered as having been received by the Bureau prior to 18 November 1995.
- **5.523B** The use of the band 19.3-19.6 GHz (Earth-to-space) by the fixed-satellite service is limited to feeder links for non-geostationary-satellite systems in the mobile-satellite service. Such use is subject to the application of the provisions of No. 9.11A, and No. 22.2 does not apply.
- **5.523C** No. 22.2 shall continue to apply in the bands 19.3-19.6 GHz and 29.1-29.4 GHz, between feeder links of non-geostationary mobile-satellite service networks and those fixed-satellite service networks for which complete Appendix 4 coordination information, or notification information, is considered as having been received by the Bureau prior to 18 November 1995.
- **5.523D** The use of the band 19.3-19.7 GHz (space-to-Earth) by geostationary fixed-satellite service systems and by feeder links for non-geostationary-satellite systems in the mobile-satellite service is subject to the application of the provisions of No. 9.11A, but not subject to the provisions of No. 22.2. The use of this band for other non-geostationary fixed-satellite service systems, or for the cases indicated in Nos. 5.523C and 5.523E, is not subject to the provisions of No. 9.11A and shall continue to be subject to Articles 9 (except No. 9.11A) and 11 procedures, and to the provisions of No. 22.2.
- **5.523E** No. 22.2 shall continue to apply in the bands 19.6-19.7 GHz and 29.4-29.5 GHz, between feeder links of non-geostationary mobile-satellite service networks and those fixed-satellite service networks for which complete Appendix 4 coordination information, or notification information, is considered as having been received by the Bureau by 21 November 1997.
- **5.524** *Additional allocation:* in Afghanistan, Algeria, Angola, Saudi Arabia, Bahrain, Brunei Darussalam, Cameroon, China, Congo (Rep. of the), Costa Rica, Egypt, the United Arab Emirates, Gabon, Guatemala, Guinea, India, Iran (Islamic Republic of), Iraq, Israel, Japan, Jordan, Kuwait, Lebanon, Malaysia, Mali, Morocco, Mauritania, Nepal, Nigeria, Oman, Pakistan, the Philippines, Qatar, the Syrian Arab Republic, the Dem. Rep. of the Congo, the Dem. People's Rep. of Korea, Singapore, Somalia, Sudan, South Sudan, Tanzania, Chad, Togo and Tunisia, the band 19.7-21.2 GHz is also allocated to the fixed and mobile services on a primary basis. This additional use shall not impose any limitation on the power flux-density of space stations in the fixed-satellite service in the band 19.7-21.2 GHz and of space stations in the mobile-satellite service in the band 19.7-20.2 GHz where the allocation to the mobile-satellite service is on a primary basis in the latter band. (WRC-12)
- **5.525** In order to facilitate interregional coordination between networks in the mobile-satellite and fixed-satellite services, carriers in the mobile-satellite service that are most susceptible to interference shall, to the extent practicable, be located in the higher parts of the bands 19.7-20.2 GHz and 29.5-30 GHz.

- **5.526** In the bands 19.7-20.2 GHz and 29.5-30 GHz in Region 2, and in the bands 20.1-20.2 GHz and 29.9-30 GHz in Regions 1 and 3, networks which are both in the fixed-satellite service and in the mobile-satellite service may include links between earth stations at specified or unspecified points or while in motion, through one or more satellites for point-to-point and point-to-multipoint communications.
- **5.527** In the bands 19.7-20.2 GHz and 29.5-30 GHz, the provisions of No. 4.10 do not apply with respect to the mobile-satellite service.
- **5.528** The allocation to the mobile-satellite service is intended for use by networks which use narrow spot-beam antennas and other advanced technology at the space stations. Administrations operating systems in the mobile-satellite service in the band 19.7-20.1 GHz in Region 2 and in the band 20.1-20.2 GHz shall take all practicable steps to ensure the continued availability of these bands for administrations operating fixed and mobile systems in accordance with the provisions of No. 5.524.
- **5.529** The use of the bands 19.7-20.1 GHz and 29.5-29.9 GHz by the mobile-satellite service in Region 2 is limited to satellite networks which are both in the fixed-satellite service and in the mobile-satellite service as described in No. 5.526.
- **5.530A** Unless otherwise agreed between the administrations concerned, any station in the fixed or mobile services of an administration shall not produce a power flux-density in excess of -120.4 dB(W/(m $^2 \cdot$ MHz)) at 3 m above the ground of any point of the territory of any other administration in Regions 1 and 3 for more than 20% of the time. In conducting the calculations, administrations should use the most recent version of Recommendation ITU-R P.452 (see Recommendation ITU-R BO.1898). (WRC-12)
- **5.530B** In the band 21.4-22 GHz, in order to facilitate the development of the broadcasting-satellite service, administrations in Regions 1 and 3 are encouraged not to deploy stations in the mobile service and are encouraged to limit the deployment of stations in the fixed service to point-to-point links. (WRC-12)
- **5.530C** The use of the band 21.4-22 GHz is subject to the provisions of Resolution 755 (WRC-12). (WRC-12)
- **5.530D** See Resolution 555 (WRC-12). (WRC-12)
- **5.531** Additional allocation: in Japan, the band 21.4-22 GHz is also allocated to the broadcasting service on a primary basis.
- **5.532** The use of the band 22.21-22.5 GHz by the Earth exploration-satellite (passive) and space research (passive) services shall not impose constraints upon the fixed and mobile, except aeronautical mobile, services.
- **5.532A** The location of earth stations in the space research service shall maintain a separation distance of at least 54 km from the respective border(s) of neighbouring countries to protect the existing and future deployment of fixed and mobile services unless a shorter distance is otherwise agreed between the corresponding administrations. Nos. 9.17 and 9.18 do not apply. (WRC-12)
- **5.532B** Use of the band 24.65-25.25 GHz in Region 1 and the band 24.65-24.75 GHz in Region 3 by the fixed-satellite service (Earth-to-space) is limited to earth stations using a minimum antenna diameter of 4.5 m. (WRC-12)
- **5.533** The inter-satellite service shall not claim protection from harmful interference from airport surface detection equipment stations of the radionavigation service.
- **5.535** In the band 24.75-25.25 GHz, feeder links to stations of the broadcasting-satellite service shall have priority over other uses in the fixed-satellite service (Earth-to-space). Such other uses shall protect and shall not claim protection from existing and future operating feeder-link networks to such broadcasting satellite stations.
- **5.535A** The use of the band 29.1-29.5 GHz (Earth-to-space) by the fixed-satellite service is limited to geostationary-satellite systems and feeder links to non-geostationary-satellite systems in the mobile-satellite service. Such use is subject to the application of the provisions of No. 9.11A, but not subject to the provisions of No. 22.2, except as indicated in Nos. 5.523C and 5.523E where such use is not subject to the provisions of No. 9.11A and shall continue to be subject to Articles 9 (except No. 9.11A) and 11 procedures, and to the provisions of No. 22.2.
- **5.536** Use of the 25.25-27.5 GHz band by the inter-satellite service is limited to space research and Earth exploration-satellite applications, and also transmissions of data originating from industrial and medical activities in space.

- **5.536A** Administrations operating earth stations in the Earth exploration-satellite service or the space research service shall not claim protection from stations in the fixed and mobile services operated by other administrations. In addition, earth stations in the Earth exploration-satellite service or in the space research service should be operated taking into account the most recent version of Recommendation ITU-R SA.1862. (WRC-12)
- **5.536B** In Saudi Arabia, Austria, Belgium, Brazil, Bulgaria, China, Korea (Rep. of), Denmark, Egypt, United Arab Emirates, Estonia, Finland, Hungary, India, Iran (Islamic Republic of), Ireland, Israel, Italy, Jordan, Kenya, Kuwait, Lebanon, Libya, Liechtenstein, Lithuania, Moldova, Norway, Oman, Uganda, Pakistan, the Philippines, Poland, Portugal, the Syrian Arab Republic, Dem. People's Rep. of Korea, Slovakia, the Czech Rep., Romania, the United Kingdom, Singapore, Sweden, Switzerland, Tanzania, Turkey, Viet Nam and Zimbabwe, earth stations operating in the Earth exploration-satellite service in the band 25.5-27 GHz shall not claim protection from, or constrain the use and deployment of, stations of the fixed and mobile services. (WRC-12)
- **5.536C** In Algeria, Saudi Arabia, Bahrain, Botswana, Brazil, Cameroon, Comoros, Cuba, Djibouti, Egypt, United Arab Emirates, Estonia, Finland, Iran (Islamic Republic of), Israel, Jordan, Kenya, Kuwait, Lithuania, Malaysia, Morocco, Nigeria, Oman, Qatar, Syrian Arab Republic, Somalia, Sudan, South Sudan, Tanzania, Tunisia, Uruguay, Zambia and Zimbabwe, earth stations operating in the space research service in the band 25.5-27 GHz shall not claim protection from, or constrain the use and deployment of, stations of the fixed and mobile services. (WRC-12)
- **5.537** Space services using non-geostationary satellites operating in the inter-satellite service in the band 27-27.5 GHz are exempt from the provisions of No. 22.2.
- **5.537A** In Bhutan, Cameroon, Korea (Rep. of), the Russian Federation, India, Indonesia, Iran (Islamic Republic of), Iraq, Japan, Kazakhstan, Malaysia, Maldives, Mongolia, Myanmar, Uzbekistan, Pakistan, the Philippines, Kyrgyzstan, the Dem. People's Rep. of Korea, Sudan, Sri Lanka, Thailand and Viet Nam, the allocation to the fixed service in the band 27.9-28.2 GHz may also be used by high altitude platform stations (HAPS) within the territory of these countries. Such use of 300 MHz of the fixed-service allocation by HAPS in the above countries is further limited to operation in the HAPS-to-ground direction and shall not cause harmful interference to, nor claim protection from, other types of fixed-service systems or other co-primary services. Furthermore, the development of these other services shall not be constrained by HAPS. See Resolution 145 (Rev.WRC-12). (WRC-12)
- **5.538** *Additional allocation:* the bands 27.500-27.501 GHz and 29.999-30.000 GHz are also allocated to the fixed-satellite service (space-to-Earth) on a primary basis for the beacon transmissions intended for up-link power control. Such space-to-Earth transmissions shall not exceed an equivalent isotropically radiated power (e.i.r.p.) of +10 dBW in the direction of adjacent satellites on the geostationary-satellite orbit. (WRC-07)
- **5.539** The band 27.5-30 GHz may be used by the fixed-satellite service (Earth-to-space) for the provision of feeder links for the broadcasting-satellite service.
- **5.540** *Additional allocation:* the band 27.501-29.999 GHz is also allocated to the fixed-satellite service (space-to-Earth) on a secondary basis for beacon transmissions intended for up-link power control.
- **5.541** In the band 28.5-30 GHz, the earth exploration-satellite service is limited to the transfer of data between stations and not to the primary collection of information by means of active or passive sensors.
- **5.541A** Feeder links of non-geostationary networks in the mobile-satellite service and geostationary networks in the fixed-satellite service operating in the band 29.1-29.5 GHz (Earth-to-space) shall employ uplink adaptive power control or other methods of fade compensation, such that the earth station transmissions shall be conducted at the power level required to meet the desired link performance while reducing the level of mutual interference between both networks. These methods shall apply to networks for which Appendix 4 coordination information is considered as having been received by the Bureau after 17 May 1996 and until they are changed by a future competent world radiocommunication conference. Administrations submitting Appendix 4 information for coordination before this date are encouraged to utilize these techniques to the extent practicable.
- **5.542** *Additional allocation:* in Algeria, Saudi Arabia, Bahrain, Brunei Darussalam, Cameroon, China, Congo (Rep. of the), Egypt, the United Arab Emirates, Eritrea, Ethiopia, Guinea, India, Iran (Islamic Republic of), Iraq, Japan, Jordan, Kuwait, Lebanon, Malaysia, Mali, Morocco, Mauritania, Nepal, Oman, Pakistan, Philippines, Qatar, the Syrian Arab Republic, the Dem. People's Rep. of Korea, Somalia, Sudan, South Sudan, Sri Lanka and Chad, the band 29.5-31 GHz is also allocated to the fixed and mobile services on a secondary basis. The power limits specified in Nos. 21.3 and 21.5 shall apply. (WRC-12)

- **5.543** The band 29.95-30 GHz may be used for space-to-space links in the Earth exploration-satellite service for telemetry, tracking, and control purposes, on a secondary basis.
- **5.543A** In Bhutan, Cameroon, Korea (Rep. of), the Russian Federation, India, Indonesia, Iran (Islamic Republic of), Iraq, Japan, Kazakhstan, Malaysia, Maldives, Mongolia, Myanmar, Uzbekistan, Pakistan, the Philippines, Kyrgyzstan, the Dem. People's Rep. of Korea, Sudan, Sri Lanka, Thailand and Viet Nam, the allocation to the fixed service in the band 31-31.3 GHz may also be used by systems using high altitude platform stations (HAPS) in the ground-to-HAPS direction. The use of the band 31-31.3 GHz by systems using HAPS is limited to the territory of the countries listed above and shall not cause harmful interference to, nor claim protection from, other types of fixed-service systems, systems in the mobile service and systems operated under No. 5.545. Furthermore, the development of these services shall not be constrained by HAPS. Systems using HAPS in the band 31-31.3 GHz shall not cause harmful interference to the radio astronomy service having a primary allocation in the band 31.3-31.8 GHz, taking into account the protection criterion as given in Recommendation ITU-R RA.769. In order to ensure the protection of satellite passive services, the level of unwanted power density into a HAPS ground station antenna in the band 31.3-31.8 GHz shall be limited to −106 dB(W/MHz) under clear-sky conditions, and may be increased up to −100 dB(W/MHz) under rainy conditions to mitigate fading due to rain, provided the effective impact on the passive satellite does not exceed the impact under clear-sky conditions. See Resolution 145 (Rev.WRC-12). (WRC-12)
- **5.544** In the band 31-31.3 GHz the power flux-density limits specified in Article 21, Table 21-4 shall apply to the space research service.
- **5.545** *Different category of service:* in Armenia, Georgia, Kyrgyzstan, Tajikistan and Turkmenistan, the allocation of the band 31-31.3 GHz to the space research service is on a primary basis (see No. 5.33). (WRC-12)
- **5.546** *Different category of service:* in Saudi Arabia, Armenia, Azerbaijan, Belarus, Egypt, the United Arab Emirates, Spain, Estonia, the Russian Federation, Georgia, Hungary, Iran (Islamic Republic of), Israel, Jordan, Lebanon, Moldova, Mongolia, Oman, Uzbekistan, Poland, the Syrian Arab Republic, Kyrgyzstan, Romania, the United Kingdom, South Africa, Tajikistan, Turkmenistan and Turkey, the allocation of the band 31.5-31.8 GHz to the fixed and mobile, except aeronautical mobile, services is on a primary basis (see No. 5.33). (WRC-12)
- **5.547** The bands 31.8-33.4 GHz, 37-40 GHz, 40.5-43.5 GHz, 51.4-52.6 GHz, 55.78-59 GHz and 64-66 GHz are available for high-density applications in the fixed service (see Resolution 75 (WRC-12)). Administrations should take this into account when considering regulatory provisions in relation to these bands. Because of the potential deployment of high-density applications in the fixed-satellite service in the bands 39.5-40 GHz and 40.5-42 GHz (see No. 5.516B), administrations should further take into account potential constraints to high-density applications in the fixed service, as appropriate. (FCC)
- **5.547A** Administrations should take practical measures to minimize the potential interference between stations in the fixed service and airborne stations in the radionavigation service in the 31.8-33.4 GHz band, taking into account the operational needs of the airborne radar systems.
- **5.547B** Alternative allocation: in the United States, the band 31.8-32 GHz is allocated to the radionavigation and space research (deep space) (space-to-Earth) services on a primary basis.
- **5.547C** *Alternative allocation:* in the United States, the band 32-32.3 GHz is allocated to the radionavigation and space research (deep space) (space-to-Earth) services on a primary basis.
- **5.547D** *Alternative allocation:* in the United States, the band 32.3-33 GHz is allocated to the inter-satellite and radionavigation services on a primary basis.
- **5.547E** Alternative allocation: in the United States, the band 33-33.4 GHz is allocated to the radionavigation service on a primary basis.
- **5.548** In designing systems for the inter-satellite service in the band 32.3-33 GHz, for the radionavigation service in the band 32-33 GHz, and for the space research service (deep space) in the band 31.8-32.3 GHz, administrations shall take all necessary measures to prevent harmful interference between these services, bearing in mind the safety aspects of the radionavigation service (see Recommendation 707).
- **5.549** *Additional allocation:* in Saudi Arabia, Bahrain, Bangladesh, Egypt, the United Arab Emirates, Gabon, Indonesia, Iran (Islamic Republic of), Iraq, Israel, Jordan, Kuwait, Lebanon, Libya, Malaysia, Mali, Morocco, Mauritania, Nepal, Nigeria, Oman, Pakistan, the Philippines, Qatar, the Syrian Arab Republic, the Dem. Rep. of the

Congo, Singapore, Somalia, Sudan, South Sudan, Sri Lanka, Togo, Tunisia and Yemen, the band 33.4-36 GHz is also allocated to the fixed and mobile services on a primary basis. (WRC-12)

- **5.549A** In the band 35.5-36.0 GHz, the mean power flux-density at the Earth's surface, generated by any spaceborne sensor in the Earth exploration-satellite service (active) or space research service (active), for any angle greater than 0.8° from the beam centre shall not exceed -73.3 dB(W/m²) in this band.
- **5.550** *Different category of service:* in Armenia, Azerbaijan, Belarus, the Russian Federation, Georgia, Kyrgyzstan, Tajikistan and Turkmenistan, the allocation of the band 34.7-35.2 GHz to the space research service is on a primary basis (see No. 5.33). (WRC-12)
- **5.550A** For sharing of the band 36-37 GHz between the Earth exploration-satellite (passive) service and the fixed and mobile services, Resolution 752 (WRC-07) shall apply. (WRC-07)
- **5.551F** *Different category of service:* in Japan, the allocation of the band 41.5-42.5 GHz to the mobile service is on a primary basis (see No. 5.33).
- **5.551H** The equivalent power flux-density (epfd) produced in the band 42.5-43.5 GHz by all space stations in any non-geostationary-satellite system in the fixed-satellite service (space-to-Earth), or in the broadcasting-satellite service operating in the 42-42.5 GHz band, shall not exceed the following values at the site of any radio astronomy station for more than 2% of the time:
- $-230~dB(W/m^2)$ in 1 GHz and $-246~dB(W/m^2)$ in any 500 kHz of the 42.5-43.5 GHz band at the site of any radio astronomy station registered as a single-dish telescope; and
- −209 dB(W/m²) in any 500 kHz of the 42.5-43.5 GHz band at the site of any radio astronomy station registered as a very long baseline interferometry station.

These epfd values shall be evaluated using the methodology given in Recommendation ITU-R S.1586-1 and the reference antenna pattern and the maximum gain of an antenna in the radio astronomy service given in Recommendation ITU-R RA.1631 and shall apply over the whole sky and for elevation angles higher than the minimum operating angle θ_{min} of the radiotelescope (for which a default value of 5° should be adopted in the absence of notified information).

These values shall apply at any radio astronomy station that either:

- was in operation prior to 5 July 2003 and has been notified to the Bureau before 4 January 2004; or
- was notified before the date of receipt of the complete Appendix 4 information for coordination or notification, as appropriate, for the space station to which the limits apply.

Other radio astronomy stations notified after these dates may seek an agreement with administrations that have authorized the space stations. In Region 2, Resolution 743 (WRC-03) shall apply. The limits in this footnote may be exceeded at the site of a radio astronomy station of any country whose administration so agreed. (WRC-07)

- **5.551I** The power flux-density in the band 42.5-43.5 GHz produced by any geostationary space station in the fixed-satellite service (space-to-Earth), or the broadcasting-satellite service operating in the 42-42.5 GHz band, shall not exceed the following values at the site of any radio astronomy station:
- $-137 \text{ dB}(\text{W/m}^2)$ in 1 GHz and $-153 \text{ dB}(\text{W/m}^2)$ in any 500 kHz of the 42.5-43.5 GHz band at the site of any radio astronomy station registered as a single-dish telescope; and
- $-116 \text{ dB}(\text{W/m}^2)$ in any 500 kHz of the 42.5-43.5 GHz band at the site of any radio astronomy station registered as a very long baseline interferometry station.

These values shall apply at the site of any radio astronomy station that either:

- was in operation prior to 5 July 2003 and has been notified to the Bureau before 4 January 2004; or
- was notified before the date of receipt of the complete Appendix 4 information for coordination or notification,
 as appropriate, for the space station to which the limits apply.

Other radio astronomy stations notified after these dates may seek an agreement with administrations that have authorized the space stations. In Region 2, Resolution 743 (WRC-03) shall apply. The limits in this footnote may be exceeded at the site of a radio astronomy station of any country whose administration so agreed.

- **5.552** The allocation of the spectrum for the fixed-satellite service in the bands 42.5-43.5 GHz and 47.2-50.2 GHz for Earth-to-space transmission is greater than that in the band 37.5-39.5 GHz for space-to-Earth transmission in order to accommodate feeder links to broadcasting satellites. Administrations are urged to take all practicable steps to reserve the band 47.2-49.2 GHz for feeder links for the broadcasting-satellite service operating in the band 40.5-42.5 GHz.
- **5.552A** The allocation to the fixed service in the bands 47.2-47.5 GHz and 47.9-48.2 GHz is designated for use by high altitude platform stations. The use of the bands 47.2-47.5 GHz and 47.9-48.2 GHz is subject to the provisions of Resolution 122 (Rev.WRC-07). (WRC-07)
- **5.553** In the bands 43.5-47 GHz and 66-71 GHz, stations in the land mobile service may be operated subject to not causing harmful interference to the space radiocommunication services to which these bands are allocated (see No. 5.43).
- **5.554** In the bands 43.5-47 GHz, 66-71 GHz, 95-100 GHz, 123-130 GHz, 191.8-200 GHz and 252-265 GHz, satellite links connecting land stations at specified fixed points are also authorized when used in conjunction with the mobile-satellite service or the radionavigation-satellite service.
- **5.554A** The use of the bands 47.5-47.9 GHz, 48.2-48.54 GHz and 49.44-50.2 GHz by the fixed-satellite service (space-to-Earth) is limited to geostationary satellites.
- **5.555** *Additional allocation:* the band 48.94-49.04 GHz is also allocated to the radio astronomy service on a primary basis.
- **5.555B** The power flux-density in the band 48.94-49.04 GHz produced by any geostationary space station in the fixed-satellite service (space-to-Earth) operating in the bands 48.2-48.54 GHz and 49.44-50.2 GHz shall not exceed –151.8 dB(W/m²) in any 500 kHz band at the site of any radio astronomy station.
- **5.556** In the bands 51.4-54.25 GHz, 58.2-59 GHz and 64-65 GHz, radio astronomy observations may be carried out under national arrangements.
- **5.556A** Use of the bands 54.25-56.9 GHz, 57-58.2 GHz and 59-59.3 GHz by the inter-satellite service is limited to satellites in the geostationary-satellite orbit. The single-entry power flux-density at all altitudes from 0 km to 1000 km above the Earth's surface produced by a station in the inter-satellite service, for all conditions and for all methods of modulation, shall not exceed -147 dB(W/(m² · 100 MHz)) for all angles of arrival.
- **5.556B** Additional allocation: in Japan, the band 54.25-55.78 GHz is also allocated to the mobile service on a primary basis for low-density use.
- **5.557** *Additional allocation:* in Japan, the band 55.78-58.2 GHz is also allocated to the radiolocation service on a primary basis.
- **5.557A** In the band 55.78-56.26 GHz, in order to protect stations in the Earth exploration-satellite service (passive), the maximum power density delivered by a transmitter to the antenna of a fixed service station is limited to $-26 \, \mathrm{dB(W/MHz)}$.
- **5.558** In the bands 55.78-58.2 GHz, 59-64 GHz, 66-71 GHz, 122.25-123 GHz, 130-134 GHz, 167-174.8 GHz and 191.8-200 GHz, stations in the aeronautical mobile service may be operated subject to not causing harmful interference to the inter-satellite service (see No. 5.43).
- **5.558A** Use of the band 56.9-57 GHz by inter-satellite systems is limited to links between satellites in geostationary-satellite orbit and to transmissions from non-geostationary satellites in high-Earth orbit to those in low-Earth orbit. For links between satellites in the geostationary-satellite orbit, the single entry power flux-density at all altitudes from 0 km to 1000 km above the Earth's surface, for all conditions and for all methods of modulation, shall not exceed $-147 \text{ dB}(\text{W}/(\text{m}^2 \cdot 100 \text{ MHz}))$ for all angles of arrival.
- **5.559** In the band 59-64 GHz, airborne radars in the radiolocation service may be operated subject to not causing harmful interference to the inter-satellite service (see No. 5.43).
- **5.559B** The use of the frequency band 77.5-78 GHz by the radiolocation service shall be limited to short-range radar for ground-based applications, including automotive radars. The technical characteristics of these radars are provided in the most recent version of Recommendation ITU-R M.2057. The provisions of No. 4.10 do not apply. (WRC-15)

- **5.560** In the band 78-79 GHz radars located on space stations may be operated on a primary basis in the Earth exploration-satellite service and in the space research service.
- **5.561** In the band 74-76 GHz, stations in the fixed, mobile and broadcasting services shall not cause harmful interference to stations of the fixed-satellite service or stations of the broadcasting-satellite service operating in accordance with the decisions of the appropriate frequency assignment planning conference for the broadcasting-satellite service.
- **5.561A** The 81-81.5 GHz band is also allocated to the amateur and amateur-satellite services on a secondary basis.
- **5.561B** In Japan, use of the band 84-86 GHz, by the fixed-satellite service (Earth-to-space) is limited to feeder links in the broadcasting-satellite service using the geostationary-satellite orbit.
- **5.562** The use of the band 94-94.1 GHz by the Earth exploration-satellite (active) and space research (active) services is limited to spaceborne cloud radars.
- **5.562A** In the bands 94-94.1 GHz and 130-134 GHz, transmissions from space stations of the Earth exploration-satellite service (active) that are directed into the main beam of a radio astronomy antenna have the potential to damage some radio astronomy receivers. Space agencies operating the transmitters and the radio astronomy stations concerned should mutually plan their operations so as to avoid such occurrences to the maximum extent possible.
- **5.562B** In the bands 105-109.5 GHz, 111.8-114.25 GHz, 155.5-158.5 GHz and 217-226 GHz, the use of this allocation is limited to space-based radio astronomy only.
- **5.562C** Use of the band 116-122.25 GHz by the inter-satellite service is limited to satellites in the geostationary-satellite orbit. The single-entry power flux-density produced by a station in the inter-satellite service, for all conditions and for all methods of modulation, at all altitudes from 0 km to 1000 km above the Earth's surface and in the vicinity of all geostationary orbital positions occupied by passive sensors, shall not exceed $-148~\mathrm{dB(W/(m^2 \cdot MHz))}$ for all angles of arrival.
- **5.562D** *Additional allocation:* In Korea (Rep. of), the bands 128-130 GHz, 171-171.6 GHz, 172.2-172.8 GHz and 173.3-174 GHz are also allocated to the radio astronomy service on a primary basis until 2015.
- **5.562E** The allocation to the Earth exploration-satellite service (active) is limited to the band 133.5-134 GHz.
- **5.562F** In the band 155.5-158.5 GHz, the allocation to the Earth exploration-satellite (passive) and space research (passive) services shall terminate on 1 January 2018.
- **5.562G** The date of entry into force of the allocation to the fixed and mobile services in the band 155.5-158.5 GHz shall be 1 January 2018.
- **5.562H** Use of the bands 174.8-182 GHz and 185-190 GHz by the inter-satellite service is limited to satellites in the geostationary-satellite orbit. The single-entry power flux-density produced by a station in the inter-satellite service, for all conditions and for all methods of modulation, at all altitudes from 0 to 1000 km above the Earth's surface and in the vicinity of all geostationary orbital positions occupied by passive sensors, shall not exceed -144 dB(W/(m² · MHz)) for all angles of arrival.
- **5.563A** In the bands 200-209 GHz, 235-238 GHz, 250-252 GHz and 265-275 GHz, ground-based passive atmospheric sensing is carried out to monitor atmospheric constituents.
- **5.563B** The band 237.9-238 GHz is also allocated to the Earth exploration-satellite service (active) and the space research service (active) for spaceborne cloud radars only.
- **5.565** The following frequency bands in the range 275-1000 GHz are identified for use by administrations for passive service applications:
- -radio astronomy service: 275-323 GHz, 327-371 GHz, 388-424 GHz, 426-442 GHz, 453-510 GHz, 623-711 GHz, 795-909 GHz and 926-945 GHz;
- –Earth exploration-satellite service (passive) and space research service (passive): 275-286 GHz, 296-306 GHz, 313-356 GHz, 361-365 GHz, 369-392 GHz, 397-399 GHz, 409-411 GHz, 416-434 GHz, 439-467 GHz, 477-502 GHz, 523-527 GHz, 538-581 GHz, 611-630 GHz, 634-654 GHz, 657-692 GHz, 713-718 GHz, 729-733 GHz, 750-754 GHz, 771-776 GHz, 823-846 GHz, 850-854 GHz, 857-862 GHz, 866-882 GHz, 905-928 GHz, 951-956 GHz, 968-973 GHz and 985-990 GHz.

The use of the range 275-1000 GHz by the passive services does not preclude use of this range by active services. Administrations wishing to make frequencies in the 275-1000 GHz range available for active service applications are urged to take all practicable steps to protect these passive services from harmful interference until the date when the Table of Frequency Allocations is established in the above-mentioned 275-1000 GHz frequency range.

All frequencies in the range 1000-3000 GHz may be used by both active and passive services. (WRC-12)

United States (US) Footnotes

(These footnotes, each consisting of the letters "US" followed by one or more digits, denote stipulations applicable to both Federal and non-Federal operations and thus appear in both the Federal Table and the non-Federal Table.)

US1 The bands 2501-2502 kHz, 5003-5005 kHz, 10003-10005 kHz, 15005-15010 kHz, 19990-19995 kHz, 20005-20010 kHz, and 25005-25010 kHz are also allocated to the space research service on a secondary basis for Federal use. In the event of interference to the reception of the standard frequency and time broadcasts, these space research transmissions are subject to immediate temporary or permanent shutdown.

US2 In the band 9-490 kHz, electric utilities operate Power Line Carrier (PLC) systems on power transmission lines for communications important to the reliability and security of electric service to the public. These PLC systems operate under the provisions of 47 CFR part 15, or Chapter 8 of the *NTIA Manual*, on an unprotected and non-interference basis with respect to authorized radio users. Notification of intent to place new or revised radio frequency assignments or PLC frequency uses in the band 9-490 kHz is to be made in accordance with the Rules and Regulations of the FCC and NTIA, and users are urged to minimize potential interference to the extent practicable. This footnote does not provide any allocation status to PLC radio frequency uses.

US8 The use of the frequencies 170.475, 171.425, 171.575, and 172.275 MHz east of the Mississippi River, and 170.425, 170.575, 171.475, 172.225 and 172.375 MHz west of the Mississippi River may be authorized to fixed, land and mobile stations operated by non-Federal forest firefighting agencies. In addition, land stations and mobile stations operated by non-Federal conservation agencies, for mobile relay operation only, may be authorized to use the frequency 172.275 MHz east of the Mississippi River and the frequency 171.475 MHz west of the Mississippi River. The use of any of the foregoing nine frequencies shall be on the condition that no harmful interference will be caused to Government stations.

US11 On the condition that harmful interference is not caused to present or future Federal stations in the band 162-174 MHz, the frequencies 166.25 MHz and 170.15 MHz may be authorized to non-Federal stations, as follows:

- (a) Eligibles in the Public Safety Radio Pool may be authorized to operate in the fixed and land mobile services for locations within 150 miles (241.4 kilometers) of New York City; and
- (b) Remote pickup broadcast stations may be authorized to operate in the land mobile service for locations within the conterminous United States, excluding locations within 150 miles of New York City and the Tennessee Valley Authority Area (TVA Area). The TVA Area is bounded on the west by the Mississippi River, on the north by the parallel of latitude 37° 30' N, and on the east and south by that arc of the circle with center at Springfield, IL, and radius equal to the airline distance between Springfield, IL and Montgomery, AL, subtended between the foregoing west and north boundaries.

US13 The following center frequencies, each with a channel bandwidth not greater than 12.5 kHz, are available for assignment to non-Federal fixed stations for the specific purpose of transmitting hydrological and meteorological data in cooperation with Federal agencies, subject to the condition that harmful interference will not be caused to Federal stations:

Hydro Channels (MHz)					
169.4250	170.2625	171.1000	406.1250		
169.4375	170.2750	171.1125	406.1750		
169.4500	170.2875	171.1250	412.6625		
169.4625	170.3000	171.8250	412.6750		
169.4750	170.3125	171.8375	412.6875		
169.4875	170.3250	171.8500	412.7125		
169.5000	171.0250	171.8625	412.7250		
169.5125	171.0375	171.8750	412.7375		
169.5250	171.0500	171.8875	412.7625		
170.2250	171.0625	171.9000	412.7750		
170.2375	171.0750	171.9125	415.1250		
170.2500	171.0875	171.9250	415.1750		

New assignments on the frequencies 406.125 MHz and 406.175 MHz are to be primarily for paired operations

with the frequencies 415.125 MHz and 415.175 MHz, respectively.

US14 When 500 kHz is being used for distress purposes, ship and coast stations using morse telegraph may use 512 kHz for calling.

US18 In the bands 9-14 kHz, 90-110 kHz, 190-415 kHz, 510-535 kHz, and 2700-2900 MHz, navigation aids in the U.S. and its insular areas are normally operated by the Federal Government. However, authorizations may be made by the FCC for non-Federal operations in these bands subject to the conclusion of appropriate arrangements between the FCC and the Federal agencies concerned and upon special showing of need for service which the Federal Government is not yet prepared to render.

US22 The following provisions shall apply to non-Federal use of 68 carrier frequencies in the range 2-8 MHz, which are not coordinated with NTIA:

- (a) The frequencies authorized pursuant to 47 CFR 90.264 (Disaster Communications) and 47 CFR 90.266 (Long Distance Communications) are listed in columns 1-2 and columns 3-5, respectively. All stations are restricted to emission designator 2K80J3E, upper sideband transmissions, a maximum transmitter output power of 1 kW PEP, and to the class of station(s) listed in the column heading (*i.e.*, fixed (FX) for all frequencies; base and mobile (FB and ML) for the frequencies in column 1 and 3; itinerant FX for the frequencies in columns 4-5).
- (b) *Use, Geographic, and Time Restrictions*. Letter(s) to the right of a frequency indicate that the frequency is available only for the following purpose(s):
- -A or I: Alternate channel or *I*nterstate coordination.
- –C, E, M, or W: For stations located in the *C*onterminous U.S., *E*ast of 108° West Longitude (WL), West of the *M*ississippi River, or *W*est of 90° WL.
- -D or N: From two hours after local sunrise until two hours before local sunset (*i.e.*, *D*ay only operations) or from two hours prior to local sunset until two hours after local sunrise (*i.e.*, *N*ight only operations).

Preferred Carrier Frequencies (kHz)					
Disaster Cor	Disaster Communications Long Distance Communications				
FX, FB, ML	FX	FX, FB, ML	FX (including itin	erant)	
2326 I	5135 A	2289	5046.6 E	7480.1	
2411	5140 A, I	2292	5052.6 E	7483.1	
2414	5192 I	2395	5055.6 E	7486.1 E	
2419	5195 I	2398	5061.6 W	7549.1 D	
2422	7477 A	3170	5067.6	7552.1	
2439	7480 A	4538.6 N	5074.6 E	7555.1 W	
2463	7802 D	4548.6 N	5099.1	7558.1 W	
2466	7805 I	4575	5102.1	7559.1 W	
2471	7932	4610.5	5313.6	7562.1 W	
2474	7935 C, D	4613.5	6800.1 N	7697.1	
2487		4634.5	6803.1		
2511		4637.5	6806.1 W		
2535		4647	6855.1 N, M		
2569			6858.1 N		
2587			6861.1 W		
2801			6885.1 N		
2804 A			6888.1 N		
2812					

NOTE: To determine the assigned frequency, add 1.4 kHz to the carrier frequency. Other emission designators may be authorized within the 2.8 kHz maximum necessary bandwidth pursuant to 47 CFR 90.264 and 90.266.

US23 In the band 5330.5-5406.4 kHz (60 m band), the assigned frequencies 5332, 5348, 5358.5, 5373, and 5405 kHz are allocated to the amateur service on a secondary basis. Amateur service use of the 60 m band frequencies is restricted to a maximum effective radiated power of 100 W PEP and to the following emission types and designators: phone (2K80J3E), data (2K80J2D), RTTY (60H0J2B), and CW (150HA1A). Amateur operators using the data and

RTTY emissions must exercise care to limit the length of transmissions so as to avoid causing harmful interference to Federal stations.

US25 The use of frequencies in the band 25.85-26.175 MHz may be authorized in any area to non-Federal remote pickup broadcast base and mobile stations on the condition that harmful interference is not caused to stations of the broadcasting service in the band 25.85-26.1 MHz and to stations of the maritime mobile service in the band 26.1-26.175 MHz. Frequencies within the band 26.1-26.175 MHz may also be assigned for use by low power auxiliary stations.

US26 The bands 117.975-121.4125 MHz, 123.5875-128.8125 MHz and 132.0125-136.0 MHz are for air traffic control communications.

US28 The band 121.5875-121.9375 MHz is for use by aeronautical utility land and mobile stations, and for air traffic control communications.

US30 The band 121.9375-123.0875 MHz is available to FAA aircraft for communications pursuant to flight inspection functions in accordance with the Federal Aviation Act of 1958.

US31 The frequencies 122.700, 122.725, 122.750, 122.800, 122.950, 122.975, 123.000, 123.050 and 123.075 MHz may be assigned to aeronautical advisory stations. In addition, at landing areas having a part-time or no airdrome control tower or FAA flight service station, these frequencies may be assigned on a secondary non-interference basis to aeronautical utility mobile stations, and may be used by FAA ground vehicles for safety related communications during inspections conducted at such landing areas.

The frequencies 122.850, 122.900 and 122.925 MHz may be assigned to aeronautical multicom stations. In addition, 122.850 MHz may be assigned on a secondary noninterference basis to aeronautical utility mobile stations. In case of 122.925 MHz, US213 applies.

Air carrier aircraft stations may use 122.000 and 122.050 MHz for communication with aeronautical stations of the Federal Aviation Administration and 122.700, 122.800, 122.900 and 123.000 MHz for communications with aeronautical stations pertaining to safety of flight with and in the vicinity of landing areas not served by a control tower.

Frequencies in the band 121.9375-122.6875 MHz may be used by aeronautical stations of the Federal Aviation Administration for communication with aircraft stations.

US32 Except for the frequencies 123.3 and 123.5 MHz, which are not authorized for Federal use, the band 123.1125-123.5875 MHz is available for FAA communications incident to flight test and inspection activities pertinent to aircraft and facility certification on a secondary basis.

US33 The band 123.1125-123.5875 MHz is for use by flight test and aviation instructional stations. The frequency 121.950 MHz is available for aviation instructional stations.

US36 In Hawaii, the bands 120.647-120.653 MHz and 127.047-127.053 MHz are also allocated to the aeronautical mobile service on a primary basis for non-Federal aircraft air-to-air communications on 120.65 MHz (Maui) and 127.05 MHz (Hawaii and Kauai) as specified in 47 CFR 87.187.

US41 In the band 2450-2500 MHz, the Federal radiolocation service is permitted on condition that harmful interference is not caused to non-Federal services.

US44 In the band 2900-3100 MHz, the non-Federal radiolocation service may be authorized on the condition that no harmful interference is caused to Federal services.

US49 In the band 5460-5470 MHz, the non-Federal radiolocation service may be authorized on the condition that it does not cause harmful interference to the aeronautical or maritime radionavigation services or to the Federal radiolocation service.

US50 In the band 5470-5650 MHz, the radiolocation service may be authorized for non-Federal use on the condition that harmful interference is not caused to the maritime radionavigation service or to the Federal radiolocation service.

US52 In the VHF maritime mobile band (156-162 MHz), the following provisions shall apply:

(a) Except as provided for below, the use of the bands 161.9625-161.9875 MHz (AIS 1 with center frequency 161.975 MHz) and 162.0125-162.0375 MHz (AIS 2 with center frequency 162.025 MHz) by the maritime mobile and mobile-satellite (Earth-to-space) services is restricted to Automatic Identification Systems (AIS). The use of these

bands by the aeronautical mobile (OR) service is restricted to AIS emissions from search and rescue aircraft operations. Frequencies in the AIS 1 band may continue to be used by non-Federal base, fixed, and land mobile stations until March 2, 2024.

- (b) Except as provided for below, the use of the bands 156.7625-156.7875 MHz (AIS 3 with center frequency 156.775 MHz) and 156.8125-156.8375 MHz (AIS 4 with center frequency 156.825 MHz) by the mobile-satellite service (Earth-to-space) is restricted to the reception of long-range AIS broadcast messages from ships (Message 27; see most recent version of Recommendation ITU-R M.1371). The frequencies 156.775 MHz and 156.825 MHz may continue to be used by non-Federal ship and coast stations for navigation-related port operations or ship movement until August 26, 2019.
- (c) The frequency 156.3 MHz may also be used by aircraft stations for the purpose of search and rescue operations and other safety-related communication.
- (d) Federal stations in the maritime mobile service may also be authorized as follows: (1) Vessel traffic services under the control of the U.S. Coast Guard on a simplex basis by coast and ship stations on the frequencies 156.25, 156.55, 156.6 and 156.7 MHz; (2) Inter-ship use of the frequency 156.3 MHz on a simplex basis; (3) Navigational bridge-to-bridge and navigational communications on a simplex basis by coast and ship stations on the frequencies 156.375 and 156.65 MHz; (4) Port operations use on a simplex basis by coast and ship stations on the frequencies 156.6 and 156.7 MHz; (5) Environmental communications on the frequency 156.75 MHz in accordance with the national plan; and (6) Duplex port operations use of the frequencies 157 MHz for ship stations and 161.6 MHz for coast stations.
- **US53** In view of the fact that the band 13.25-13.4 GHz is allocated to doppler navigation aids, Federal and non-Federal airborne doppler radars in the aeronautical radionavigation service are permitted in the band 8750-8850 MHz only on the condition that they must accept any interference that may be experienced from stations in the radiolocation service in the band 8500-10000 MHz.
- **US59** The band 10.5-10.55 GHz is restricted to systems using type NON (AO) emission with a power not to exceed 40 watts into the antenna.
- **US64** (a) In the band 401-406 MHz, the mobile, except aeronautical mobile, service is allocated on a secondary basis and is limited to, with the exception of military tactical mobile stations, Medical Device Radiocommunication Service (MedRadio) operations. MedRadio stations are authorized by rule on the condition that harmful interference is not caused to stations in the meteorological aids, meteorological-satellite, and Earth exploration-satellite services, and that MedRadio stations accept interference from stations in the meteorological aids, meteorological-satellite, and Earth exploration-satellite services.
- (b) The bands 413-419 MHz, 426-432 MHz, 438-444 MHz, and 451-457 MHz are also allocated on a secondary basis to the mobile, except aeronautical mobile, service. The use of this allocation is limited to MedRadio operations. MedRadio stations are authorized by rule and operate in accordance with 47 CFR part 95.
- **US65** The use of the band 5460-5650 MHz by the maritime radionavigation service is limited to shipborne radars.
- **US67** The use of the band 9300-9500 MHz by the meteorological aids service is limited to ground-based radars. Radiolocation installations will be coordinated with the meteorological aids service and, insofar as practicable, will be adjusted to meet the requirements of the meteorological aids service.
- **US69** In the band 31.8-33.4 GHz, ground-based radionavigation aids are not permitted except where they operate in cooperation with airborne or shipborne radionavigation devices.
- **US70** The meteorological aids service allocation in the band 400.15-406.0 MHz does not preclude the operation therein of associated ground transmitters.
- **US71** In the band 9300-9320 MHz, low-powered maritime radionavigation stations shall be protected from harmful interference caused by the operation of land-based equipment.
- **US73** The frequencies 150.775, 150.79, 152.0075, and 163.25 MHz, and the bands 462.94-463.19675 and 467.94-468.19675 MHz shall be authorized for the purpose of delivering or rendering medical services to individuals (medical radiocommunication systems), and shall be authorized on a primary basis for Federal and non-Federal use. The frequency 152.0075 MHz may also be used for the purpose of conducting public safety radio communications that inclu1de, but are not limited to, the delivering or rendering of medical services to individuals.

- (a) The use of the frequencies 150.775 and 150.79 MHz is restricted to mobile stations operating with a maximum e.r.p. of 100 watts. Airborne operations are prohibited.
- (b) The use of the frequencies 152.0075 and 163.25 MHz is restricted to base stations that are authorized only for one-way paging communications to mobile receivers. Transmissions for the purpose of activating or controlling remote objects on these frequencies shall not be authorized.
- (c) Non-Federal licensees in the Public Safety Radio Pool holding a valid authorization on May 27, 2005, to operate on the frequencies 150.7825 and 150.7975 MHz may, upon proper renewal application, continue to be authorized for such operation; provided that harmful interference is not caused to present or future Federal stations in the band 150.05-150.8 MHz and, should harmful interference result, that the interfering non-Federal operation shall immediately terminate.

US74 In the bands 25.55-25.67, 73-74.6, 406.1-410, 608-614, 1400-1427, 1660.5-1670, 2690-2700, and 4990-5000 MHz, and in the bands 10.68-10.7, 15.35-15.4, 23.6-24.0, 31.3-31.5, 86-92, 100-102, 109.5-111.8, 114.25-116, 148.5-151.5, 164-167, 200-209, and 250-252 GHz, the radio astronomy service shall be protected from unwanted emissions only to the extent that such radiation exceeds the level which would be present if the offending station were operating in compliance with the technical standards or criteria applicable to the service in which it operates. Radio astronomy observations in these bands are performed at the locations listed in US385.

US79 In the bands 1390-1400 MHz and 1427-1432 MHz, the following provisions shall apply:

- (a) Airborne and space-to-Earth operations are prohibited.
- (b) Federal operations (except for devices authorized by the FCC for the Wireless Medical Telemetry Service) are on a non-interference basis to non-Federal operations and shall not constrain implementation of non-Federal operations.

US80 Federal stations may use the frequency 122.9 MHz subject to the following conditions: (a) All operations by Federal stations shall be restricted to the purpose for which the frequency is authorized to non-Federal stations, and shall be in accordance with the appropriate provisions of the Commission's Rules and Regulations, Part 87, Aviation Services; (b) Use of the frequency is required for coordination of activities with Commission licensees operating on this frequency; and (c) Federal stations will not be authorized for operation at fixed locations.

US81 The band 38-38.25 MHz is used by both Federal and non-Federal radio astronomy observatories. No new fixed or mobile assignments are to be made and Federal stations in the band 38-38.25 MHz will be moved to other bands on a case-by-case basis, as required, to protect radio astronomy observations from harmful interference. As an exception, however, low powered military transportable and mobile stations used for tactical and training purposes will continue to use the band. To the extent practicable, the latter operations will be adjusted to relieve such interference as may be caused to radio astronomy observations. In the event of harmful interference from such local operations, radio astronomy observatories may contact local military commands directly, with a view to effecting relief. A list of military commands, areas of coordination, and points of contact for purposes of relieving interference may be obtained upon request from the Office of Engineering and Technology, FCC, Washington, DC 20554.

US82 In the bands 4146-4152 kHz, 6224-6233 kHz, 8294-8300 kHz, 12353-12368 kHz, 16528-16549 kHz, 18825-18846 kHz, 22159-22180 kHz, and 25100-25121 kHz, the assignable frequencies may be authorized on a shared non-priority basis to Federal and non-Federal ship and coast stations (SSB telephony, with peak envelope power not to exceed 1 kW).

US83 In the 1432-1435 MHz band, Federal stations in the fixed and mobile services may operate indefinitely on a primary basis at the 22 sites listed in the table below. The first 21 sites are in the United States and the last site is in Guam (GU). All other Federal stations in the fixed and mobile services shall operate in the band 1432-1435 MHz on a primary basis until reaccommodated in accordance with the National Defense Authorization Act of 1999.

State	Site	North	West	Radius
AK	Fort Greely	63° 47'	145° 52'	80
AL	Redstone Arsenal	34° 35'	086° 35'	80
AZ	Fort Huachuca	31° 33'	110° 18'	80
AZ	Yuma Proving Ground	32° 29'	114° 20'	160

State	Site	North	West	Radius
CA	China Lake/Edwards AFB	35° 29'	117° 16'	100
CA	Lemoore	36° 20'	119° 57'	120
FL	Eglin AFB/Ft Rucker, AL	30° 28'	086° 31'	140
FL	NAS Cecil Field	30° 13'	081° 52'	160
MD	Patuxent River	38° 17'	076° 24'	70
ME	Naval Space Operations Center	44° 24'	068° 01'	80
MI	Alpene Range	44° 23'	083° 20'	80
MS	Camp Shelby	31° 20'	089° 18'	80
NC	MCAS Cherry Point	34° 54'	076° 53'	100
NM	White Sands Missile Range/Holloman AFB	32° 11'	106° 20'	160
NV	NAS Fallon	39° 30'	118° 46'	100
NV	Nevada Test and Training Range (NTTR)	37° 29'	114° 14'	130
SC	Beaufort MCAS	32° 26'	080° 40'	160
SC	Savannah River	33° 15'	081° 39'	3
UT	Utah Test and Training Range/Dugway	40° 57'	113° 05'	160
	Proving Ground, Hill AFB			
VA	NAS Oceana	36° 49'	076° 01'	100
WA	NAS Whidbey Island	48° 21'	122° 39'	70
GU	NCTAMS	13° 35'	144° 51'	80

NOTE: The coordinates (North latitude and West longitude) are listed under the headings North and West. The Guam entry under the West heading is actually 144° 51' East longitude. The operating radii in kilometers are listed under the heading Radius.

US84 In the bands 941.5-944 MHz and 1435-1525 MHz, low power auxiliary stations may be authorized on a secondary basis, subject to the terms and conditions set forth in 47 CFR part 74, subpart H.

US85 Differential-Global-Positioning-System (DGPS) Stations, limited to ground-based transmitters, may be authorized on a primary basis in the band 1559-1610 MHz for the specific purpose of transmitting DGPS information intended for aircraft navigation.

US87 The band 449.75-450.25 MHz may be used by Federal and non-Federal stations for space telecommand (Earth-to-space) at specific locations, subject to such conditions as may be applied on a case-by-case basis. Operators shall take all practical steps to keep the carrier frequency close to 450 MHz.

US88 In the bands 1675-1695 MHz and 1695-1710 MHz, the following provisions shall apply:

- (a) Non-Federal use of the band 1695-1710 MHz by the fixed and mobile except aeronautical mobile services is restricted to stations in the Advanced Wireless Service (AWS). Base stations that enable AWS mobile and portable stations to operate in the band 1695-1710 MHz must be successfully coordinated prior to operation as follows: (i) all base stations within the 27 protection zones listed in paragraph (b) that enable mobiles to operate at a maximum e.i.r.p. of 20 dBm, and (ii) nationwide for base stations that enable mobiles to operate with a maximum e.i.r.p. greater than 20 dBm, up to a maximum e.i.r.p. of 30 dBm, unless otherwise specified by Commission rule, order, or notice.
- (b) Forty-seven Federal earth stations located within the protection zones listed below operate on a co-equal, primary basis with AWS operations. All other Federal earth stations operate on a secondary basis.
 - (1) Protection zones for Federal earth stations receiving in the band 1695-1710 MHz:

State	Location	Latitude	Longitude	Radius (km)
AK	Barrow	71° 19' 22"	156° 36' 41"	35
AK	Elmendorf AFB	61° 14' 08"	149° 55' 31"	98
AK	Fairbanks	64° 58' 22"	147° 30' 02"	20
AZ	Yuma	32° 39' 24"	114° 36' 22"	95
CA	Monterey	36° 35' 34"	121° 51' 20"	76
CA	Twenty-Nine Palms	34° 17' 46"	116° 09' 44"	80
FL	Miami	25° 44' 05"	080° 09' 45"	51
HI	Hickam AFB	21° 19' 18"	157° 57' 30"	28

	Suitland			
	Stennis Space Center			
	Sioux Falls			
VA	Wallops Island	37° 56' 45"	075° 27' 45"	30
GU	Andersen AFB	13° 34' 52"	144° 55' 28"	42

(2) Protection zones for Federal earth stations receiving in the band 1675-1695 MHz:

State	Location	Latitude	Longitude	Radius (km)
CA	Sacramento	38° 35' 50"	121° 32' 34"	55
CO	Boulder	39° 59' 26"	105° 15' 51"	02
ID	Boise	43° 35' 42"	116° 13' 49"	39
IL	Rock Island	41° 31' 04"	090° 33' 46"	19
MO	Kansas City	39° 16' 40"	094° 39' 44"	40
MO	St. Louis	38° 35' 26"	090° 12' 25"	34
MS	Columbus Lake	33° 32' 04"	088° 30' 06"	03
MS	Vicksburg	32° 20' 47"	090° 50′ 10″	16
NE	Omaha	41° 20′ 56″	095° 57' 34"	30
OH	Cincinnati	39° 06' 10"	084° 30' 35"	32
OK	Norman	35° 10' 52"	097° 26' 21"	03
TN	Knoxville	35° 57' 58"	083° 55' 13"	50
WV	Fairmont	39° 26' 02"	080° 11' 33"	04
PR	Guaynabo	18° 25' 26"	066° 06' 50"	48

NOTE: The coordinates are specified in the conventional manner (North latitude, West longitude), except that the Guam (GU) entry is specified in terms of East longitude.

US90 In the band 2025-2110 MHz, the power flux-density at the Earth's surface produced by emissions from a space station in the space operation, Earth exploration-satellite, or space research service that is transmitting in the space-to-space direction, for all conditions and all methods of modulation, shall not exceed the following values in any 4 kHz sub-band:

- (a) -154 dBW/m^2 for angles of arrival above the horizontal plane (δ) of 0° to 5° ,
- (b) $-154 + 0.5(\delta-5) \, dBW/m^2 \, for \, \delta \, of \, 5^{\circ} \, to \, 25^{\circ}$, and
- (c) $-144 \text{ dBW/m}^2 \text{ for } \delta \text{ of } 25^\circ \text{ to } 90^\circ.$

US91 In the band 1755-1780 MHz, the following provisions shall apply:

- (a) Non-Federal use of the band 1755-1780 MHz by the fixed and mobile services is restricted to stations in the Advanced Wireless Service (AWS). Base stations that enable AWS mobile and portable stations to operate in the band 1755-1780 MHz must be successfully coordinated on a nationwide basis prior to operation, unless otherwise specified by Commission rule, order, or notice.
- (b) In the band 1755-1780 MHz, the Federal systems listed below operate on a co-equal, primary basis with AWS stations. All other Federal stations in the fixed and mobile services identified in an approved Transition Plan will operate on a primary basis until reaccommodated in accordance with 47 CFR part 301.

(1) Joint Tactical Radio Systems (JTRS) may operate indefinitely at the following locations:

State	Training area	Latitude	Longitude
\overline{AZ}	Yuma Proving Ground	33° 12' 14"	114° 13' 47"
CA	Fort Irwin	35° 23' 19"	116° 37' 43"
LA	Fort Polk	31° 08' 38"	093° 06' 52"
NC	Fort Bragg (including Camp MacKall)	35° 09' 04"	078° 59' 13"
NM	White Sands Missile Range	32° 52' 50"	106° 23' 10"
TX	Fort Hood	31° 13′ 50″	097° 45' 23"

(2) Air combat training system (ACTS) stations may operate on two frequencies within two geographic zones that are defined by the following coordinates:

Geographic Zone	Latitude	Longitude
Polygon 1	41° 52' 00"	117° 49' 00"
	42° 00' 00"	115° 05' 00"
	43° 31' 13"	115° 47' 18"
Polygon 2	47° 29' 00"	111° 22' 00"
	48° 13' 00"	110° 00' 00"
	47° 30' 00"	107° 00' 00"
	44° 11' 00"	103° 06' 00"

NOTE: ACTS transmitters may cause interference to AWS base stations between separation distances of 285 km (minimum) and 415 km (maximum).

(3) In the sub-band 1761-1780 MHz, Federal earth stations in the space operation service (Earth-to-space) may transmit at the following 25 sites and non-Federal base stations must accept harmful interference caused by the operation of these earth stations:

State	Site	Latitude	Longitude
AK	Fairbanks	64° 58' 20"	147° 30' 59"
CA	Camp Parks	37° 43' 51"	121° 52' 50"
CA	Huntington Beach	33° 44' 50"	118° 02' 04"
CA	Laguna Peak	34° 06' 31"	119° 03' 53"
CA	Monterey	36° 35' 42"	121° 52' 28"
CA	Sacramento	38° 39' 59"	121° 23' 33"
CA	Vandenberg AFB	34° 49' 23"	120° 30' 07"
CO	Buckley	39° 42' 55"	104° 46' 29"
CO	Schriever AFB	38° 48' 22"	104° 31' 41"
FL	Cape Canaveral AFS	28° 29' 09"	080° 34' 33"
FL	Cape GA, CCAFB	28° 29' 03"	080° 34' 21"
FL	JIATF-S Key West	24° 32' 36"	081° 48' 17"
HI	Kaena Point, Oahu	21° 33' 43"	158° 14' 31"
MD	Annapolis	38° 59' 27"	076° 29' 25"
MD	Blossom Point	38° 25' 53"	077° 05' 06"
MD	Patuxent River NAS	38° 16' 28"	076° 24' 45"
ME	Prospect Harbor	44° 24' 16"	068° 00' 46"
NC	Ft Bragg	35° 09' 04"	078° 59' 13"
NH	New Boston AFS	42° 56' 46"	071° 37' 44"
NM	Kirtland AFB	34° 59' 06"	106° 30' 28"
TX	Ft Hood	31° 08' 57"	097° 46′ 12″
VA	Fort Belvoir	38° 44' 04"	077° 09' 12"
WA	Joint Base Lewis-McChord	47° 06' 11"	122° 33' 11"
GU	Andersen AFB	13° 36' 54"	144° 51' 22"
GU	NAVSOC Det. Charlie	13° 34' 58"	144° 50' 32"

Note: The coordinates are specified in the conventional manner (North latitude, West longitude), except that the Guam (GU) entries are specified in terms of East longitude. Use at Cape Canaveral AFS is restricted to launch support only. If required, successfully coordinated with all affected AWS licensees, and authorized by NTIA, reasonable modifications of these grandfathered Federal systems beyond their current authorizations or the addition of new earth station locations may be permitted. The details of the coordination must be filed with NTIA and FCC.

(c) In the band 1755-1780 MHz, the military services may conduct Electronic Warfare (EW) operations on Federal ranges and within associated airspace on a non-interference basis with respect to non-Federal AWS operations and shall not constrain implementation of non-Federal AWS operations. This use is restricted to Research, Development, Test and Evaluation (RDT&E), training, and Large Force Exercise (LFE) operations.

US92 In the band 2025-2110 MHz, Federal use of the co-primary fixed and mobile services is restricted to the military services and the following provisions apply:

(a) Federal use shall not cause harmful interference to, nor constrain the deployment and use of the band by,

the Television Broadcast Auxiliary Service, the Cable Television Relay Service, or the Local Television Transmission Service. To facilitate compatible operations, coordination is required in accordance with a Memorandum of Understanding between Federal and non-Federal fixed and mobile operations. Non-Federal licensees shall make all reasonable efforts to accommodate military mobile and fixed operations; however, the use of the band 2025-2110 MHz by the non-Federal fixed and mobile services has priority over military fixed and mobile operations.

(b) Military stations should, to the extent practicable, employ frequency agile technologies and techniques, including the capability to tune to other frequencies and the use of a modular retrofit capability, to facilitate sharing of this band with incumbent Federal and non-Federal operations.

US93 In the conterminous United States, the frequency 108.0 MHz may be authorized for use by VOR test facilities, the operation of which is not essential for the safety of life or property, subject to the condition that no interference is caused to the reception of FM broadcasting stations operating in the band 88-108 MHz. In the event that such interference does occur, the licensee or other agency authorized to operate the facility shall discontinue operation on 108 MHz and shall not resume operation until the interference has been eliminated or the complaint otherwise satisfied. VOR test facilities operating on 108 MHz will not be protected against interference caused by FM broadcasting stations operating in the band 88-108 MHz nor shall the authorization of a VOR test facility on 108 MHz preclude the Commission from authorizing additional FM broadcasting stations.

US97 The following provisions shall apply in the band 2305-2320 MHz:

- (a) In the sub-band 2305-2310 MHz, space-to-Earth operations are prohibited.
- (b) Within 145 km of Goldstone, CA (35° 25' 33" N, 116° 53' 23" W), Wireless Communications Service (WCS) licensees operating base stations in the band 2305-2320 MHz shall, prior to operation of those base stations, achieve a mutually satisfactory coordination agreement with the National Aeronautics and Space Administration (NASA).

NOTE: NASA operates a deep space facility in Goldstone in the band 2290-2300 MHz.

US99 In the band 1668.4-1670 MHz, the meteorological aids service (radiosonde) will avoid operations to the maximum extent practicable. Whenever it is necessary to operate radiosondes in the band 1668.4-1670 MHz within the United States, notification of the operations shall be sent as far in advance as possible to the Electromagnetic Management Unit, Room 1030, National Science Foundation, 4201 Wilson Blvd., Arlington, VA 22230.

US100 The following provisions shall apply to the bands 2310-2320 MHz and 2345-2360 MHz:

- (a) The bands 2310-2320 and 2345-2360 MHz are available for Federal aeronautical telemetering and associated telecommand operations for flight testing of manned or unmanned aircraft, missiles, or major components thereof, on a secondary basis to the Wireless Communications Service (WCS). The frequencies 2312.5 MHz and 2352.5 MHz are shared on a co-equal basis by Federal stations for telemetering and associated telecommand operations of expendable and reusable launch vehicles, irrespective of whether such operations involve flight testing. Other Federal mobile telemetering uses may be provided in the bands 2310-2320 and 2345-2360 MHz on a non-interference basis to all other uses authorized pursuant to this footnote.
- (b) The band 2345-2360 MHz is available for non-Federal aeronautical telemetering and associated telecommand operations for flight testing of manned or unmanned aircraft, missiles, or major components thereof, on a secondary basis to the WCS until January 1, 2020. The use of this allocation is restricted to non-Federal licensees in the Aeronautical and Fixed Radio Service holding a valid authorization on April 23, 2015.
- **US101** The band 2360-2400 MHz is also allocated on a secondary basis to the mobile, except aeronautical mobile, service. The use of this allocation is limited to MedRadio operations. MedRadio stations are authorized by rule and operate in accordance with 47 CFR part 95.
- **US102** In Alaska only, the frequency 122.1 MHz may also be used for air carrier air traffic control purposes at locations where other frequencies are not available to air carrier aircraft stations for air traffic control.
- **US104** In the band 90-110 kHz, the LORAN radionavigation system has priority in the United States and its insular areas. Radiolocation land stations making use of LORAN type equipment may be authorized to both Federal and non-Federal licensees on a secondary basis for offshore radiolocation activities only at specific locations and subject to such technical and operational conditions (*e.g.*, power, emission, pulse rate and phase code, hours of operation),

including on-the-air testing, as may be required on a case-by-case basis to ensure protection of the LORAN radionavigation system from harmful interference and to ensure mutual compatibility among radiolocation operators. Such authorizations to stations in the radiolocation service are further subject to showing of need for service which is not currently provided and which the Federal Government is not yet prepared to render by way of the radionavigation service.

US105 In the band 3550-3650 MHz, non-Federal stations in the radiolocation service that were licensed or applied for prior to July 23, 2015 may continue to operate on a secondary basis until the end of the equipment's useful lifetime.

US107 In the band 3600-3650 MHz, the following provisions shall apply to earth stations in the fixed-satellite service (space-to-Earth):

- (a) Earth stations authorized prior to, or granted as a result of an application filed prior to, July 23, 2015 and constructed within 12 months of initial authorization may continue to operate on a primary basis. Applications for modifications to such earth station facilities filed after July 23, 2015 shall not be accepted, except for changes in polarization, antenna orientation, or ownership; and increases in antenna size for interference mitigation purposes.
- (b) The assignment of frequencies to new earth stations after July 23, 2015 shall be authorized on a secondary basis.

US108 In the bands 3300-3500 MHz and 10-10.5 GHz, survey operations, using transmitters with a peak power not to exceed five watts into the antenna, may be authorized for Federal and non-Federal use on a secondary basis to other Federal radiolocation operations.

US109 The band 3650-3700 MHz is also allocated to the Federal radiolocation service on a primary basis at the following sites: St. Inigoes, MD (38° 10' N, 76° 23' W); Pascagoula, MS (30° 22' N, 88° 29' W); and Pensacola, FL (30° 21' 28" N, 87° 16' 26" W). The FCC shall coordinate all non-Federal operations authorized under 47 CFR Part 90 within 80 km of these sites with NTIA on a case-by-case basis. For stations in the Citizens Broadband Radio Service these sites shall be protected consistent with the procedures set forth in 47 CFR 96.15(b) and 96.67.

US110 In the band 9200-9300 MHz, the use of the radiolocation service by non-Federal licensees may be authorized on the condition that harmful interference is not caused to the maritime radionavigation service or to the Federal radiolocation service.

US111 In the band 5091-5150 MHz, aeronautical mobile telemetry operations for flight testing are conducted at the following locations. Flight testing at additional locations may be authorized on a case-by-case basis.

Location	Test Sites	Lat. (N)	Long. (W)
Gulf Area Ranges Complex	Eglin AFB, Tyndall AFB, FL; Gulfport ANG	30° 28'	86° 31'
(GARC)	Range, MS; Ft. Rucker, Redstone, NASA		
	Marshall Space Flight Center, AL		
Utah Ranges Complex (URC)	Dugway PG; Utah Test & Training Range (Hill	40° 57'	113° 05'
	AFB), UT		
Western Ranges Complex (WRC)	Pacific Missile Range; Vandenberg AFB, China	35° 29'	117° 16'
	Lake NAWS, Pt. Mugu NAWS, Edwards AFB,		
	Thermal, Nellis AFB, Ft. Irwin, NASA Dryden		
	Flight Research Center, Victorville, CA		
Southwest Ranges Complex	Ft. Huachuca, Tucson, Phoenix, Mesa, Yuma, AZ	31° 33'	110° 18'
(SRC)			
Mid-Atlantic Ranges Complex	Patuxent River, Aberdeen PG, NASA Langley	38° 17'	76° 24'
(MARC)	Research Center, NASA Wallops Flight Facility,		
	MD		
New Mexico Ranges Complex	White Sands Missile Range, Holloman AFB,	32° 11'	106° 20'
(NMRC)	Albuquerque, Roswell, NM; Amarillo, TX		
Colorado Ranges Complex	Alamosa, Leadville, CO	37° 26'	105° 52'
(CoRC)			
Texas Ranges Complex (TRC)	Dallas/Ft. Worth, Greenville, Waco, Johnson	32° 53'	97° 02'
	Space Flight Center/Ellington Field, TX		
Cape Ranges Complex (CRC)	Cape Canaveral, Palm Beach-Dade, FL	28° 33'	80° 34'

Northwest Range Complex	Seattle, Everett, Spokane, Moses Lake, WA;	47° 32'	122° 18'
(NWRC)	Klamath Falls, Eugene, OR		
St. Louis	St Louis, MO	38° 45'	90° 22'
Wichita	Wichita, KS	37° 40'	97° 26'
Marietta	Marietta, GA	33° 54'	84° 31'
Glasgow	Glasgow, MT	48° 25'	106° 32'
Wilmington/Ridley	Wilmington, DE/Ridley, PA	39° 49'	75° 26'
San Francisco Bay Area (SFBA)	NASA Ames Research Center, CA	37° 25'	122° 03'
Charleston	Charleston, SC	32° 52'	80° 02'

US112 The frequency 123.1 MHz is for search and rescue communications. This frequency may be assigned for air traffic control communications at special aeronautical events on the condition that no harmful interference is caused to search and rescue communications during any period of search and rescue operations in the locale involved.

US113 Radio astronomy observations of the formaldehyde line frequencies 4825-4835 MHz and 14.47-14.5 GHz may be made at certain radio astronomy observatories as indicated below:

R	ANDC	T_{Ω}	RE (ORSERVED
1)	AINIJ		DH.	UBSERVED

4 GHz	14 GHz	Observatory
X		National Astronomy and Ionosphere Center (NAIC), Arecibo, PR
X	X	National Radio Astronomy Observatory (NRAO), Green Bank, WV
X	X	NRAO, Socorro, NM
X		Allen Telescope Array (ATA), Hat Creek, CA
X	X	Owens Valley Radio Observatory (OVRO), Big Pine, CA
X	X	NRAO's ten Very Long Baseline Array (VLBA) stations (see US131)
X	X	University of Michigan Radio Astronomy Observatory, Stinchfield Woods, MI
X		Pisgah Astronomical Research Institute, Rosman, NC

Every practicable effort will be made to avoid the assignment of frequencies to stations in the fixed or mobile services in these bands. Should such assignments result in harmful interference to these observations, the situation will be remedied to the extent practicable.

US115 In the bands 5000-5010 MHz and 5010-5030 MHz, the following provisions shall apply:

- (a) In the band 5000-5010 MHz, systems in the aeronautical mobile (R) service (AM(R)S) are limited to surface applications at airports that operate in accordance with international aeronautical standards (*i.e.*, AeroMACS).
- (b) The band 5010-5030 MHz is also allocated on a primary basis to the AM(R)S, limited to surface applications at airports that operate in accordance with international aeronautical standards. In making assignments for this band, attempts shall first be made to satisfy the AM(R)S requirements in the bands 5000-5010 MHz and 5091-5150 MHz. AM(R)S systems used in the band 5010-5030 MHz shall be designed and implemented to be capable of operational modification if receiving harmful interference from the radionavigation-satellite service. Finally, notwithstanding Radio Regulation No. 4.10, stations in the AM(R)S operating in this band shall be designed and implemented to be capable of operational modification to reduce throughput and/or preclude the use of specific frequencies in order to ensure protection of radionavigation-satellite service systems operating in this band.
- (c) Aeronautical fixed communications that are an integral part of the AeroMACS system in the bands 5000-5010 MHz and 5010-5030 MHz are also authorized on a primary basis.
- **US116** In the bands 890-902 MHz and 935-941 MHz, no new assignments are to be made to Federal radio stations after July 10, 1970, except on case-by-case basis to experimental stations. Federal assignments existing prior to July 10, 1970, shall be on a secondary basis to stations in the non-Federal land mobile service and shall be subject to adjustment or removal from the bands 890-902 MHz, 928-932 MHz, and 935-941 MHz at the request of the FCC.

US117 In the band 406.1-410 MHz, the following provisions shall apply:

- (a) Stations in the fixed and mobile services are limited to a transmitter output power of 125 watts, and new authorizations for stations, other than mobile stations, are subject to prior coordination by the applicant in the following areas:
 - (1) Within Puerto Rico and the U.S. Virgin Islands, contact Spectrum Manager, Arecibo Observatory, HC3

- Box 53995, Arecibo, PR 00612. Phone: 787-878-2612, Fax: 787-878-1861, E-mail: prcz@naic.edu.
- (2) Within 350 km of the Very Large Array (34° 04' 44" N, 107° 37' 06" W), contact Spectrum Manager, National Radio Astronomy Observatory, P.O. Box O, 1003 Lopezville Road, Socorro, NM 87801. Phone: 505-835-7000, Fax: 505-835-7027, E-mail: nrao-rfi@nrao.edu.
- (3) Within 10 km of the Table Mountain Observatory (40° 08' 02" N, 105° 14' 40" W) and for operations only within the sub-band 407-409 MHz, contact Radio Frequency Manager, Department of Commerce, 325 Broadway, Boulder, CO 80305. Phone: 303-497-4619, Fax: 303-497-6982, E-mail: frequencymanager@its.bldrdoc.gov.
 - (b) Non-Federal use is limited to the radio astronomy service and as provided by footnote US13.
- **US128** In the band 10-10.5 GHz, pulsed emissions are prohibited, except for weather radars on board meteorological satellites in the sub-band 10-10.025 GHz. The amateur service, the amateur-satellite service, and the non-Federal radiolocation service, which shall not cause harmful interference to the Federal radiolocation service, are the only non-Federal services permitted in this band. The non-Federal radiolocation service is limited to survey operations as specified in footnote US108.
- **US130** The band 10.6-10.68 GHz is also allocated on a primary basis to the radio astronomy service. However, the radio astronomy service shall not receive protection from stations in the fixed service which are licensed to operate in the one hundred most populous urbanized areas as defined by the 1990 U.S. Census. For the list of observatories operating in this band, see footnote US131.
- **US131** In the band 10.7-11.7 GHz, non-geostationary satellite orbit licensees in the fixed-satellite service (space-to-Earth), prior to commencing operations, shall coordinate with the following radio astronomy observatories to achieve a mutually acceptable agreement regarding the protection of the radio telescope facilities operating in the band 10.6-10.7 GHz:

Observatory	North latitude	West longitude	Elevation (in meters)
Arecibo Observatory, PR	18° 20' 37"	66° 45' 11"	497
Green Bank Telescope (GBT), WV	38° 25' 59"	79° 50' 23"	807
Very Large Array (VLA), Socorro, NM	34° 04' 44"	107° 37' 06"	2115
Very Long Baseline Array (VLBA) Stations:			
Brewster, WA	48° 07' 52"	119° 41' 00"	250
Fort Davis, TX	30° 38' 06"	103° 56' 41"	1606
Hancock, NH	42° 56' 01"	71° 59' 12"	296
Kitt Peak, AZ	31° 57' 23"	111° 36′ 45″	1902
Los Alamos, NM	35° 46' 30"	106° 14' 44"	1962
Mauna Kea, HI	19° 48' 05"	155° 27' 20"	3763
North Liberty, IA	41° 46′ 17″	91° 34' 27"	222
Owens Valley, CA	37° 13' 54"	118° 16' 37"	1196
Pie Town, NM	34° 18' 04"	108° 07' 09"	2365
St. Croix, VI	17° 45' 24"	64° 35' 01"	16

US132A In the bands 26.2-26.42 MHz, 41.015-41.665 MHz, and 43.35-44 MHz, applications of radiolocation service are limited to oceanographic radars operating in accordance with ITU Resolution 612 (Rev. WRC-12). Oceanographic radars shall not cause harmful interference to, or claim protection from, non-Federal stations in the land mobile service in the bands 26.2-26.42 MHz and 43.69-44 MHz, Federal stations in the fixed or mobile services in the band 41.015-41.665 MHz, and non-Federal stations in the fixed or land mobile services in the band 43.35-43.69 MHz.

US133 In the bands 14-14.2 GHz and 14.47-14.5 GHz, the following provisions shall apply to the operations of Earth Stations Aboard Aircraft (ESAA):

- (a) In the band 14-14.2 GHz, ESAA licensees proposing to operate within radio line-of-sight of the coordinates specified in 47 CFR 25.227(c) are subject to prior coordination with NTIA in order to minimize harmful interference to the ground terminals of NASA's Tracking and Data Relay Satellite System (TDRSS).
- (b) In the band 14.47-14.5 GHz, operations within radio line-of-sight of the radio astronomy stations specified in 47 CFR 25.226(d)(2) are subject to coordination with the National Science Foundation in accordance with 47

CFR 25.227(d).

- **US136** The following provisions shall apply in eight HF bands that are allocated to the broadcasting service (HFBC) on a primary basis in all Regions.
- (a) In Alaska, the assigned frequency band 7368.48-7371.32 kHz is allocated exclusively to the fixed service (FS) on a primary basis for non-Federal use in accordance with 47 CFR 80.387.
- (b) On the condition that harmful interference is not caused to the broadcasting service (NIB operations), Federal and non-Federal stations that communicate wholly within the United States and its insular areas may operate as specified herein. All such stations must take account of the seasonal use of frequencies by the broadcasting service published in accordance with Article 12 of the ITU *Radio Regulations* and are limited to the minimum power needed for reliable communications.
- (1) Federal stations. Frequencies in the 13 HF bands/sub-bands listed in the table below (HF NIB Bands) may be authorized to Federal stations in the FS. In the bands 5.9-5.95, 7.3-7.4, 13.57-13.6, and 13.80-13.87 MHz (6, 7, 13.6, and 13.8 MHz bands), frequencies may also be authorized to Federal stations in the mobile except aeronautical mobile route (R) service (MS except AM(R)S). Federal use of the bands 9.775-9.9, 11.65-11.7, and 11.975-12.05 MHz is restricted to stations in the FS that were authorized as of June 12, 2003, and each grandfathered station is restricted to a total radiated power of 24 dBW. In all other HF NIB Bands (*), new Federal stations may be authorized.
- (2) *Non-Federal stations*. Non-Federal use of the HF NIB Bands is restricted to stations in the FS, land mobile service (LMS), and maritime mobile service (MMS) that were licensed prior to March 25, 2007, except that, in the sub-band 7.35-7.4 MHz, use is restricted to stations that were licensed prior to March 29, 2009.

NIB OPERATIONS IN EIGHT HFBC BANDS (MHZ)			
HF NIB Band	Federal (*new stations permitted)	Non-Federal	HFBC Band
5.90-5.95	*FS and MS except AM(R)S	MMS	5.90-6.20
7.30-7.40	*FS and MS except AM(R)S	FS, LMS and MMS	7.30-7.40
9.40-9.50	*9 MHz: FS	FS and LMS	9.40-9.90
9.775-9.90	FS (Grandfathered, restricted to 24 dBW)		
11.60-11.65	*11 MHz: FS	FS	11.60-12.10
11.65-11.70	FS (Grandfathered, restricted to 24 dBW)		
11.975-12.05	FS (Grandfathered, restricted to 24 dBW)		
12.05-12.10	*12 MHz: FS	FS	
13.57-13.60	*FS and MS except AM(R)S	MMS	13.57-13.87
13.80-13.87	*FS and MS except AM(R)S	MMS	
15.60-15.80	*15 MHz: FS	FS	15.10-15.80
17.48-17.55	*17 MHz: FS		17.48-17.90
18.90-19.02	*19 MHz: FS	MMS	18.90-19.02

NIR OPERATIONS IN FIGHT HERC RANDS (MHZ)

NOTE: Non-Federal stations may continue to operate in nine HF NIB Bands as follows: (i) In the 6, 7, 13.6, 13.8, and 19 MHz bands, stations in the MMS; (ii) In the 7 and 9 MHz bands, stations in the FS and LMS; and (iii) In the 11, 12, and 15 MHz band, stations in the FS.

US139 Fixed stations authorized in the band 18.3-19.3 GHz under the provisions of 47 CFR 74.502(c), 74.602(g), 78.18(a)(4), and 101.147(r) may continue operations consistent with the provisions of those sections.

US142 In the bands 7.2-7.3 and 7.4-7.45 MHz, the following provisions shall apply:

- (a) In the U.S. Pacific insular areas located in Region 3 (*see* 47 CFR 2.105(a), note 3), the bands 7.2-7.3 and 7.4-7.45 MHz are alternatively allocated to the broadcasting service on a primary basis. Use of this allocation is restricted to international broadcast stations that transmit to geographical zones and areas of reception in Region 1 or Region 3.
- (b) The use of the band 7.2-7.3 MHz in Region 2 by the amateur service shall not impose constraints on the broadcasting service intended for use within Region 1 and Region 3.

US145 The following unwanted emissions power limits for non-geostationary satellites operating in the intersatellite service that transmit in the band 22.55-23.55 GHz shall apply in any 200 MHz of the passive band 23.6-24

GHz, based on the date that complete advance publication information is received by the ITU's Radiocommunication Bureau:

- (a) For information received before January 1, 2020: -36 dBW/200 MHz.
- (b) For information received on or after January 1, 2020: -46 dBW/200 MHz.

US151 In the band 37-38 GHz, stations in the fixed and mobile services shall not cause harmful interference to Federal earth stations in the space research service (space-to-Earth) at the following sites: Goldstone, CA; Socorro, NM; and White Sands, NM. Applications for non-Federal use of this band shall be coordinated with NTIA in accordance with 47 CFR 30.205.

US156 In the bands 49.7-50.2 GHz and 50.4-50.9 GHz, for earth stations in the fixed-satellite service (Earth-to-space), the unwanted emissions power in the band 50.2-50.4 GHz shall not exceed -20 dBW/ 200 MHz (measured at the input of the antenna), except that the maximum unwanted emissions power may be increased to -10 dBW/200 MHz for earth stations having an antenna gain greater than or equal to 57 dBi. These limits apply under clear-sky conditions. During fading conditions, the limits may be exceeded by earth stations when using uplink power control.

US157 In the band 51.4-52.6 GHz, for stations in the fixed service, the unwanted emissions power in the band 52.6-54.25 GHz shall not exceed -33 dBW/100 MHz (measured at the input of antenna).

US161 In the bands 81-86 GHz, 92-94 GHz, and 94.1-95 GHz and within the coordination distances indicated below, assignments to allocated services shall be coordinated with the following radio astronomy observatories. New observatories shall not receive protection from fixed stations that are licensed to operate in the one hundred most populous urbanized areas as defined by the U.S. Census Bureau for the year 2000.

(a) Within 25 km of the National Radio Astronomy Observatory's (NRAO's) Very Long Baseline Array (VLBA) Stations:

State	VLBA Station	Lat. (N)	Long. (W)
AZ	Kitt Peak	31° 57' 23"	111° 36' 45"
CA	Owens Valley	37° 13′ 54"	118° 16' 37"
HI	Mauna Kea	19° 48' 05"	155° 27' 20"
IA	North Liberty	41° 46′ 17"	091° 34' 27"
NH	Hancock	42° 56' 01"	071° 59' 12"
NM	Los Alamos	35° 46′ 30″	106° 14′ 44″
NM	Pie Town	34° 18′ 04″	108° 07' 09"
TX	Fort Davis	30° 38' 06"	103° 56′ 41″
VI	Saint Croix	17° 45' 24"	064° 35' 01"
WA	Brewster	48° 07' 52"	119° 41' 00"

(b) Within 150 km of the following observatories:

State	Telescope and site	Lat. (N)	Long. (W)
\overline{AZ}	Heinrich Hertz Submillimeter Observatory, Mt. Graham	32° 42' 06"	109° 53' 28"
AZ	University of Arizona 12-m Telescope, Kitt Peak	31° 57′ 12″	111° 36′ 53″
CA	Caltech Telescope, Owens Valley	37° 13' 54"	118° 17' 36"
CA	Combined Array for Research in Millimeter-wave	37° 16′ 43″	118° 08' 32"
	Astronomy (CARMA)		
HI	James Clerk Maxwell Telescope, Mauna Kea	19° 49' 33"	155° 28' 47"
MA	Haystack Observatory, Westford	42° 37' 24"	071° 29' 18"
NM	NRAO's Very Large Array, Socorro	34° 04' 44"	107° 37' 06"
WV	NRAO's Robert C. Byrd Telescope, Green Bank	38° 25' 59"	079° 50' 23"

NOTE: Satisfactory completion of the coordination procedure utilizing the automated mechanism, see 47 CFR 101.1523, will be deemed to establish sufficient separation from radio astronomy observatories, regardless of whether the distances set forth above are met.

US205 Tropospheric scatter systems are prohibited in the band 2500-2690 MHz.

- **US208** Planning and use of the band 1559-1626.5 MHz necessitate the development of technical and/or operational sharing criteria to ensure the maximum degree of electromagnetic compatibility with existing and planned systems within the band.
- **US209** The use of frequencies 460.6625, 460.6875, 460.7125, 460.7375, 460.7625, 460.7875, 460.8125, 460.8375, 460.8625, 465.6625, 465.6875, 465.7125, 465.7375, 465.7625, 465.7875, 465.8125, 465.8375, and 465.8625 MHz may be authorized, with 100 mW or less output power, to Federal and non-Federal radio stations for one-way, non-voice bio-medical telemetry operations in hospitals, or medical or convalescent centers.
- **US210** In the bands 40.66-40.7 MHz and 216-220 MHz, frequencies may be authorized to Federal and non-Federal stations on a secondary basis for the tracking of, and telemetering of scientific data from, ocean buoys and wildlife. Operation in these bands is subject to the technical standards specified in: (a) Section 8.2.42 of the NTIA Manual for Federal use, or (b) 47 CFR 90.248 for non-Federal use. After January 1, 2002, no new assignments shall be authorized in the band 216-217 MHz.
- **US211** In the bands 1670-1690, 5000-5250 MHz and 10.7-11.7, 15.1365-15.35, 15.4-15.7, 22.5-22.55, 24-24.05, 31.0-31.3, 31.8-32.0, 40.5-42.5, 116-122.25, 123-130, 158.5-164, 167-168, 191.8-200, and 252-265 GHz, applicants for airborne or space station assignments are urged to take all practicable steps to protect radio astronomy observations in the adjacent bands from harmful interference; however, US74 applies.
- **US212** In, or within 92.6 km (50 nautical miles) of, the State of Alaska, the carrier frequency 5167.5 kHz (assigned frequency 5168.9 kHz) is designated for emergency communications. This frequency may also be used in the Alaska-Private Fixed Service for calling and listening, but only for establishing communications before switching to another frequency. The maximum power is limited to 150 watts peak envelope power (PEP).
- **US213** The frequency 122.925 MHz is for use only for communications with or between aircraft when coordinating natural resources programs of Federal or State natural resources, agencies, including forestry management and fire suppression, fish and game management and protection and environmental monitoring and protection.
- **US214** The frequency 157.1 MHz is the primary frequency for liaison communications between ship stations and stations of the United States Coast Guard.
- **US218** The band 902-928 MHz is available for Location and Monitoring Service (LMS) systems subject to not causing harmful interference to the operation of all Federal stations authorized in this band. These systems must tolerate interference from the operation of industrial, scientific, and medical (ISM) equipment and the operation of Federal stations authorized in this band.
- **US220** The frequencies 36.25 and 41.71 MHz may be authorized to Federal stations and non-Federal stations in the petroleum radio service, for oil spill containment and cleanup operations. The use of these frequencies for oil spill containment or cleanup operations is limited to the inland and coastal waterway regions.
- **US221** Use of the mobile service in the bands 525-535 kHz and 1605-1615 kHz is limited to distribution of public service information from Travelers Information stations operating on 530 kHz and 1610 kHz.
- **US222** In the band 2025-2035 MHz, geostationary operational environmental satellite (GOES) earth stations in the space research and Earth exploration-satellite services may be authorized on a coequal basis for Earth-to-space transmissions for tracking, telemetry, and telecommand at Honolulu, HI (21° 21' 12" N, 157° 52' 36" W); Seattle, WA (47° 34' 15" N, 122° 33' 10" W); and Wallops Island, VA (37° 56' 44" N, 75° 27' 42" W).
- **US224** Federal systems utilizing spread spectrum techniques for terrestrial communication, navigation and identification may be authorized to operate in the band 960-1215 MHz on the condition that harmful interference will not be caused to the aeronautical radionavigation service. These systems will be handled on a case-by-case basis. Such systems shall be subject to a review at the national level for operational requirements and electromagnetic compatibility prior to development, procurement or modification.
- **US225** In addition to its present Federal use, the band 510-525 kHz is available to Federal and non-Federal aeronautical radionavigation stations inland of the Territorial Base Line as coordinated with the military services. In addition, the frequency 510 kHz is available for non-Federal ship-helicopter operations when beyond 100 nautical miles from shore and required for aeronautical radionavigation.
- **US227** The bands 156.4875-156.5125 MHz and 156.5375-156.5625 MHz are also allocated to the fixed and land mobile services on a primary basis for non-Federal use in VHF Public Coast Station Areas 10-42. The use of these

bands by the fixed and land mobile services shall not cause harmful interference to, nor claim protection from, the maritime mobile VHF radiocommunication service.

US230 The bands 422.1875-425.4875 MHz and 427.1875-429.9875 MHz are allocated to the land mobile service on a primary basis for non-Federal use within 80.5 kilometers (50 miles) of Cleveland, OH (41° 29' 51.2" N, 81° 41' 49.5" W) and Detroit, MI (42° 19' 48.1" N, 83° 02' 56.7" W). The bands 423.8125-425.4875 MHz and 428.8125-429.9875 MHz are allocated to the land mobile service on a primary basis for non-Federal use within 80.5 kilometers of Buffalo, NY (42° 52' 52.2" N, 78° 52' 20.1" W).

US231 When an assignment cannot be obtained in the bands between 200 kHz and 525 kHz, which are allocated to aeronautical radionavigation, assignments may be made to aeronautical radiobeacons in the maritime mobile bands at 435-472 kHz and 479-490 kHz, on a secondary basis, subject to the coordination and agreement of those agencies having assignments within the maritime mobile bands which may be affected. Assignments to Federal aeronautical radionavigation radiobeacons in the bands 435-472 kHz and 479-490 kHz shall not be a bar to any required changes to the maritime mobile radio service and shall be limited to non-voice emissions.

US239 Aeronautical radionavigation stations (radiobeacons) may be authorized, primarily for off-shore use, in the band 525-535 kHz on a non-interference basis to travelers information stations.

US240 The bands 1715-1725 and 1740-1750 kHz are allocated on a primary basis and the bands 1705-1715 kHz and 1725-1740 kHz on a secondary basis to the aeronautical radionavigation service (radiobeacons).

US241 The following provision shall apply to Federal operations in the band 216-220.035 MHz:

- (a) Use of the fixed and land mobile services in the band 216-220 MHz and of the aeronautical mobile service in the sub-band 217-220 MHz is restricted to telemetry and associated telecommand operations. New stations in the fixed and land mobile services shall not be authorized in the sub-band 216-217 MHz.
- (b) The sub-band 216.965-216.995 MHz is also allocated to the Federal radiolocation service on a primary basis and the use of this allocation is restricted to the Air Force Space Surveillance System (AFSSS) radar system. AFSSS stations transmit on the frequency 216.98 MHz and other operations may be affected within: 1) 250 km of Lake Kickapoo (Archer City), TX (33° 2' 48" N, 98° 45' 46" W); and 2) 150 km of Gila River (Phoenix), AZ (33° 6' 32" N, 112° 1' 45" W) and Jordan Lake (Wetumpka), AL (32° 39' 33" N, 86° 15' 52" W). AFSSS reception shall be protected from harmful interference within 50 km of: 1) Elephant Butte, NM (33° 26' 35" N, 106° 59' 50" W); 2) Fort Stewart, GA (31° 58' 36" N, 81° 30' 34" W); 3) Hawkinsville, GA (32° 17' 20" N, 83° 32' 10" W); 4) Red River, AR (33° 19' 48" N, 93° 33' 1" W); 5) San Diego, CA (32° 34' 42" N, 116° 58' 11" W); and 6) Silver Lake, MS (33° 8' 42" N, 91° 1' 16" W).
- (c) The sub-band 219.965-220.035 MHz is also allocated to the Federal radiolocation service on a secondary basis and the use of this allocation is restricted to air-search radars onboard Coast Guard vessels.

US242 Use of the fixed and land mobile services in the band 220-222 MHz shall be in accordance with the following plan:

- (a) Frequencies are assigned in pairs, with base station transmit frequencies taken from the sub-band 220-221 MHz and with corresponding mobile and control station transmit frequencies being 1 MHz higher and taken from the sub-band 221-222 MHz.
- (b) In the non-Federal exclusive sub-bands, temporary fixed geophysical telemetry operations are also permitted on a secondary basis.
 - (c) The use of Channels 161-170 is restricted to public safety/mutual aid communications.
 - (d) The use of Channels 181-185 is restricted to emergency medical communications.

220 MHz Plan

Use	Base Transmit	Mobile Transmit	Channel Nos.
Non-Federal exclusive	220.00-220.55	221.00-221.55	001-110
Federal exclusive	220.55-220.60	221.55-221.60	111-120
Non-Federal exclusive	220.60-220.80	221.60-221.80	121-160
Shared	220.80-220.85	221.80-221.85	161-170
Non-Federal exclusive	220.85-220.90	221.85-221.90	171-180
Shared	220.90-220.925	221.90-221.925	181-185
Non-Federal exclusive	220.925-221	221.925-222	186-200

US244 The band 136-137 MHz is allocated to the non-Federal aeronautical mobile (R) service on a primary basis, and is subject to pertinent international treaties and agreements. The frequencies 136, 136.025, 136.05, 136.075, 136.1, 136.125, 136.15, 136.175, 136.2, 136.225, 136.25, 136.275, 136.3, 136.325, 136.35, 136.375, 136.4, 136.425, 136.45, and 136.475 MHz are available on a shared basis to the Federal Aviation Administration for air traffic control purposes, such as automatic weather observation stations (AWOS), automatic terminal information services (ATIS), flight information services-broadcast (FIS-B), and airport control tower communications.

US245 In the bands 3600-3650 MHz (space-to-Earth), 4500-4800 MHz (space-to-Earth), and 5850-5925 MHz (Earth-to-space), the use of the non-Federal fixed-satellite service is limited to international inter-continental systems and is subject to case-by-case electromagnetic compatibility analysis. The FCC's policy for these bands is codified at 47 CFR 2.108.

US246 No station shall be authorized to transmit in the following bands: 73-74.6 MHz, 608-614 MHz, except for medical telemetry equipment¹ and white space devices, 1400-1427 MHz, 1660.5-1668.4 MHz, 2690-2700 MHz, 4990-5000 MHz, 10.68-10.7 GHz, 15.35-15.4 GHz, 23.6-24 GHz, 31.3-31.8 GHz, 50.2-50.4 GHz, 52.6-54.25 GHz, 86-92 GHz, 100-102 GHz, 109.5-111.8 GHz, 114.25-116 GHz, 148.5-151.5 GHz, 164-167 GHz, 182-185 GHz, 190-191.8 GHz, 200-209 GHz, 226-231.5 GHz, 250-252 GHz.

US247 The band 10100-10150 kHz is allocated to the fixed service on a primary basis outside the United States and its insular areas. Transmissions from stations in the amateur service shall not cause harmful interference to this fixed service use and stations in the amateur service shall make all necessary adjustments (including termination of transmission) if harmful interference is caused.

US251 The band 12.75-13.25 GHz is also allocated to the space research (deep space) (space-to-Earth) service for reception only at Goldstone, CA (35° 20' N, 116° 53' W).

US252 The band 2110-2120 MHz is also allocated to the space research service (deep space) (Earth-to-space) on a primary basis at Goldstone, CA (35° 20' N, 116° 53' W).

US254 In the band 18.6-18.8 GHz the fixed and mobile services shall be limited to a maximum equivalent isotropically radiated power of +35 dBW and the power delivered to the antenna shall not exceed -3 dBW.

US255 In addition to any other applicable limits, the power flux-density across the 200 MHz band 18.6-18.8 GHz produced at the surface of the Earth by emissions from a space station under assumed free-space propagation conditions shall not exceed -95 dB(W/m²) for all angles of arrival. This limit may be exceeded by up to 3 dB for no more than 5% of the time.

US258 In the bands 8025-8400 MHz and 25.5-27 GHz, the Earth exploration-satellite service (space-to-Earth) is allocated on a primary basis for non-Federal use. Authorizations are subject to a case-by-case electromagnetic compatibility analysis.

US259 In the band 17.3-17.7 GHz, Federal stations in the radiolocation service shall operate with an e.i.r.p. of less than 51 dBW.

US260 Aeronautical mobile communications which are an integral part of aeronautical radionavigation systems may be satisfied in the bands 1559-1626.5 MHz, 5000-5250 MHz and 15.4-15.7 GHz.

US261 The use of the band 4200-4400 MHz by the aeronautical radionavigation service is reserved exclusively for airborne radio altimeters. Experimental stations will not be authorized to develop equipment for operational use in this band other than equipment related to altimeter stations. However, passive sensing in the Earth-exploration satellite and space research services may be authorized in this band on a secondary basis (no protection is provided from the radio altimeters).

US262 The band 7145-7190 MHz is also allocated to the space research service (deep space) (Earth-to-space) on

-

¹ Medical telemetry equipment shall not cause harmful interference to radio astronomy operations in the band 608-614 MHz and shall be coordinated under the requirements found in 47 CFR 95.1119.

² White space devices shall not cause harmful interference to radio astronomy operations in the band 608-614 MHz and shall not operate within the areas described in 47 CFR 15.712(h).

a secondary basis for non-Federal use. Federal and non-Federal use of the bands 7145-7190 MHz and 34.2-34.7 GHz by the space research service (deep space) (Earth-to-space) and of the band 31.8-32.3 GHz by the space research service (deep space) (space-to-Earth) is limited to Goldstone, CA (35° 20' N, 116° 53' W).

US264 In the band 48.94-49.04 GHz, airborne stations shall not be authorized.

US266 Non-Federal licensees in the Public Safety Radio Pool holding a valid authorization on June 30, 1958, to operate in the frequency band 156.27-157.45 MHz or on the frequencies 161.85 MHz or 161.91 MHz may, upon proper application, continue to be authorized for such operation, including expansion of existing systems, until such time as harmful interference is caused to the operation of any authorized station other than those licensed in the Public Safety Radio Pool.

US267 In the band 902-928 MHz, amateur stations shall transmit only in the sub-bands 902-902.4, 902.6-904.3, 904.7-925.3, 925.7-927.3, and 927.7-928 MHz within the States of Colorado and Wyoming, bounded by the area of latitudes 39° N and 42° N and longitudes 103° W and 108° W.

US268 The bands 890-902 MHz and 928-942 MHz are also allocated to the radiolocation service for Federal ship stations (off-shore ocean areas) on the condition that harmful interference is not caused to non-Federal land mobile stations. The provisions of footnote US116 apply.

US269 In the band 420-450 MHz, the following provisions shall apply to the non-Federal radiolocation service:

- (a) Pulse-ranging radiolocation systems may be authorized for use along the shoreline of the conterminous United States and Alaska.
- (b) In the sub-band 420-435 MHz, spread spectrum radiolocation systems may be authorized within the conterminous United States and Alaska.
- (c) All stations operating in accordance with this provision shall be secondary to stations operating in accordance with the Table of Frequency Allocations.
- (d) Authorizations shall be granted on a case-by-case basis; however, operations proposed to be located within the areas listed in paragraph (a) of US270 should not expect to be accommodated.

US270 In the band 420-450 MHz, the following provisions shall apply to the amateur service:

- (a) The peak envelope power of an amateur station shall not exceed 50 watts in the following areas, unless expressly authorized by the FCC after mutual agreement, on a case-by-case basis, between the Regional Director of the applicable field office and the military area frequency coordinator at the applicable military base. For areas (5) through (7), the appropriate military coordinator is located at Peterson AFB, CO.
 - (1) Arizona, Florida and New Mexico.
 - (2) Within those portions of California and Nevada that are south of latitude 37° 10' N.
 - (3) Within that portion of Texas that is west of longitude 104° W.
- (4) Within 322 km of Eglin AFB, FL (30° 30' N, 86° 30' W); Patrick AFB, FL (28° 21' N, 80° 43' W); and the Pacific Missile Test Center, Point Mugu, CA (34° 09' N, 119° 11' W).
 - (5) Within 240 km of Beale AFB, CA (39° 08' N, 121° 26' W).
- (6) Within 200 km of Goodfellow AFB, TX (31° 25' N, 100° 24' W) and Warner Robins AFB, GA (32° 38' N, 83° 35' W).
- (7) Within 160 km of Clear AFS, AK (64° 17' N, 149° 10' W); Concrete, ND (48° 43' N, 97° 54' W); and Otis AFB, MA (41° 45' N, 70° 32' W).
 - (b) In the sub-band 420-430 MHz, the amateur service is not allocated north of Line A (def. § 2.1).

US271 The use of the band 17.3-17.8 GHz by the fixed-satellite service (Earth-to-space) is limited to feeder links for broadcasting-satellite service.

US273 In the bands 74.6-74.8 MHz and 75.2-75.4 MHz, stations in the fixed and mobile services are limited to a maximum power of 1 watt from the transmitter into the antenna transmission line.

US275 The band 902-928 MHz is allocated on a secondary basis to the amateur service subject to not causing harmful interference to the operations of Federal stations authorized in this band or to Location and Monitoring Service (LMS) systems. Stations in the amateur service must tolerate any interference from the operations of industrial, scientific, and medical (ISM) devices, LMS systems, and the operations of Federal stations authorized in this band. Further, the amateur service is prohibited in those portions of Texas and New Mexico bounded on the south by latitude 31° 41' North, on the east by longitude 104° 11' West, and on the north by latitude 34° 30' North, and on the west by longitude 107° 30' West; in addition, outside this area but within 150 miles of these boundaries of White Sands Missile Range the service is restricted to a maximum transmitter peak envelope power output of 50 watts.

US276 Except as otherwise provided for herein, use of the band 2360-2395 MHz by the mobile service is limited to aeronautical telemetering and associated telecommand operations for flight testing of aircraft, missiles or major components thereof. The following three frequencies are shared on a co-equal basis by Federal and non-Federal stations for telemetering and associated telecommand operations of expendable and reusable launch vehicles, whether or not such operations involve flight testing: 2364.5 MHz, 2370.5 MHz, and 2382.5 MHz. All other mobile telemetering uses shall not cause harmful interference to, or claim protection from interference from, the above uses.

US278 In the bands 22.55-23.55 GHz and 32.3-33 GHz, non-geostationary inter-satellite links may operate on a secondary basis to geostationary inter-satellite links.

US279 The frequency 2182 kHz may be authorized to fixed stations associated with the maritime mobile service for the sole purpose of transmitting distress calls and distress traffic, and urgency and safety signals and messages.

US281 In the band 25070-25210 kHz, non-Federal stations in the Industrial/Business Pool shall not cause harmful interference to, and must accept interference from, stations in the maritime mobile service operating in accordance with the Table of Frequency Allocations.

US282 In the band 4650-4700 kHz, frequencies may be authorized for non-Federal communication with helicopters in support of off-shore drilling operations on the condition that harmful interference will not be caused to services operating in accordance with the Table of Frequency Allocations.

US283 In the bands 2850-3025 kHz, 3400-3500 kHz, 4650-4700 kHz, 5450-5680 kHz, 6525-6685 kHz, 10005-10100 kHz, 11275-11400 kHz, 13260-13360 kHz, and 17900-17970 kHz, frequencies may be authorized for non-Federal flight test purposes on the condition that harmful interference will not be caused to services operating in accordance with the Table of Frequency Allocations.

US285 Under exceptional circumstances, the carrier frequencies 2635 kHz, 2638 kHz, and 2738 kHz may be authorized to coast stations.

US288 In the territorial waters of the United States, the preferred frequencies for use by on-board communication stations shall be 457.525 MHz, 457.550 MHz, 457.575 MHz and 457.600 MHz paired, respectively, with 467.750 MHz, 467.775 MHz, 467.800 MHz and 467.825 MHz. Where needed, equipment designed for 12.5 kHz channel spacing using also the additional frequencies 457.5375 MHz, 457.5625 MHz, 467.5375 MHz and 467.5625 MHz may be introduced for on-board communications. The characteristics of the equipment used shall conform to those specified in Recommendation ITU-R M.1174-2.

US289 In the bands 460-470 MHz and 1690-1695 MHz, the following provisions shall apply:

- (a) In the band 460-470 MHz, space stations in the Earth exploration-satellite service (EESS) may be authorized for space-to-Earth transmissions on a secondary basis with respect to the fixed and mobile services. When operating in the meteorological-satellite service, such stations shall be protected from harmful interference from other EESS applications. The power flux density produced at the Earth's surface by any space station in this band shall not exceed -152 dBW/m²/4 kHz.
- (b) In the band 1690-1695 MHz, EESS applications, other than the meteorological-satellite service, may also be used for space-to-Earth transmissions subject to not causing harmful interference to stations operating in accordance with the Table of Frequency Allocations.

US296 In the bands designated for ship wide-band telegraphy, facsimile and special transmission systems, the following assignable frequencies are available to non-Federal stations on a shared basis with Federal stations: 2070.5 kHz, 2072.5 kHz, 2074.5 kHz, 2076.5 kHz, 4154 kHz, 4170 kHz, 6235 kHz, 6259 kHz, 8302 kHz, 8338 kHz, 12370

kHz, 12418 kHz, 16551 kHz, 16615 kHz, 18848 kHz, 18868 kHz, 22182 kHz, 22238 kHz, 25123 kHz, and 25159 kHz.

US297 The bands 47.2-49.2 GHz and 81-82.5 GHz are also available for feeder links for the broadcasting-satellite service.

US298 The assigned frequencies 27.555, 27.615, 27.635, 27.655, 27.765, and 27.860 MHz are available for use by forest product licensees on a secondary basis to Federal operations including experimental stations. Non-Federal operations on these frequencies will not exceed 150 watts output power and are limited to the states of Washington, Oregon, Maine, North Carolina, South Carolina, Tennessee, Georgia, Florida, Alabama, Mississippi, Louisiana, and Texas (eastern portion).

US299 In Alaska, the band 1615-1705 kHz is also allocated to the maritime mobile and Alaska fixed services on a secondary basis to Region 2 broadcast operations.

US300 The frequencies 169.445, 169.505, 169.545, 169.575, 169.605, 169.995, 170.025, 170.055, 170.245, 170.305, 171.045, 171.075, 171.105, 171.845, 171.875, and 171.905 MHz are available for wireless microphone operations on a secondary basis to Federal and non-Federal operations. On center frequencies 169.575 MHz, 170.025 MHz, 171.075 MHz, and 171.875 MHz, the emission bandwidth shall not exceed 200 kHz. On the other center frequencies, the emission bandwidth shall not exceed 54 kHz.

US301 Except as provided in NG30, broadcast auxiliary stations licensed as of November 21, 1984, to operate in the band 942-944 MHz may continue to operate on a co-equal primary basis to other stations and services operating in the band in accordance with the Table of Frequency Allocations.

US303 In the band 2285-2290 MHz, non-Federal space stations in the space research, space operations and Earth exploration-satellite services may be authorized to transmit to the Tracking and Data Relay Satellite System subject to such conditions as may be applied on a case-by-case basis. Such transmissions shall not cause harmful interference to authorized Federal stations. The power flux-density at the Earth's surface from such non-Federal stations shall not exceed -144 to -154 dBW/m²/4 kHz, depending on angle of arrival, in accordance with ITU Radio Regulation 21.16.

US307 The band 5150-5216 MHz is also allocated to the fixed-satellite service (space-to-Earth) for feeder links in conjunction with the radiodetermination-satellite service operating in the bands 1610-1626.5 MHz and 2483.5-2500 MHz. The total power flux-density at the Earth's surface shall in no case exceed -159 dBW/m² per 4 kHz for all angles of arrival.

US308 In the bands 1549.5-1558.5 MHz and 1651-1660 MHz, those requirements of the aeronautical mobile-satellite (R) service that cannot be accommodated in the bands 1545-1549.5 MHz, 1558.5-1559 MHz, 1646.5-1651 MHz and 1660-1660.5 MHz shall have priority access with real-time preemptive capability for communications in the mobile-satellite service. Systems not interoperable with the aeronautical mobile-satellite (R) service shall operate on a secondary basis. Account shall be taken of the priority of safety-related communications in the mobile-satellite service.

US309 In the bands 1545-1559 MHz, transmissions from terrestrial aeronautical stations directly to aircraft stations, or between aircraft stations, in the aeronautical mobile (R) service are also authorized when such transmissions are used to extend or supplement the satellite-to-aircraft links. In the band 1646.5-1660.5 MHz, transmissions from aircraft stations in the aeronautical mobile (R) service directly to terrestrial aeronautical stations, or between aircraft stations, are also authorized when such transmissions are used to extend or supplement the aircraft-to-satellite links.

US310 In the band 14.896-15.121 GHz, non-Federal space stations in the space research service may be authorized on a secondary basis to transmit to Tracking and Data Relay Satellites subject to such conditions as may be applied on a case-by-case basis. Such transmissions shall not cause harmful interference to authorized Federal stations. The power flux-density (pfd) produced by such non-Federal stations at the Earth's surface in any 1 MHz band for all conditions and methods of modulation shall not exceed:

```
\begin{array}{lll} -124 \; dB(W/m^2) & \text{for} & 0^\circ < \theta < 5^\circ \\ -124 + (\theta - 5)/2 \; dB(W/m^2) & \text{for} & 5^\circ < \theta < 25^\circ \\ -114 \; dB(W/m^2) & \text{for} & 25^\circ < \theta < 90^\circ \end{array}
```

where θ is the angle of arrival of the radio-frequency wave (degrees above the horizontal). These limits relate to the pfd and angles of arrival which would be obtained under free-space propagation conditions.

- US312 The frequency 173.075 MHz may also be authorized on a primary basis to non-Federal stations in the Public Safety Radio Pool, limited to police licensees, for stolen vehicle recovery systems (SVRS). As of May 27, 2005, new SVRS licenses shall be issued for an authorized bandwidth not to exceed 12.5 kHz. Stations that operate as part of a stolen vehicle recovery system that was authorized and in operation prior to May 27, 2005 may operate with an authorized bandwidth not to exceed 20 kHz until May 27, 2019. After that date, all SVRS shall operate with an authorized bandwidth not to exceed 12.5 kHz.
- **US315** In the bands 1530-1544 MHz and 1626.5-1645.5 MHz, maritime mobile-satellite distress and safety communications, *e.g.*, GMDSS, shall have priority access with real-time preemptive capability in the mobile-satellite service. Communications of mobile-satellite system stations not participating in the GMDSS shall operate on a secondary basis to distress and safety communications of stations operating in the GMDSS. Account shall be taken of the priority of safety-related communications in the mobile-satellite service.
- **US316** The band 2900-3000 MHz is also allocated to the meteorological aids service on a primary basis for Federal use. Operations in this service are limited to Next Generation Weather Radar (NEXRAD) systems where accommodation in the band 2700-2900 MHz is not technically practical and are subject to coordination with existing authorized stations.
- **US319** In the bands 137-138 MHz, 148-149.9 MHz, 149.9-150.05 MHz, 399.9-400.05 MHz, 400.15-401 MHz, 1610-1626.5 MHz, and 2483.5-2500 MHz, Federal stations in the mobile-satellite service shall be limited to earth stations operating with non-Federal space stations.
- **US320** The use of the bands 137-138 MHz, 148-150.05 MHz, 399.9-400.05 MHz, and 400.15-401 MHz by the mobile-satellite service is limited to non-voice, non-geostationary satellite systems and may include satellite links between land earth stations at fixed locations.
- US323 In the band 148-149.9 MHz, no individual mobile earth station shall transmit on the same frequency being actively used by fixed and mobile stations and shall transmit no more than 1% of the time during any 15 minute period; except, individual mobile earth stations in this band that do not avoid frequencies actively being used by the fixed and mobile services shall not exceed a power density of -16 dBW/4 kHz and shall transmit no more than 0.25% of the time during any 15 minute period. Any single transmission from any individual mobile earth station operating in this band shall not exceed 450 ms in duration and consecutive transmissions from a single mobile earth station on the same frequency shall be separated by at least 15 seconds. Land earth stations in this band shall be subject to electromagnetic compatibility analysis and coordination with terrestrial fixed and mobile stations.
- **US324** In the band 400.15-401 MHz, Federal and non-Federal satellite systems shall be subject to electromagnetic compatibility analysis and coordination.
- **US325** In the band 148-149.9 MHz fixed and mobile stations shall not claim protection from land earth stations in the mobile-satellite service that have been previously coordinated; Federal fixed and mobile stations exceeding 27 dBW EIRP, or an emission bandwidth greater than 38 kHz, will be coordinated with existing mobile-satellite service space stations.
- **US327** The band 2310-2360 MHz is allocated to the broadcasting-satellite service (sound) and complementary terrestrial broadcasting service on a primary basis. Such use is limited to digital audio broadcasting and is subject to the provisions of Resolution 528.
- **US334** In the bands between 17.7 GHz and 20.2 GHz, the following provisions shall apply:
- (a) In the bands between 17.8 GHz and 20.2 GHz, Federal space stations in both geostationary (GSO) and non-geostationary satellite orbits (NGSO) and associated earth stations in the fixed-satellite service (FSS) (space-to-Earth) may be authorized on a primary basis. For a Federal GSO FSS network to operate on a primary basis, the space station shall be located outside the arc, measured from east to west, 70-120° West longitude. Coordination between Federal FSS systems and non-Federal space and terrestrial systems operating in accordance with the United States Table of Frequency Allocations is required.
- (b) In the bands between 17.8 GHz and 20.2 GHz, Federal earth stations operating with Federal space stations shall be authorized on a primary basis only in the following areas: Denver, Colorado; Washington, DC; San Miguel, California; and Guam. Prior to the commencement of non-Federal terrestrial operations in these areas, the FCC shall coordinate with NTIA all applications for new stations and modifications to existing stations as specified in 47 CFR 1.924(f), 74.32, and 78.19(f). In the band 17.7-17.8 GHz, the FCC shall also coordinate with NTIA all applications

for new stations and modifications to existing stations that support the operations of Multichannel Video Programming Distributors (MVPD) in these areas, as specified in the aforementioned regulations.

- (c) In the bands between 17.8 GHz and 19.7 GHz, the power flux-density (pfd) at the surface of the Earth produced by emissions from a Federal GSO space station or from a Federal space station in a NGSO constellation of 50 or fewer satellites, for all conditions and for all methods of modulation, shall not exceed the following values in any 1 MHz band:
 - (1) -115 dB(W/m²) for angles of arrival above the horizontal plane (δ) between 0° and 5°,
 - (2) $-115 + 0.5(\delta 5) dB(W/m^2)$ for δ between 5° and 25° , and
 - (3) -105 dB(W/m²) for δ between 25° and 90°.
- (d) In the bands between 17.8 GHz and 19.3 GHz, the pfd at the surface of the Earth produced by emissions from a Federal space station in an NGSO constellation of 51 or more satellites, for all conditions and for all methods of modulation, shall not exceed the following values in any 1 MHz band:
 - (1) -115 X dB(W/m²) for δ between 0° and 5° ,
 - (2) $-115 X + ((10 + X)/20)(\delta 5) dB(W/m^2)$ for δ between 5° and 25° , and
- (3) -105 dB(W/m²) for δ between 25° and 90°; where X is defined as a function of the number of satellites, n, in an NGSO constellation as follows:

```
For n \le 288, X = (5/119) (n - 50) dB; and For n > 288, X = (1/69) (n + 402) dB.
```

US337 In the band 13.75-13.8 GHz, the FCC shall coordinate earth stations in the fixed-satellite service with NTIA on a case-by-case basis in order to minimize harmful interference to the Tracking and Data Relay Satellite System's forward space-to-space link (TDRSS forward link-to-LEO).

US338A In the band 1435-1452 MHz, operators of aeronautical telemetry stations are encouraged to take all reasonable steps to ensure that the unwanted emissions power does not exceed -28 dBW/27 MHz in the band 1400-1427 MHz. Operators of aeronautical telemetry stations that do not meet this limit shall first attempt to operate in the band 1452-1525 MHz prior to operating in the band 1435-1452 MHz.

US340 The band 2-30 MHz is available on a non-interference basis to Federal and non-Federal maritime and aeronautical stations for the purposes of measuring the quality of reception on radio channels. See 47 CFR 87.149 for the list of protected frequencies and bands within this frequency range. Actual communications shall be limited to those frequencies specifically allocated to the maritime mobile and aeronautical mobile services.

US342 In making assignments to stations of other services to which the bands:

13360-13410 kHz	42.77-42.87 GHz*
25550-25670 kHz	43.07-43.17 GHz*
37.5-38.25 MHz	43.37-43.47 GHz*
322-328.6 MHz*	48.94-49.04 GHz*
1330-1400 MHz*	76-86 GHz
1610.6-1613.8 MHz*	92-94 GHz
1660-1660.5 MHz*	94.1-100 GHz
1668.4-1670 MHz*	102-109.5 GHz
3260-3267 MHz*	111.8-114.25 GHz
3332-3339 MHz*	128.33-128.59 GHz*
3345.8-3352.5 MHz*	129.23-129.49 GHz*
4825-4835 MHz*	130-134 GHz
4950-4990 MHz	136-148.5 GHz
6650-6675.2 MHz*	151.5-158.5 GHz
14.47-14.5 GHz*	168.59-168.93 GHz*
22.01-22.21 GHz*	171.11-171.45 GHz*
22.21-22.5 GHz	172.31-172.65 GHz*
22.81-22.86 GHz*	173.52-173.85 GHz*

23.07-23.12 GHz*	195.75-196.15 GHz*
31.2-31.3 GHz	209-226 GHz
36.43-36.5 GHz*	241-250 GHz
42.5-43.5 GHz	252-275 GHz

are allocated (*indicates radio astronomy use for spectral line observations), all practicable steps shall be taken to protect the radio astronomy service from harmful interference. Emissions from spaceborne or airborne stations can be particularly serious sources of interference to the radio astronomy service (*see* ITU *Radio Regulations* at Nos. 4.5 and 4.6 and Article 29).

US343 In the mobile service, the frequencies between 1435 and 1525 MHz will be assigned for aeronautical telemetry and associated telecommand operations for flight testing of manned or unmanned aircraft and missiles, or their major components. Permissible usage includes telemetry associated with launching and reentry into the Earth's atmosphere as well as any incidental orbiting prior to reentry of manned objects undergoing flight tests. The following frequencies are shared on a co-equal basis with flight telemetering mobile stations: 1444.5, 1453.5, 1501.5, 1515.5, and 1524.5 MHz.

US344 In the band 5091-5250 MHz, the FCC shall coordinate earth stations in the fixed-satellite service (Earth-to-space) with NTIA (see Recommendation ITU-R S.1342). In order to better protect the operation of the international standard system (microwave landing system) in the band 5000-5091 MHz, non-Federal tracking and telecommand operations should be conducted in the band 5150-5250 MHz.

US346 Except as provided for below and by US222, Federal use of the band 2025-2110 MHz by the space operation service (Earth-to-space), Earth exploration-satellite service (Earth-to-space), and space research service (Earth-to-space) shall not constrain the deployment of the Television Broadcast Auxiliary Service, the Cable Television Relay Service, or the Local Television Transmission Service. To facilitate compatible operations between non-Federal terrestrial receiving stations at fixed sites and Federal earth station transmitters, coordination is required. To facilitate compatible operations between non-Federal terrestrial transmitting stations and Federal spacecraft receivers, the terrestrial transmitters in the band 2025-2110 MHz shall not be high-density systems (see Recommendations ITU-R SA.1154 and ITU-R F.1247). Military satellite control stations at the following sites shall operate on a co-equal, primary basis with non-Federal operations:

Facility	Coor	rdinates
Naval Satellite Control Network, Prospect Harbor, ME	44° 24' 16" N	068° 00' 46" W
New Hampshire Tracking Station, New Boston AFS, NH	42° 56' 52" N	071° 37' 36" W
Eastern Vehicle Check-out Facility & GPS Ground Antenna &	28° 29' 09" N	080° 34' 33" W
Monitoring Station, Cape Canaveral, FL		
Buckley AFB, CO	39° 42' 55" N	104° 46′ 36″ W
Colorado Tracking Station, Schriever AFB, CO	38° 48' 21" N	104° 31' 43" W
Kirtland AFB, NM	34° 59' 46" N	106° 30' 28" W
Camp Parks Communications Annex, Pleasanton, CA	37° 43′ 51″ N	121° 52' 50" W
Naval Satellite Control Network, Laguna Peak, CA	34° 06′ 31″ N	119° 03' 53" W
Vandenberg Tracking Station, Vandenberg AFB, CA	34° 49' 21" N	120° 30' 07" W
Hawaii Tracking Station, Kaena Pt, Oahu, HI	21° 33' 44" N	158° 14' 31" W
Guam Tracking Stations, Anderson AFB, and Naval CTS, Guam	13° 36' 54" N	144° 51' 18" E

US347 In the band 2025-2110 MHz, non-Federal Earth-to-space and space-to-space transmissions may be authorized in the space research and Earth exploration-satellite services subject to such conditions as may be applied on a case-by-case basis. Such transmissions shall not cause harmful interference to Federal and non-Federal stations operating in accordance with the Table of Frequency Allocations.

US349 The band 3650-3700 MHz is also allocated to the Federal radiolocation service on a non-interference basis for use by ship stations located at least 44 nautical miles in off-shore ocean areas on the condition that harmful interference is not caused to non-Federal operations.

US350 In the band 1427-1432 MHz, Federal use of the land mobile service and non-Federal use of the fixed and land mobile services is limited to telemetry and telecommand operations as described further:

- (a) *Medical operations*. The use of the band 1427-1432 MHz for medical telemetry and telecommand operations (medical operations) shall be authorized for both Federal and non-Federal stations.
- (1) Medical operations shall be authorized in the band 1427-1429.5 MHz in the United States and its insular areas, except in the following locations: Austin/Georgetown, Texas; Detroit and Battle Creek, Michigan; Pittsburgh, Pennsylvania; Richmond/Norfolk, Virginia; Spokane, Washington; and Washington DC metropolitan area (collectively, the "carved-out" locations). See Section 47 C.F.R. 90.259(b)(4) for a detailed description of these areas.
 - (2) In the carved-out locations, medical operations shall be authorized in the band 1429-1431.5 MHz.
- (3) Medical operations may operate on frequencies in the band 1427-1432 MHz other than those described in paragraphs (a)(1) and (2) only if the operations were registered with a designated frequency coordinator prior to April 14, 2010.
- (b) *Non-medical operations*. The use of the band 1427-1432 MHz for non-medical telemetry and telecommand operations (non-medical operations) shall be limited to non-Federal stations.
- (1) Non-medical operations shall be authorized on a secondary basis to the Wireless Medical Telemetry Service (WMTS) in the band 1427-1429.5 MHz and on a primary basis in the band 1429.5-1432 MHz in the United States and its insular areas, except in the carved-out locations.
- (2) In the carved-out locations, non-medical operations shall be authorized on a secondary basis in the band 1429-1431.5 MHz and on a primary basis in the bands 1427-1429 MHz and 1431.5-1432 MHz.
- **US353** In the bands 56.24-56.29 GHz, 58.422-58.472 GHz, 59.139-59.189 GHz, 59.566-59.616 GHz, 60.281-60.331 GHz, 60.41-60.46 GHz, and 62.461-62.511 GHz, space-based radio astronomy observations may be made on an unprotected basis.
- **US354** In the band 58.422-58.472 GHz, airborne stations and space stations in the space-to-Earth direction shall not be authorized.
- **US356** In the band 13.75-14 GHz, an earth station in the fixed-satellite service shall have a minimum antenna diameter of 4.5 m and the e.i.r.p. of any emission should be at least 68 dBW and should not exceed 85 dBW. In addition the e.i.r.p., averaged over one second, radiated by a station in the radiolocation service shall not exceed 59 dBW. Receiving space stations in the fixed-satellite service shall not claim protection from radiolocation transmitting stations operating in accordance with the United States Table of Frequency Allocations. ITU Radio Regulation No. 5.43A does not apply.
- **US357** In the band 13.75-14 GHz, geostationary space stations in the space research service for which information for advance publication has been received by the ITU Radiocommunication Bureau (Bureau) prior to 31 January 1992 shall operate on an equal basis with stations in the fixed-satellite service; after that date, new geostationary space stations in the space research service will operate on a secondary basis. Until those geostationary space stations in the space research service for which information for advance publication has been received by the Bureau prior to 31 January 1992 cease to operate in this band:
- a) the e.i.r.p. density of emissions from any earth station in the fixed-satellite service operating with a space station in geostationary-satellite orbit shall not exceed 71 dBW in any 6 MHz band from 13.77 to 13.78 GHz;
- b) the e.i.r.p. density of emissions from any earth station in the fixed-satellite service operating with a space station in non-geostationary-satellite orbit shall not exceed 51 dBW in any 6 MHz band from 13.77 to 13.78 GHz.

Automatic power control may be used to increase the e.i.r.p. density in any 6 MHz band in these frequency ranges to compensate for rain attenuation, to the extent that the power flux-density at the fixed-satellite service space station does not exceed the value resulting from use by an earth station of an e.i.r.p. of 71 dBW or 51 dBW, as appropriate, in any 6 MHz band in clear-sky conditions.

US359 In the band 15.43-15.63 GHz, use of the fixed-satellite service (Earth-to-space) is limited to non-Federal feeder links of non-geostationary systems in the mobile-satellite service. The FCC shall coordinate earth stations in this band with NTIA (see Annex 3 of Recommendation ITU-R S.1340).

US360 The band 33-36 GHz is also allocated to the fixed-satellite service (space-to-Earth) on a primary basis for Federal use. Coordination between Federal fixed-satellite service systems and non-Federal systems operating in accordance with the United States Table of Frequency Allocations is required.

US362 The band 1670-1675 MHz is allocated to the meteorological-satellite service (space-to-Earth) on a primary basis for Federal use. Earth station use of this allocation is limited to Wallops Island, VA (37° 56' 44" N, 75° 27' 37" W), Fairbanks, AK (64° 58' 22" N, 147° 30' 04" W), and Greenbelt, MD (39° 00' 02" N, 76° 50' 29" W). Applicants for non-Federal stations within 100 kilometers of the Wallops Island or Fairbanks coordinates and within 65 kilometers of the Greenbelt coordinates shall notify NOAA in accordance with the procedures specified in 47 CFR 1.924.

US364 Consistent with US18, stations may be authorized on a primary basis in the band 285-325 kHz for the specific purpose of transmitting differential global positioning system information.

US378 In the band 1710-1755 MHz, the following provisions apply:

- (a) Federal fixed and tactical radio relay stations may operate indefinitely on a primary basis within 80 km of Cherry Point, NC (34° 58' N, 76° 56' W) and Yuma, AZ (32° 32' N, 113° 58' W).
- (b) Federal fixed and tactical radio relay stations shall operate on a secondary basis to primary non-Federal operations at the 14 sites listed below:

80 km radius of operation centered on:		
State	Location	Coordinates
CA	China Lake	35° 41' N 117° 41' W
CA	Pacific Missile Test Range/Point Mugu	34° 07' N 119° 30' W
FL	Eglin AFB	30° 29' N 086° 31' W
MD	Patuxent River	38° 17' N 076° 25' W
NM	White Sands Missile Range	33° 00' N 106° 30' W
NV	Nellis AFB	36° 14' N 115° 02' W
UT	Hill AFB	41° 07' N 111° 58' W
50 km radius of operation centered on:		
AL	Fort Rucker	31° 13' N 085° 49' W
CA	Fort Irwin	35° 16' N 116° 41' W
GA	Fort Benning	32° 22' N 084° 56' W
GA	Fort Stewart	31° 52' N 081° 37' W
KY	Fort Campbell	36° 41' N 087° 28' W
NC	Fort Bragg	35° 09' N 079° 01' W
WA	Fort Lewis	47° 05' N 122° 36' W

- (c) In the sub-band 1710-1720 MHz, precision guided munitions shall operate on a primary basis until inventory is exhausted or until December 31, 2008, whichever is earlier.
- (d) All other Federal stations in the fixed and mobile services shall operate on a primary basis until reaccommodated in accordance with the Commercial Spectrum Enhancement Act.

US379 In the band 55.78-56.26 GHz, in order to protect stations in the Earth exploration-satellite service (passive), the maximum power density delivered by a transmitter to the antenna of a fixed service station is limited to -28.5 dB(W/MHz).

US380 In the bands 1525-1544 MHz, 1545-1559 MHz, 1610-1645.5 MHz, 1646.5-1660.5 MHz, and 2483.5-2500 MHz, a non-Federal licensee in the mobile-satellite service (MSS) may also operate an ancillary terrestrial component in conjunction with its MSS network, subject to the Commission's rules for ancillary terrestrial components and subject to all applicable conditions and provisions of its MSS authorization.

US382 In the band 39.5-40 GHz, Federal earth stations in the mobile-satellite service (space-to-Earth) shall not claim protection from non-Federal stations in the fixed and mobile services. ITU Radio Regulation No. 5.43A does not apply.

US384 In the band 401-403 MHz, the non-Federal Earth exploration-satellite (Earth-to-space) and meteorological-satellite (Earth-to-space) services are limited to earth stations transmitting to Federal space stations.

US385 Radio astronomy observations may be made in the bands 1350-1400 MHz, 1718.8-1722.2 MHz, and 4950-4990 MHz on an unprotected basis, and in the band 2655-2690 MHz on a secondary basis, at the following radio astronomy observatories:

Allen Telescope Array, Hat Creek, CA	Rectangle between latitudes	s 40° 00' N and 42° 00' N and
1	between longitudes 120° 15'	
NASA Goldstone Deep Space	80 kilometers (50 mile) radiu	s centered on 35° 20' N, 116° 53'
Communications Complex, Goldstone, CA	W.	
National Astronomy and Ionosphere	Rectangle between latitude	s 17° 30' N and 19° 00' N and
Center, Arecibo, PR	between longitudes 65° 10' V	V and 68° 00' W.
National Radio Astronomy Observatory,	Rectangle between latitude	s 32° 30' N and 35° 30' N and
Socorro, NM	between longitudes 106° 00'	W and 109° 00' W.
National Radio Astronomy Observatory,	National Radio Astronomy Observatory, Rectangle between latitudes 37° 30'N and 39° 15'N a	
Green Bank, WV	between longitudes 78° 30' V	V and 80° 30' W.
National Radio Astronomy Observatory,	80 kilometer radius centered	on:
Very Long Baseline Array Stations	North latitude	West longitude
Brewster, WA	48° 08'	119° 41'
Fort Davis, TX	30° 38'	103° 57'
Hancock, NH	42° 56'	71° 59'
Kitt Peak, AZ	31° 57'	111° 37'
Los Alamos, NM	35° 47'	106° 15'
Mauna Kea, HI	19° 48'	155° 27'
North Liberty, IA	41° 46'	91° 34'
Owens Valley, CA	37° 14'	118° 17'
Pie Town, NM	34° 18'	108° 07'
Saint Croix, VI	17° 45'	64° 35'
Owens Valley Radio Observatory, Big	Big Two contiguous rectangles, one between latitudes 36° 00' N and	
Pine, CA	37° 00' N and between longitudes 117° 40' W and 118° 30' W	
	and the second between latit	udes 37° 00' N and 38° 00' N and
	between longitudes 118° 00'	W and 118° 50' W.

⁽a) In the bands 1350-1400 MHz and 4950-4990 MHz, every practicable effort will be made to avoid the assignment of frequencies to stations in the fixed and mobile services that could interfere with radio astronomy observations within the geographic areas given above. In addition, every practicable effort will be made to avoid assignment of frequencies in these bands to stations in the aeronautical mobile service which operate outside of those geographic areas, but which may cause harmful interference to the listed observatories. Should such assignments result in harmful interference to these observatories, the situation will be remedied to the extent practicable.

(b) In the band 2655-2690 MHz, for radio astronomy observations performed at the locations listed above, licensees are urged to coordinate their systems through the Electromagnetic Spectrum Management Unit, Division of Astronomical Sciences, National Science Foundation, Room 1030, 4201 Wilson Blvd., Arlington, VA 22230.

US389 In the bands 71-76 GHz and 81-86 GHz, stations in the fixed, mobile, and broadcasting services shall not cause harmful interference to, nor claim protection from, Federal stations in the fixed-satellite service at any of the following 28 military installations:

Military Installation	State	Nearby city	
-----------------------	-------	-------------	--

Redstone Arsenal	AL	Huntsville
Fort Huachuca	AZ	Sierra Vista
Yuma Proving Ground	ΑZ	Yuma
Beale AFB	CA	Marysville
Camp Parks Reserve Forces Training Area	CA	Dublin
China Lake Naval Air Weapons Station	CA	Ridgecrest
Edwards AFB	CA	Rosamond
Fort Irwin	CA	Barstow
Marine Corps Air Ground Combat Center	CA	Twentynine Palms
Buckley AFB	CO	Aurora (Denver)
Schriever AFB	CO	Colorado Springs
Fort Gordon	GA	Augusta
Naval Satellite Operations Center	GU	Finegayan (Guam)
Naval Computer and Telecommunications Area Master Station,		
Pacific	HI	Wahiawa (Oahu Is.)
Fort Detrick	MD	Frederick
Nellis AFB	NV	Las Vegas
Nevada Test Site	NV	Amargosa Valley
Tonapah Test Range Airfield	NV	Tonapah
Cannon AFB	NM	Clovis
White Sands Missile Range	NM	White Sands
Dyess AFB	TX	Abilene
Fort Bliss	TX	El Paso
Fort Sam Houston	TX	San Antonio
Goodfellow AFB	TX	San Angelo
Kelly AFB	TX	San Antonio
Utah Test and Training Range	UT	
Fort Belvoir	VA	Alexandria
Naval Satellite Operations Center	VA	Chesapeake

US390 Federal stations in the space research service (active) operating in the band 5350-5460 MHz shall not cause harmful interference to, nor claim protection from, Federal and non-Federal stations in the aeronautical radionavigation service nor Federal stations in the radiolocation service.

US391 In the band 2495-2500 MHz, the mobile-satellite service (space-to-Earth) shall not receive protection from non-Federal stations in the fixed and mobile except aeronautical mobile services operating in that band.

US397 In the band 432-438 MHz, the Earth exploration-satellite service (active) is allocated on a secondary basis for Federal use. Stations in the Earth exploration-satellite service (active) shall not be operated within line-of-sight of the United States except for the purpose of short duration pre-operational testing. Operations under this allocation shall not cause harmful interference to, nor claim protection from, any other services allocated in the band 432-438 MHz in the United States, including secondary services and the amateur-satellite service.

US402 In the band 17.3-17.7 GHz, existing Federal satellites and associated earth stations in the fixed-satellite service (Earth-to-space) are authorized to operate on a primary basis in the frequency bands and areas listed below. Receiving earth stations in the broadcasting-satellite service within the bands and areas listed below shall not claim protection from Federal earth stations in the fixed-satellite service.

- (a) 17.600-17.700 GHz for stations within a 120 km radius of 38° 49' N latitude and 76° 52' W longitude.
- (b) 17.375-17.475 GHz for stations within a 160 km radius of 39° 42' N latitude and 104° 45' W longitude.

US433 In the band 3550-3650 MHz, the following provisions shall apply to Federal use of the aeronautical radionavigation (ground-based) and radiolocation services and to non-Federal use of the fixed and mobile except aeronautical mobile services:

(a) Non-Federal stations in the fixed and mobile except aeronautical mobile services are restricted to stations in the Citizens Broadband Radio Service and shall not cause harmful interference to, or claim protection from,

Federal stations in the aeronautical radionavigation (ground-based) and radiolocation services at the locations listed at: ntia.doc.gov/category/3550-3650-mhz. New and modified federal stations shall be allowed at current or new locations, subject only to approval through the National Telecommunications and Information Administration frequency assignment process with new locations added to the list at: ntia.doc.gov/category/3550-3650-mhz. Coordination of the Federal stations with Citizens Broadband Radio Service licensees or users is not necessary. Federal operations, other than airborne radiolocation systems, shall be protected consistent with the procedures set forth in 47 CFR 96.15 and 96.67.

- (b) Non-federal fixed and mobile stations shall not claim protection from federal airborne radar systems.
- (c) Federal airborne radar systems shall not claim protection from non-Federal stations in the fixed and mobile except aeronautical mobile services operating in the band.
- **US444** The frequency band 5030-5150 MHz is to be used for the operation of the international standard system (microwave landing system) for precision approach and landing. In the frequency band 5030-5091 MHz, the requirements of this system shall have priority over other uses of this band. For the use of the frequency band 5091-5150 MHz, US444A and Resolution 114 (Rev.WRC-12) of the ITU *Radio Regulations* apply.
- **US444A** The band 5091-5150 MHz is also allocated to the fixed-satellite service (Earth-to-space) on a primary basis for non-Federal use. This allocation is limited to feeder links of non-geostationary satellite systems in the mobile-satellite service and is subject to coordination under No. 9.11A of the ITU *Radio Regulations*. In the band 5091-5150 MHz, the following conditions also apply:
- (a) Prior to January 1, 2018, the use of the band 5091-5150 MHz by feeder links of non-geostationary-satellite systems in the mobile-satellite service shall be made in accordance with Resolution 114 (Rev.WRC-12);
- (b) After January 1, 2016, no new assignments shall be made to earth stations providing feeder links of non-geostationary mobile-satellite systems; and
- (c) After January 1, 2018, the fixed-satellite service will become secondary to the aeronautical radionavigation service.
- **US444B** In the band 5091-5150 MHz, the following provisions shall apply to the aeronautical mobile service:
- (a) Use is restricted to: (1) Systems operating in the aeronautical mobile (R) service (AM(R)S) in accordance with international aeronautical standards, limited to surface applications at airports, and in accordance with Resolution 748 (Rev.WRC-12) (*i.e.*, AeroMACS); and (2) Aeronautical telemetry transmissions from aircraft stations (AMT) in accordance with Resolution 418 (Rev.WRC-12).
- (b) Consistent with Radio Regulation No. 4.10, airport surface wireless systems operating in the AM(R)S have priority over AMT systems in the band.
- (c) Operators of AM(R)S and AMT systems at the following airports are urged to cooperate with each other in the exchange of information about planned deployments of their respective systems so that the prospects for compatible sharing of the band are enhanced: 1) Boeing Field/King County Intl Airport, Seattle, WA; 2) Lambert-St. Louis Intl Airport, St. Louis, MO; 3) Charleston AFB/Intl Airport, Charleston, SC; 4) Wichita Dwight D. Eisenhower National Airport, Wichita, KS; 5) Roswell Intl Air Center Airport, Roswell, NM; and 6) William P. Gwinn Airport, Jupiter, FL. Other airports may be addressed on a case-by-case basis.
- (d) Aeronautical fixed communications that are an integral part of the AeroMACS system authorized in paragraph (a)(1) are also authorized on a primary basis.
- **US475** The use of the band 9300-9500 MHz by the aeronautical radionavigation service is limited to airborne radars and associated airborne beacons. In addition, ground-based radar beacons in the aeronautical radionavigation service are permitted in the band 9300-9320 MHz on the condition that harmful interference is not caused to the maritime radionavigation service.
- **US476A** In the band 9300-9500 MHz, Federal stations in the Earth exploration-satellite service (active) and space research service (active) shall not cause harmful interference to, nor claim protection from, stations of the radionavigation and Federal radiolocation services.
- **US482** In the band 10.6-10.68 GHz, the following provisions and urgings apply:
- (a) Non-Federal use of the fixed service shall be restricted to point-to-point stations, with each station supplying not more than -3 dBW of transmitter power to the antenna, producing not more than 40 dBW of EIRP,

and radiating at an antenna main beam elevation angle of 20° or less. Licensees holding a valid authorization on August 6, 2015 to operate in this band may continue to operate as authorized, subject to proper license renewal.

(b) In order to minimize interference to the Earth exploration-satellite service (passive) receiving in this band, licensees of stations in the fixed service are urged to: (1) limit the maximum transmitter power supplied to the antenna to -15 dBW; and (2) employ automatic transmitter power control (ATPC). The maximum transmitter power supplied to the antenna of stations using ATPC may be increased by a value corresponding to the ATPC range, up to a maximum of -3 dBW.

US519 The band 18-18.3 GHz is also allocated to the meteorological-satellite service (space-to-Earth) on a primary basis. Its use is limited to geostationary satellites and shall be in accordance with the provisions of Article 21, Table 21-4 of the ITU *Radio Regulations*.

US532 In the bands 21.2-21.4 GHz, 22.21-22.5 GHz, and 56.26-58.2 GHz, the space research and Earth exploration-satellite services shall not receive protection from the fixed and mobile services operating in accordance with the Table of Frequency Allocations.

US550A In the band 36-37 GHz, the following provisions shall apply:

- (a) For stations in the mobile service, the transmitter power supplied to the antenna shall not exceed -10 dBW, except that the maximum transmitter power may be increased to -3 dBW for stations used for public safety and disaster management.
- (b) For stations in the fixed service, the elevation angle of the antenna main beam shall not exceed 20° and the transmitter power supplied to the antenna shall not exceed:
 - (1) -5 dBW for hub stations of point-to-multipoint systems; or
- (2) -10 dBW for all other stations, except that the maximum transmitter power of stations using automatic transmitter power control (ATPC) may be increased by a value corresponding to the ATPC range, up to a maximum of -7 dBW.

US511E The use of the band 15.4-15.7 GHz by the radiolocation service is limited to Federal systems requiring a necessary bandwidth greater than 1600 MHz that cannot be accommodated within the band 15.7-17.3 GHz except as described below. In the band 15.4-15.7 GHz, stations operating in the radiolocation service shall not cause harmful interference to, nor claim protection from, radars operating in the aeronautical radionavigation service. Radar systems operating in the radiolocation service shall not be developed solely for operation in the band 15.4-15.7 GHz. Radar systems requiring use of the band 15.4-15.7 GHz for testing, training, and exercises may be accommodated on a case-by-case basis.

US565 The following frequency bands in the range 275-1000 GHz are identified for passive service applications:

- radio astronomy service: 275-323 GHz, 327-371 GHz, 388-424 GHz, 426-442 GHz, 453-510 GHz, 623-711 GHz, 795-909 GHz and 926-945 GHz;
- Earth exploration-satellite service (passive) and space research service (passive): 275-286 GHz, 296-306 GHz, 313-356 GHz, 361-365 GHz, 369-392 GHz, 397-399 GHz, 409-411 GHz, 416-434 GHz, 439-467 GHz, 477-502 GHz, 523-527 GHz, 538-581 GHz, 611-630 GHz, 634-654 GHz, 657-692 GHz, 713-718 GHz, 729-733 GHz, 750-754 GHz, 771-776 GHz, 823-846 GHz, 850-854 GHz, 857-862 GHz, 866-882 GHz, 905-928 GHz, 951-956 GHz, 968-973 GHz and 985-990 GHz.

The use of the range 275-1000 GHz by the passive services does not preclude use of this range by active services. This provision does not establish priority of use in the United States Table of Frequency Allocations, and does not preclude or constrain any active service use or future allocation of frequency bands in the 275-3000 GHz range.

Non-Federal Government (NG) Footnotes

(These footnotes, each consisting of the letters "NG" followed by one or more digits, denote stipulations applicable only to non-Federal operations and thus appear solely in the non-Federal Table.)

NG1 The band 535-1705 kHz is also allocated to the mobile service on a secondary basis for the distribution of

public service information from Travelers Information Stations operating in accordance with the provisions of 47 CFR 90.242 on 10 kilohertz spaced channels from 540 kHz to 1700 kHz.

NG2 Facsimile broadcasting stations may be authorized in the band 88-108 MHz.

NG3 Control stations in the domestic public mobile radio service may be authorized frequencies in the band 72-73 and 75.4-76 MHz on the condition that harmful interference will not be caused to operational fixed stations.

NG4 The use of the frequencies in the band 152.84-153.38 MHz may be authorized, in any area, to remote pickup broadcast base and mobile stations on the condition that harmful interference will not be caused to stations operating in accordance with the Table of Frequency Allocations.

NG5 In the band 535-1705 kHz, AM broadcast licensees and permittees may use their AM carrier on a secondary basis to transmit signals intended for both broadcast and non-broadcast purposes. In the band 88-108 MHz, FM broadcast licensees and permittees are permitted to use subcarriers on a secondary basis to transmit signals intended for both broadcast and non-broadcast purposes. In the bands 54-72, 76-88, 174-216, 470-608, and 614-698 MHz, TV broadcast licensees and permittees are permitted to use subcarriers on a secondary basis for both broadcast and non-broadcast purposes. Use of the band 614-698 MHz is subject to the provisions specified in NG33.

NG6 Stations in the public safety radio services authorized as of June 30, 1958, to use frequencies in the band 159.51-161.79 MHz in areas other than Puerto Rico and the Virgin Islands may continue such operation, including expansion of existing systems, on the condition that harmful interference will not be caused to stations in the services to which these bands are allocated. In Puerto Rico and the Virgin Islands this authority is limited to frequencies in the band 160.05-161.37 MHz. No new public radio service system will be authorized to operate on these frequencies.

NG7 In the bands 2000-2065, 2107-2170, and 2194-2495 kHz, fixed stations associated with the maritime mobile service may be authorized, for purposes of communication with coast stations, to use frequencies assignable to ship stations in these bands on the condition that harmful interference will not be caused to services operating in accordance with the Table of Frequency Allocations. *See* 47 CFR 80.371(a) for the list of available carrier frequencies.

NG8 In the band 472-479 kHz, non-Federal stations in the maritime mobile service that were licensed or applied for prior to July 14, 2017 may continue to operate on a primary basis, subject to periodic license renewals.

NG14TV broadcast stations authorized to operate in the bands 54-72, 76-88, 174-216, 470-608, and 614-698 MHz may use a portion of the television vertical blanking interval for the transmission of telecommunications signals, on the condition that harmful interference will not be caused to the reception of primary services, and that such telecommunications services must accept any interference caused by primary services operating in these bands. Use of the band 614-698 MHz is subject to the provisions specified in NG33.

NG16 In the bands 72-73 MHz and 75.4-76 MHz, frequencies may be authorized for mobile operations in the Industrial/Business Radio Pool, subject to not causing interference to the reception of broadcast television signals on channels 4 and 5.

NG17 Stations in the land transportation radio services authorized as of May 15, 1958 to operate on the frequency 161.61 MHz may, upon proper application, continue to be authorized for such operation, including expansion of existing systems, on the condition that harmful interference will not be caused to the operation of any authorized station in the maritime mobile service. No new land transportation radio service system will be authorized to operate on 161.61 MHz.

NG22 The frequencies 156.050 and 156.175 MHz may be assigned to stations in the maritime mobile service for commercial and port operations in the New Orleans Vessel Traffic Service (VTS) area and the frequency 156.250 MHz may be assigned to stations in the maritime mobile service for port operations in the New Orleans and Houston VTS areas.

NG28 In Puerto Rico and the United States Virgin Islands, the band 160.86-161.4 MHz is available for assignment to remote pickup broadcast stations on a shared basis with stations in the Industrial/Business Pool.

NG30 In Puerto Rico, the band 942-944 MHz is alternatively allocated to the fixed service (aural broadcast auxiliary stations).

NG32 Frequencies in the bands 454.6625-454.9875 MHz and 459.6625-459.9875 MHz may be assigned to

domestic public land and mobile stations to provide a two-way air-ground public radiotelephone service.

NG33 In the band 614-698 MHz, the following provisions shall apply:

- (a) Until July 13, 2020, stations in the broadcasting service and other authorized uses may operate as follows:
- (1) Full power and Class A television (TV) stations, i.e., broadcast TV stations, may operate on a co-equal, primary basis with stations in the fixed and mobile services until such stations terminate operations on their pre-auction television channels in accordance with § 73.3700(b)(4).
- (2) Low power TV (LPTV) and TV translator stations may operate on a secondary basis to stations in the fixed and mobile services and to broadcast TV stations, and fixed TV broadcast auxiliary stations may operate on a secondary basis to LPTV and TV translator stations, unless such stations are required to terminate their operations earlier in accordance with § 73.3700(g)(4) or § 74.602(h)(5)-(6).
- (3) Low power auxiliary stations (LPAS), including wireless assist video devices (WAVDs), may operate on a secondary basis to all other authorized stations in accordance with § 74.802(f) and § 74.870(i).
- (4) Unlicensed wireless microphones and white space devices (WSDs) may operate on a non-interference basis, unless such devices are required to terminate operations earlier in accordance with § 15.236(c)(2) or § 15.707(a)(1)-(2), (5), respectively.
- (b) After July 13, 2020, only the following types of radiofrequency devices that are authorized in paragraph (a) may continue to operate:
- (1) LPTV and TV translator stations may operate on a secondary basis to stations in the fixed and mobile services in the sub-bands 617-652 MHz and 663-698 MHz until required to terminate their operations in accordance with § 73.3700(g)(4).
- (2) LPAS may operate in the sub-band 653-657 MHz and unlicensed wireless microphones may operate in the sub-bands 614-616 MHz and 657-663 MHz.
- (3) WSDs may operate in: (i) the sub-bands 617-652 MHz and 663-698 MHz, except in those areas where their use is prohibited in accordance with §§ 15.707(a)(5) and 15.713(b)(2)(iv), and (ii) the sub-band 657-663 MHz, in accordance with § 15.707(a)(4).
- **NG34** The bands 758-775 MHz and 788-805 MHz are available for assignment to the public safety services, as described in 47 CFR part 90.
- **NG35** Frequencies in the bands 928-929 MHz, 932-932.5 MHz, 941-941.5 MHz, and 952-960 MHz may be assigned for multiple address systems and associated mobile operations on a primary basis.
- **NG41** In the band 2120-2180 MHz, the following provisions shall apply to grandfathered stations in the fixed service:
- (a) In the sub-band 2160-2162 MHz, authorizations in the Broadband Radio Service (BRS) applied for after January 16, 1992 shall be granted on a secondary basis to Advanced Wireless Services (AWS). In the band 2150-2162 MHz, all other BRS stations shall operate on a primary basis until December 9, 2021, and may continue to operate on a secondary basis thereafter, unless said facility is relocated in accordance with 47 CFR 27.1250 through 27.1255.
- (b) In the sub-band 2160-2180 MHz, fixed stations authorized pursuant to 47 CFR part 101 may continue to operate on a secondary basis to AWS.
- **NG50** In the band 10-10.5 GHz, non-Federal stations in the radiolocation service shall not cause harmful interference to the amateur service; and in the sub-band 10.45-10.5 GHz, these stations shall not cause harmful interference to the amateur-satellite service.
- **NG51** In Puerto Rico and the United States Virgin Islands, the use of band 150.8-151.49 MHz by the fixed and land mobile services is limited to stations in the Industrial/Business Pool.
- NG52 Except as otherwise provided for herein, use of the bands 10.7-11.7 GHz (space-to-Earth) and 12.75-13.25 GHz (Earth-to-space) by geostationary satellites in the fixed-satellite service (FSS) shall be limited to international systems, *i.e.*, other than domestic systems. In the sub-bands 10.95-11.2 GHz and 11.45-11.7 GHz, Earth Stations on Vessels (ESV), Vehicle-Mounted Earth Stations (VMES), and Earth Stations Aboard Aircraft (ESAA) as regulated under 47 CFR part 25 may be authorized for the reception of FSS emissions from geostationary satellites, subject to

the condition that these earth stations shall not claim protection from transmissions of non-Federal stations in the fixed service.

NG53 In the band 13.15-13.25 GHz, the following provisions shall apply:

- (a) The sub-band 13.15-13.2 GHz is reserved for television pickup (TVPU) and cable television relay service (CARS) pickup stations inside a 50 km radius of the 100 television markets delineated in 47 CFR 76.51; and outside these areas, TVPU stations, CARS stations and non-geostationary satellite orbit fixed-satellite service (NGSO FSS) gateway earth stations shall operate on a co-primary basis.
- (b) The sub-band 13.2-13.2125 GHz is reserved for TVPU stations on a primary basis and for CARS pickup stations on a secondary basis inside a 50 km radius of the 100 television markets delineated in 47 CFR 76.51; and outside these areas, TVPU stations and NGSO FSS gateway earth stations shall operate on a co-primary basis and CARS stations shall operate on a secondary basis.
- (c) In the band 13.15-13.25 GHz, fixed television auxiliary stations licensed pursuant to applications accepted for filing before September 1, 1979, may continue operation, subject to periodic license renewals.
- (d) In the sub-band 13.15-13.2125 GHz, NGSO FSS gateway uplink transmissions shall be limited to a maximum e.i.r.p. of 3.2 dBW towards 0° on the radio horizon.

NOTE: The above provisions shall not apply to geostationary satellite orbit (GSO) FSS operations in the band 12.75-13.25 GHz.

- NG55 In the bands 11.7-12.2 GHz (space-to-Earth) and 14.0-14.5 GHz (Earth-to-space), Earth Stations on Vessels (ESV), Vehicle-Mounted Earth Stations (VMES), and Earth Stations Aboard Aircraft (ESAA) as regulated under 47 CFR part 25 are applications of the fixed-satellite service and may be authorized to communicate with geostationary satellites in the fixed-satellite service on a primary basis.
- NG56 In the bands 72-73 and 75.4-76 MHz, the use of mobile radio remote control of models is on a secondary basis to all other fixed and mobile operations. Such operations are subject to the condition that interference will not be caused to common carrier domestic public stations, to remote control of industrial equipment operating in the band 72-76 MHz, or to the reception of television signals on channels 4 (66-72 MHz) or 5 (76-82 MHz). Television interference shall be considered to occur whenever reception of regularly used television signals is impaired or destroyed, regardless of the strength of the television signal or the distance to the television station.
- **NG57** The use of the band 12.75-13.25 GHz by non-geostationary-satellite systems in the fixed-satellite service is limited to communications with individually licensed earth stations.
- **NG59** The frequencies 37.60 and 37.85 MHz may be authorized only for use by base, mobile, and operational fixed stations participating in an interconnected or coordinated power service utility system.
- **NG60** In the band 31-31.3 GHz, for stations in the fixed service authorized after August 6, 2018, the unwanted emissions power in any 100 MHz of the 31.3-31.5 GHz Earth exploration-satellite service (passive) band shall be limited to -38 dBW (-38 dBW/100 MHz), as measured at the input to the antenna.
- **NG62** In the bands 28.5-29.1 GHz and 29.25-29.5 GHz, stations in the fixed-satellite service shall not cause harmful interference to, or claim protection from, stations in the fixed service operating under the following call signs: KEB35, KGB72, KGC79, KIL20, KME49, KQG58, KQH74, KSA96, KSE73, KVH83, KYJ33, KZS88, WAX78, WLT380, WMK817, WML443, WMP367, and WSL69.
- **NG63** In the band 37.5-40 GHz, earth station operations in the fixed-satellite service (space-to-Earth) shall not claim protection from stations in the fixed and mobile services, except where individually licensed earth stations are authorized pursuant to 47 CFR § 25.136.
- **NG66** The band 470-512 MHz (TV channels 14-20) is allocated to the broadcasting service on an exclusive basis throughout the United States and its insular areas, except as described below:
- (a) In the urbanized areas listed in the table below, the indicated frequency bands are allocated to the land mobile service on an exclusive basis for assignment to eligibles in the Public Mobile Services, the Public Safety Radio Pool, and the Industrial/Business Radio Pool, except that:
- (1) Licensees in the land mobile service that are regulated as Commercial Mobile Radio Service (CMRS) providers may also use their assigned spectrum to provide fixed service on a primary basis.

(2) The use of the band 482-488 MHz (TV channel 16) is limited to eligibles in the Public Safety Radio Pool in or near (i) the Los Angeles urbanized area; and (ii) New York City; Nassau, Suffolk, and Westchester Counties in New York State; and Bergen County, NJ.

Urbanized area	Bands (MHz)	TV channels
Boston, MA	470-476, 482-488	14, 16
Chicago, IL-Northwestern IN	470-476, 476-482	14, 15
Cleveland, OH	470-476, 476-482	14, 15
Dallas-Fort Worth, TX	482-488	16
Detroit, MI	476-482, 482-488	15, 16
Houston, TX	488-494	17
Los Angeles, CA	470-476, 482-488, 506-512	14, 16, 20
Miami, FL	470-476	14
New York, NY-Northeastern NJ	470-476, 476-482, 482-488	14, 15, 16
Philadelphia, PA-NJ	500-506, 506-512	19, 20
Pittsburgh, PA	470-476, 494-500	14, 18
San Francisco-Oakland, CA	482-488, 488-494	16, 17
Washington, DC-MD-VA	488-494, 494-500	17, 18

- (b) In the Gulf of Mexico offshore from the Louisiana-Texas coast, the band 476-494 MHz (TV channels 15-17) is allocated to the fixed and mobile services on a primary basis for assignment to eligibles in the Public Mobile and Private Land Mobile Radio Services.
- (c) In Hawaii, the band 488-494 MHz (TV channel 17) is allocated exclusively to the fixed service for use by common carrier control and repeater stations for point-to-point inter-island communications only.
 - (d) The use of these allocations is further subject to the conditions set forth in 47 CFR parts 22 and 90.

NG70 In Puerto Rico and the Virgin Islands only, the bands 159.240-159.435 and 160.410-160.620 MHz are also available for assignment to base stations and mobile stations in the special industrial radio service.

NG92 The band 1900-2000 kHz is also allocated on a primary basis to the maritime mobile service in Regions 2 and 3 and to the radiolocation service in Region 2, and on a secondary basis to the radiolocation service in Region 3. The use of these allocations is restricted to radio buoy operations on the open sea and the Great Lakes. Stations in the amateur, maritime mobile, and radiolocation services in Region 2 shall be protected from harmful interference only to the extent that the offending station does not operate in compliance with the technical rules applicable to the service in which it operates.

NG111 The band 157.4375-157.4625 MHz may be used for one way paging operations in the special emergency radio service.

NG112 The frequencies 25.04, 25.08, 150.980, 154.585, 158.445, 159.480, 454.000 and 459.000 MHz may be authorized to stations in the Industrial/Business Pool for use primarily in oil spill containment and cleanup operations and secondarily in regular land mobile communication.

NG115 In the bands 54-72 MHz, 76-88 MHz, 174-216 MHz, 470-608 MHz, and 614-698 MHz, wireless microphones and wireless assist video devices may be authorized on a non-interference basis, subject to the terms and conditions set forth in 47 CFR part 74, subpart H.

NG118 In the bands 2025-2110 MHz, 6875-7125 MHz, and 12.7-13.25 GHz, television translator relay stations may be authorized to use frequencies on a secondary basis to other stations in the Television Broadcast Auxiliary Service that are operating in accordance with the Table of Frequency Allocations.

NG124 In the bands 30.85-34, 37-38, 39-40, 42-47.41, 150.995-156.25, 158.715-159.465, 453.0125-453.9875, 458.0125-458.9875, 460.0125-465.6375, and 467.9375-467.9875 MHz, police licensees are authorized to operate low power transmitters on a secondary basis in accordance with the provisions of 47 CFR 2.803 and 90.20(e)(5).

NG141 In Alaska, the frequencies 42.4 MHz and 44.1 MHz are authorized on a primary basis for meteor burst communications by fixed stations in the Rural Radio Service operating under the provisions of 47 CFR part 22. In Alaska, the frequencies 44.2 MHz and 45.9 MHz are authorized on a primary basis for meteor burst communications by fixed private radio stations operating under the provisions of 47 CFR part 90. The private radio station frequencies

may be used by Common Carrier stations on a secondary, noninterference basis and the Common Carrier frequencies may be used by private radio stations for meteor burst communications on a secondary, noninterference basis. Users shall cooperate to the extent practical to minimize potential interference. Stations utilizing meteor burst communications shall not cause harmful interference to stations of other radio services operating in accordance with the Table of Frequency Allocations.

NG143 In the band 11.7-12.2 GHz, protection from harmful interference shall be afforded to transmissions from space stations not in conformance with ITU Radio Regulation No. 5.488 only if the operations of such space stations impose no unacceptable constraints on operations or orbit locations of space stations in conformance with No. 5.488.

NG147 In the band 2483.5-2500 MHz, non-Federal stations in the fixed and mobile services that are licensed under 47 CFR parts 74, 90, or 101, which were licensed as of July 25, 1985, and those whose initial applications were filed on or before July 25, 1985, may continue to operate on a primary basis with the mobile-satellite and radiodetermination-satellite services, and in the sub-band 2495-2500 MHz, these grandfathered stations may also continue to operate on a primary basis with stations in the fixed and mobile except aeronautical mobile services that are licensed under 47 CFR part 27.

NG148 The frequencies 154.585 MHz, 159.480 MHz, 160.725 MHz, 160.785 MHz, 454.000 MHz and 459.000 MHz may be authorized to maritime mobile stations for offshore radio-location and associated telecommand operations.

NG149 The bands 54-72 MHz, 76-88 MHz, 174-216 MHz, 470-512 MHz, 512-608 MHz, and 614-698 MHz are also allocated to the fixed service to permit subscription television operations in accordance with 47 CFR part 73. Use of the band 614-698 MHz is subject to the provisions specified in NG33.

NG152 The use of the band 219-220 MHz by the amateur service is limited to stations participating, as forwarding stations, in point-to-point fixed digital message forwarding systems, including intercity packet backbone networks.

NG155 The bands 159.500-159.675 MHz and 161.375-161.550 MHz are allocated to the maritime service as described in 47 CFR part 80. Additionally, the frequencies 159.550, 159.575 and 159.600 MHz are available for low-power intership communications.

NG159 In the band 698-806 MHz, stations authorized under 47 CFR part 74, subparts E, F, and G may continue to operate indefinitely on a secondary basis to all other stations operating in that band.

NG160 In the band 5850-5925 MHz, the use of the non-Federal mobile service is limited to Dedicated Short Range Communications operating in the Intelligent Transportation System radio service.

NG163 The use of the band 17.3-17.7 GHz by the broadcasting-satellite service is limited to geostationary satellites.

NG164 The use of the band 18.6-18.8 GHz by the fixed-satellite service is limited to geostationary-satellite networks.

NG165 In the bands 18.8-19.3 GHz and 28.6-29.1 GHz, geostationary-satellite networks in the fixed-satellite service shall not cause harmful interference to, or claim protection from, non-geostationary-satellite systems in the fixed-satellite service.

NG166 The use of the bands 19.4-19.6 GHz and 29.1-29.25 GHz by the fixed-satellite service is limited to feeder links for non-geostationary-satellite systems in the mobile-satellite service.

NG169 After December 1, 2000, operations on a primary basis by the fixed-satellite service (space-to-Earth) in the band 3650-3700 MHz shall be limited to grandfathered earth stations. All other fixed-satellite service earth station operations in the band 3650-3700 MHz shall be on a secondary basis. Grandfathered earth stations are those authorized prior to December 1, 2000, or granted as a result of an application filed prior to December 1, 2000, and constructed within 12 months of initial authorization. License applications for primary operations for new earth stations, major amendments to pending earth station applications, or applications for major modifications to earth station facilities filed on or after December 18, 1998, and prior to December 1, 2000, shall not be accepted unless the proposed facilities are within 16.1 kilometers (10 miles) of an authorized primary earth station operating in the band 3650-3700 MHz. License applications for primary operations by new earth stations, major amendments to pending earth station applications, and applications for major modifications to earth station facilities, filed after December 1, 2000, shall not be accepted, except for changes in polarization, antenna orientation or ownership of a grandfathered earth station.

- **NG171** In the band 6875-7125 MHz, the following two channels should be used for airborne TV pickup stations, wherever possible: 7075-7100 MHz and 7100-7125 MHz.
- **NG172** In the band 7025-7075 MHz, the fixed-satellite service (space-to-Earth) is allocated on a primary basis, but the use of this allocation shall be limited to two grandfathered satellite systems. Associated earth stations located within 300 meters of the following locations shall be grandfathered: (a) In the band 7025-7075 MHz, Brewster, WA (48° 08' 46.7" N, 119° 42' 8.0" W); and (b) In the sub-band 7025-7055 MHz, Clifton, TX (31° 47' 58.5" N, 97° 36' 46.7" W) and Finca Pascual, PR (17° 58' 41.8" N, 67° 8' 12.6" W).
- **NG173** In the band 216-220 MHz, secondary telemetry operations are permitted subject to the requirements of 47 CFR 90.259. After January 1, 2002, no new assignments shall be authorized in the sub-band 216-217 MHz.
- **NG175** In the band 38.6-40 GHz, television pickup stations that were authorized on or before April 16, 2003, may continue to operate on a secondary basis to stations operating in accordance with the Table of Frequency Allocations.
- **NG180** In the band 3700-4200 MHz (space-to-Earth) earth stations on vessels (ESVs) may be authorized to communicate with space stations of the fixed-satellite service and, while docked, may be coordinated for up to 180 days, renewable. ESVs in motion must operate on a secondary basis.
- **NG181** In the band 5925-6425 MHz (Earth-to-space), earth stations on vessels (ESVs) are an application of the fixed-satellite service (FSS) and may be authorized to communicate with space stations of the FSS on a primary basis.
- **NG185** In the band 3650-3700 MHz, the use of the non-Federal fixed-satellite service (space-to-Earth) is limited to international inter-continental systems.
- **NG338A** In the bands 1390-1395 MHz and 1427-1435 MHz, licensees are encouraged to take all reasonable steps to ensure that unwanted emissions power does not exceed the following levels in the band 1400-1427 MHz:
 - (a) For stations of point-to-point systems in the fixed service: -45 dBW/27 MHz.
- (b) For stations in the mobile service (except for devices authorized by the FCC for the Wireless Medical Telemetry Service): -60 dBW/27 MHz.
- **NG535** The following provisions shall apply to the use of the 24.75-25.25 GHz range by the fixed-satellite service (Earth-to-space):
- (a) In the band 24.75-25.05 GHz, feeder links to stations of the broadcasting-satellite service have priority over other uses. Such other uses must protect and may not claim protection from existing and future operating feeder-link networks to such broadcasting satellite stations.
 - (b) The use of the band 25.05-25.25 GHz is restricted to feeder links for the broadcasting-satellite service.
- **NG535A** The use of the band 29.25-29.5 GHz by the fixed-satellite service is limited to geostationary-satellite networks and to feeder links for non-geostationary-satellite systems in the mobile-satellite service.

Federal Government (G) Footnotes

(These footnotes, each consisting of the letter "G" followed by one or more digits, denote stipulations applicable only to Federal operations and thus appear solely in the Federal Table.)

- **G2** In the bands 216.965-216.995 MHz, 420-450 MHz (except as provided for in G129), 890-902 MHz, 928-942 MHz, 1300-1390 MHz, 2310-2390 MHz, 2417-2450 MHz, 2700-2900 MHz, 3300-3500 MHz (except as provided for in US108), 5650-5925 MHz, and 9000-9200 MHz, use of the Federal radiolocation service is restricted to the military services.
- G5 In the bands 162.0125-173.2, 173.4-174, 406.1-410 and 410-420 MHz, use by the military services is limited by the provisions specified in the channeling plans shown in Sections 4.3.7 and 4.3.9 of the NTIA Manual.
- Military tactical fixed and mobile operations may be conducted nationally on a secondary basis: (a) To the meteorological aids service in the band 403-406 MHz; and (b) To the radio astronomy service in the band 406.1-410 MHz. Such fixed and mobile operations are subject to local coordination to ensure that harmful interference will not be caused to the services to which the bands are allocated.

- **G8** Low power Federal radio control operations are permitted in the band 420-450 MHz.
- **G11** Federal fixed and mobile radio services, including low power radio control operations, are permitted in the band 902-928 MHz on a secondary basis.
- G15 Use of the band 2700-2900 MHz by the military fixed and shipborne air defense radiolocation installations will be fully coordinated with the meteorological aids and aeronautical radionavigation services. The military air defense installations will be moved from the band 2700-2900 MHz at the earliest practicable date. Until such time as military air defense installations can be accommodated satisfactorily elsewhere in the spectrum, such operations will, insofar as practicable, be adjusted to meet the requirements of the aeronautical radionavigation service.
- G19 Use of the band 9000-9200 MHz by military fixed and shipborne air defense radiolocation installations will be fully coordinated with the aeronautical radionavigation service, recognizing fully the safety aspects of the latter. Military air defense installations will be accommodated ultimately out-side this band. Until such time as military defense installations can be accommodated satisfactorily elsewhere in the spectrum such operations will, insofar as practicable, be adjusted to meet the requirements of the aeronautical radionavigation services.
- **G27** In the bands 225-328.6 MHz, 335.4-399.9 MHz, and 1350-1390 MHz, the fixed and mobile services are limited to the military services.
- **G30** In the bands 138-144 MHz, 148-149.9 MHz, and 150.05-150.8 MHz, the fixed and mobile services are limited primarily to operations by the military services.
- **G32** Except for weather radars on meteorological satellites in the band 9975-10025 MHz and for Federal survey operations (see footnote US108), Federal radiolocation in the band 10-10.5 GHz is limited to the military services.
- **G34** In the band 34.4-34.5 GHz, weather radars on board meteorological satellites for cloud detection are authorized to operate on the basis of equality with military radiolocation devices. All other non-military radiolocation in the band 33.4-36.0 GHz shall be secondary to the military services.
- **G42** The space operation service (Earth-to-space) is limited to the band 1761-1842 MHz, and is limited to space command, control, range and range rate systems.
- **G56** Federal radiolocation in the bands 1215-1300, 2900-3100, 5350-5650 and 9300-9500 MHz is primarily for the military services; however, limited secondary use is permitted by other Federal agencies in support of experimentation and research programs. In addition, limited secondary use is permitted for survey operations in the band 2900-3100 MHz.
- **G59** In the bands 902-928 MHz, 3100-3300 MHz, 3500-3650 MHz, 5250-5350 MHz, 8500-9000 MHz, 9200-9300 MHz, 13.4-14.0 GHz, 15.7-17.7 GHz and 24.05-24.25 GHz, all Federal non-military radiolocation shall be secondary to military radiolocation, except in the sub-band 15.7-16.2 GHz airport surface detection equipment (ASDE) is permitted on a co-equal basis subject to coordination with the military departments.
- **G100** The bands 235-322 MHz and 335.4-399.9 MHz are also allocated on a primary basis to the mobile-satellite service, limited to military operations.
- **G104** In the bands 7450-7550 and 8175-8215 MHz, it is agreed that although the military space radio communication systems, which include earth stations near the proposed meteorological-satellite installations will precede the meteorological-satellite installations, engineering adjustments to either the military or the meteorological-satellite systems or both will be made as mutually required to assure compatible operations of the systems concerned.
- **G109** All assignments in the band 157.0375-157.1875 MHz are subject to adjustment to other frequencies in this band as long term U.S. maritime VHF planning develops, particularly that planning incident to support of the National VHF-FM Radiotelephone Safety and Distress System (See Doc. 15624/1-1.9.111/1.9.125).
- **G110** Federal ground-based stations in the aeronautical radionavigation service may be authorized between 3500-3650 MHz when accommodation in the band 2700-2900 MHz is not technically and/or economically feasible.
- **G114** The band 1369.05-1390 MHz is also allocated to the fixed-satellite service (space-to-Earth) and to the mobile-satellite service (space-to-Earth) on a primary basis for the relay of nuclear burst data.
- G115 In the band 13360-13410 kHz, the fixed service is allocated on a primary basis outside the conterminous

United States. Within the conterminous United States, assignments in the fixed service are permitted, and will be protected for national defense purposes or, if they are to be used only in an emergency jeopardizing life, public safety, or important property under conditions calling for immediate communication where other means of communication do not exist.

- **G116** The band 7125-7155 MHz is also allocated for Earth-to-space transmissions in the Space Operations Service at a limited number of sites (not to exceed two), subject to established coordination procedures.
- **G117** In the bands 7.25-7.75 GHz, 7.9-8.4 GHz, 17.375-17.475 GHz, 17.6-21.2 GHz, 30-31 GHz, 33-36 GHz, 39.5-41 GHz, 43.5-45.5 GHz and 50.4-51.4 GHz, the Federal fixed-satellite and mobile-satellite services are limited to military systems.
- **G120** Development of airborne primary radars in the band 2360-2390 MHz with peak transmitter power in excess of 250 watts for use in the United States is not permitted.
- **G122** In the bands 2300-2310 MHz, 2395-2400 MHz, 2400-2417 MHz, and 4940-4990 MHz, Federal operations may be authorized on a non-interference basis to authorized non-Federal operations, and shall not constrain the implementation of any non-Federal operations.
- **G127** Federal Travelers Information Stations (TIS) on 1610 kHz have co-primary status with AM Broadcast assignments. Federal TIS authorized as of August 4, 1994, preclude subsequent assignment for conflicting allotments.
- **G128** Use of the band 56.9-57 GHz by inter-satellite systems is limited to transmissions between satellites in geostationary orbit, to transmissions between satellites in geostationary satellite orbit and those in high-Earth orbit, to transmissions from satellites in geostationary satellite orbit to those in low-Earth orbit, and to transmissions from non-geostationary satellites in high-Earth orbit to those in low-Earth orbit. For links between satellites in the geostationary satellite orbit, the single entry power flux-density at all altitudes from 0 km to 1000 km above the Earth's surface, for all conditions and for all methods of modulation, shall not exceed -147 dB (W/m²/100 MHz) for all angles of arrival.
- **G129** Federal wind profilers are authorized to operate on a primary basis in the radiolocation service in the frequency band 448-450 MHz with an authorized bandwidth of no more than 2 MHz centered on 449 MHz, subject to the following conditions: 1) wind profiler locations must be pre-coordinated with the military services to protect fixed military radars; and 2) wind profiler operations shall not cause harmful interference to, nor claim protection from, military mobile radiolocation stations that are engaged in critical national defense operations.
- **G130** Federal stations in the radiolocation service operating in the band 5350-5470 MHz, shall not cause harmful interference to, nor claim protection from, Federal stations in the aeronautical radionavigation service operating in accordance with ITU Radio Regulation No. 5.449.
- **G131** Federal stations in the radiolocation service operating in the band 5470-5650 MHz, with the exception of ground-based radars used for meteorological purposes operating in the band 5600-5650 MHz, shall not cause harmful interference to, nor claim protection from, Federal stations in the maritime radionavigation service.
- **G132** Use of the radionavigation-satellite service in the band 1215-1240 MHz shall be subject to the condition that no harmful interference is caused to, and no protection is claimed from, the radionavigation service authorized under ITU Radio Regulation No. 5.331. Furthermore, the use of the radionavigation-satellite service in the band 1215-1240 MHz shall be subject to the condition that no harmful interference is caused to the radiolocation service. ITU Radio Regulation No. 5.43 shall not apply in respect of the radiolocation service. ITU Resolution 608 (WRC-03) shall apply.
- **G133** In the band 7190-7235 MHz, emissions to deep space are prohibited. Geostationary satellites in the space research service operating in the band 7190-7235 MHz shall not claim protection from existing and future stations in the fixed service and ITU Radio Regulation No. 5.43A does not apply.
- **G134** In the band 7190-7235 MHz, Federal earth stations operating in the meteorological-satellite service (Earth-to-space) may be authorized subject to the following conditions:
- (a) Earth stations are limited to those communicating with the Department of Commerce Geostationary Operational Environmental Satellites (GOES).

- (b) There shall not be more than five earth stations authorized at one time.
- (c) The GOES satellite receiver shall not claim protection from existing and future stations in the fixed service (ITU Radio Regulation No. 5.43A does not apply).

4.2 FREQUENCY ALLOTMENTS

4.2.1 Allotment of 27575 and 27585 kHz for Short-Distance Low-Power Service

- 1. These allotments are to provide for intermittent miscellaneous U.S. Government short-distance low-power radio communications, radio signaling, and the control of remote objects or devices by means of radio (where the radiated power exceeds the limit established under Section 7.9).
- 2. The designated frequencies are allotted for use by U.S. Government agencies and may be authorized for use by agencies as required upon application. All stations operating on these frequencies shall meet the conditions and standards established for this service.
- 3. The designated frequencies are available on a shared basis only and will not be authorized for exclusive use of any one agency. No protection from interference can be assured to any station operating in this service. Services involving safety of life and property should not employ these frequencies in view of their unprotected status. All transmissions are to be restricted to official U.S. Government business that requires the use of radio.
- 4. Stations in this service shall utilize FCC type-accepted or type-approved Citizens Radio Band equipment or the equivalent. The maximum transmitter output power shall be five watts.
 - 5. Stations shall be identified in accordance with the regulations of each agency.
 - 6. The only class of station authorized is Mobile (including portable-type operation).
- 7. Frequencies 27575 and 27585 kHz with 6KA2A, 6KA2D and 6KA3E emission are designated for the U.S. Government short-distance low-power radio service.
- 8. All applications for the use of these frequencies must bear the note S159 which reads, "U.S. Government short-distance low-power service."

4.2.2 Allotments in the Band 1755-1850 MHz for Fixed Security Surveillance Systems

The frequencies 1760, 1780, and 1800 MHz are allotted for use in fixed security surveillance systems, on a secondary basis to other stations operating in accordance with the Federal Table of Frequency Allocations.

4.2.3 Allotments for Wide-Area, Common-Use Frequencies

- 1. Wide-Area, Common-Use frequencies are allotted for use by all federal agencies and are to provide for radio communications that do not justify the assigning of a radio frequency exclusively to that use, i.e., the frequency can be shared with other users.
- a. The following paired frequencies are to be used for wide-area (e.g., county-wide, state-wide, USA or USP) operations of a transient nature that require the use of a repeater station. Unpaired, single frequency operations will be permitted on the repeater transmit frequencies and on the repeater receive frequencies only if all other wide-area, common-use frequencies are in use, but only upon showing that none of the unpaired frequencies in subparagraph b., below, are available.

Frequencies (MHz)

Repeater Transmit	Repeater Receive
163.100	168.350
409.050	418.050
409.3375	418.3375

The frequencies 409.05 and 409.3375 MHz shall not be used in the U.S./Canada Border Areas unless prior coordination has been effected with Canada under the provisions of paragraphs 3.9 and 3.10 of Section 3.4.7 of this Manual, or the output power is 5 watts or less and interference does not occur to Canadian operations.

b. The following frequencies are to be used only for wide-area (e.g., county-wide, state-wide, USA or USP) operations of a transient nature that do not require the use of a repeater station, and shall be used in a simplex mode (use of a base station is allowed):

Frequencies (MHz)

412.825	412.8375
412.850	412.8625

- 2. All operations shall be authorized in accordance with Chapter 9 of this Manual. The frequencies are available on a shared, non-priority basis only, and will not be authorized for, nor are they intended for, the exclusive use of any one agency. No protection from interference will be provided to any station operating on these frequencies from other stations operating on the same frequency. The use of equipment with coded squelch is strongly encouraged to reduce nuisance interference from other users.
- 3. These allotments are for use by federal stations in the Land and Maritime Mobile Services (Table of Services, Station Classes, and Stations, Chapter 6, Section 6.1.4 of this Manual refers), and the following restrictions apply.
 - a. the minimum ERP necessary to support the intended use shall be employed;
 - b. the maximum base or mobile station transmitter output power shall not exceed 30 watts;
 - c. the gain of the base station (or repeater station) antenna shall not exceed 6 dBi;
- d. the height of the base station (or repeater station) antenna shall not exceed 6 meters above the height of the structure supporting the antenna;
 - e. all equipment shall conform to Section 5.3 of this Manual;
- 4. Applications for assignments on the frequencies listed in subparagraphs 1.a. and 1.b., above, shall be affixed with Record Note S355, "This assignment is for a wide-area, common-use frequency pursuant to Section 4.2.3 of the NTIA Manual."

4.2.4 Allotments for Local-Area, Common-Use Frequencies

- 1. Local-Area, Common-Use frequencies are allotted for use by all federal agencies and are to provide for radio communications that do not justify the assigning of a radio frequency exclusively to that use, i.e., the frequency can be shared with other users.
- a. The following paired frequencies are to be used only for local area operations requiring the use of a repeater station at a fixed location. Unpaired, single frequency operations will be permitted on the repeater transmit frequencies, and on the repeater receive frequencies, only if all other local-area, common-use frequencies are in use, but only upon showing that none of the unpaired frequencies in subparagraph b., below, are available:

Frequencies (MHz)

Repeater Transmit	Repeater Receive
173.625	167.1375
407.525	416.525
409.075	418.075

The frequency 409.075 MHz shall not be used in the U.S./Canada Border Areas unless prior coordination has been effected with Canada under the provisions of paragraphs 3.9 and 3.10 of Section 3.4.7 of this Manual, or the output power is 5 watts or less and interference does not occur to Canadian operations.

b. The following frequencies shall be used only for local area operations that do not require the use of a repeater station, and shall be used only in a simplex mode (use of base stations is allowed):

Frequencies (MHz)

168.6125	163.7125
412.875	412.8875
412.9	412.9125

- 2. All operations shall be authorized in accordance with Chapter 9 of this Manual. The frequencies are available on a shared, non-priority basis only, and will not be authorized for, nor are they intended, for the exclusive use of any one agency. No protection from interference will be provided to any station operating on these frequencies from other stations operating on the same frequency. The use of equipment with coded squelch is strongly encouraged to reduce nuisance interference from other users.
- 3. These allotments are for use by federal stations in the Land and Maritime Mobile Services (Table of Services, Station Classes, and Stations, Chapter 6, Section 6.1.4 of this Manual refers), and the following restrictions apply.
 - a. The minimum ERP necessary to support the intended use shall be employed;

- b. the maximum base or mobile station transmitter output power shall not exceed 30 watts;
- c. the gain of the base station (or repeater station) antenna shall not exceed 6 dBi;
- d. the height of the base station (or repeater station) antenna shall not exceed 6 meters above the height of the structure supporting the antenna;
 - e. all equipment shall conform to Section 5.3 of this Manual;
 - f. radius of operation for mobile stations is limited to 50 kilometers.
- 4. Applications for assignments on the frequencies listed in subparagraphs 1.a. and 1.b., above, shall be affixed with Record Note S356, "This assignment is for a local-area, common-use frequency pursuant to Section 4.2.4 of the NTIA Manual."

4.3 FREQUENCY PLANS

4.3.1 CW Phase Comparison Radiolocation Plan

- 1. This plan provides for the use of frequencies for low power, medium and high frequency radiolocation systems employing harmonically related N0N emission phase comparison frequencies and associated 1KA2D emission data link frequencies. These systems normally operate to distances of approximately 400 kilometers offshore and to considerably lesser distances inland.
- 2. The following phase comparison frequencies with N0N emission are available for assignment in all areas. Frequency assignments for a band of frequencies shall not be made. Where equipment or other limitations make it impracticable to operate on these channels, applications for other suitable frequencies will be considered on a case-by-case basis.

	165	50.0-1655.0) kHz		3300.4-3310.4 kHz					
1650.0	1651.0	1652.0	1653.0	1654.0	3300).4	3302.4	3304.4	3306.4	3308.4
1650.1	1651.1	1652.1	1653.1	1654.1	3300).6	3302.6	3304.6	3306.6	3308.6
1650.2	1651.2	1652.2	1653.2	1654.2	3300	0.8	3302.8	3304.8	3306.8	3308.8
1650.3	1651.3	1652.3	1653.3	1654.3	3301	0.	3303.0	3305.0	3307.0	3309.0
1650.4	1651.4	1652.4	1653.4	1654.4	3301	.2	3303.2	3305.2	3307.2	3309.2
1650.5	1651.5	1652.5	1653.5	1654.5	3301	.4	3303.4	3305.4	3307.4	3309.4
1650.6	1651.6	1652.6	1653.6	1654.6	3301	.6	3303.6	3305.6	3307.6	3309.6
1650.7	1651.7	1652.7	1653.7	1654.7	3301	.8	3303.8	3305.8	3307.8	3309.8
1650.8	1651.8	16528	1653.8	1654.8	3302	2.0	3304.0	3306.0	3308.0	3310.0
1650.9	1651.9	1652.9	1653.9	1654.9	3302	2.2	3304.2	3306.2	3308.2	3310.2
				1655.0						3310.4

- 3. The assignment of suitable frequencies for the associated data links with 1KA2D emission shall be considered on a case-by-case basis.
- 4. The mean antenna power shall be limited to 100 watts for both N0N and 1KA2D emissions. Only radiolocation land stations and radiolocation mobile stations shall be authorized.
- 5. The designated frequencies shall be authorized on a shared non-priority basis only and shall not be authorized for the exclusive use of any one agency. Any harmful interference that may develop between authorized radiolocation operations shall be resolved locally by coordination between the users involved.
 - 6. Frequency assignments shall be for a temporary period not to exceed two years, and may be renewed.

4.3.2 Plan for Wireless Microphones in the Band 162-174 MHz

1. The following channels have been allotted for use by wireless microphone systems under the conditions listed in (a) through (e) below:

169.445 MHz	171.045 MHz
169.505 MHz	171.105 MHz
170.245 MHz	171.845 MHz
170.305 MHz	171.905 MHz

a. The emission bandwidth shall not exceed 54 kHz.

- b. The output power shall not exceed 50 milliWatts.
- c. The frequency stability of wireless microphones shall limit the total emission to within 32.5 kHz of the assigned frequency.
- d. All wireless microphone use will be on an unprotected basis and further will be on a non-interference basis to authorized federal and non-federal users with the exception of other wireless microphone users.
- e. Assignment applications for wireless microphone use will be considered on a case-by-case basis by the Frequency Assignment Subcommittee (FAS); and, assignment applications do not need to be coordinated with the Hydrology Subcommittee.

4.3.3 Plan for Hydrologic and Meteorological Operations in the Bands 162-174 and 406.1-420 MHz

1. Hydrologic Channels. This plan identifies the center frequencies of channels used primarily for hydrologic operations.

MHz	MHz	MHz	MHz
169.425	170.2625	171.1000	406.1250
169.4375	170.2750	171.1125	406.1750
169.4500	170.2875	171.1250	412.6625
169.4625	170.3000	171.8250	412.675
169.4750	170.3125	171.8375	412.6875
169.4875	170.3250	171.8500	412.7125
169.5000	171.025	171.8625	412.7250
169.5125	171.0375	171.8750	412.7375
169.5250	171.0500	171.8875	412.7625
170.2250	171.0625	171.9000	412.775
170.2375	171.0750	171.9125	415.1250
170.2500	171.0875	171.9250	415.1750

a. Use by Federal Agencies.

Federal agencies may use the frequencies listed in the table above only for hydrologic operations, except as indicated in Section 8.3.6 of this Manual.

- b. Use by Non-Federal Agencies. As provided in Allocation footnote US13, non-federal fixed stations may use the frequencies listed in the table above for the specific purpose of transmitting hydrologic and meteorological data in cooperation with agencies of the Federal Government.
- c. Coordination. Agencies must coordinate with the Hydrology Subcommittee of the Federal Interagency Advisory Committee on Water Data, as prescribed in Section 8.3.6 of this Manual, when applying for an assignment on one of the frequencies listed in the table above.
- d. Narrowband Hydrologic Operations. All new hydrologic systems are required to operate with a necessary bandwidth of less than 12.5 kHz, and may use all the frequencies shown in the table above.
 - e. Wideband Hydrologic Operations.

Existing systems authorized in the 162-174 MHz band may continue using equipment operating with necessary bandwidths equal to, or greater than, 12.5 kHz, using the center frequencies listed in the table above that are spaced 25 kHz apart and in the columns beginning with 169.425, 170.2625, and 171.1000 MHz. New operations must have narrowband equipment operating with a necessary bandwidth of less than 12.5 kHz. All hydrologic systems in the 406.1-420 MHz band must comply with the center frequencies listed in the table above, and new operations must have equipment operating with necessary bandwidths of less than 12.5 kHz. New assignments on frequencies 406.1250 and 406.1750 MHz are to be primarily for paired operations with frequencies 415.1250 and 415.1750 MHz, respectively.

2. Meteorological and Quasi-Hydrologic Operations. The frequency 171.175 MHz is allotted for meteorological and quasi-hydrologic operations. Coordination with the Hydrology Subcommittee is not required.

4.3.4 Telemetering Plans

1. For the Band 1435-1535 MHz

- a. Ninety-nine (99) one-megahertz channels are designated for use for telemetering and associated telecommand during the flight testing of manned or unmanned aircraft, missiles, or major components thereof (Station Classes MOEA, FLEA, MOD, FLD--see Chapter 6 for definitions).
- b. All assignments will be centered on frequencies at standard intervals of 1 MHz, beginning at 1435.5 MHz, and will be authorized bandwidths of 1, 3, or 5 MHz. Assignments with bandwidths greater than 1 MHz will be centered so that they do not extend outside the allocated band.
- c. The frequencies 1444.5, 1453.5, 1501.5, 1515.5, 1524.5 and 1525.5 MHz will be shared with flight telemetering mobile stations (Station Classes MOEB, FLEB, MOD, FLD--see Chapter 6). Such uses will be limited to 1 MHz bandwidths except for frequencies 1524.5 and 1525.5 MHz where a bandwidth up to 2 MHz is permitted.
- d. Included as permissible use of the 1435-1535 MHz band is telemetry associated with launching and reentry into the Earth's atmosphere, as well as any incidental orbiting prior to reentry, of manned or unmanned objects undergoing flight tests (Station Classes MOEA, FLEA, MOD, FLD apply).
 - e. Telecommand stations authorized operation in the 1435-1535 MHz band will:
 - (1) Directly support flight test aeronautical telemetering functions;
 - (2) Be limited to 1 MHz bandwidth; and,
- (3) Use antennas having a half power beamwidth of no more than 8 degrees and a front-to-back ratio of at least 20 dB.
- f. In the band 1435-1535 MHz, the channels designated for aeronautical telemetering are also available for space telemetering on a shared basis.
 - 2. For the Band 2200-2300 MHz
- a. In the band 2200-2290 MHz, 90 one-megahertz narrowband channels are designated, centered on 2200.5 MHz and each one-megahertz increment thereafter, through and including 2289.5 MHz. The use of emission bandwidths greater than 1 MHz is permitted, provided the assigned frequencies are centered on the center frequencies of narrowband channels. These channels are available for a) telemetering from space research space stations irrespective of their trajectories and b) aeronautical telemetering, including telemetry associated with launch vehicles, missiles, and upper atmosphere research rockets. Such use is on a coequal shared basis with fixed and mobile line-of-sight operations in the band conducted in accordance with the Federal Table of Frequency Allocations. No provision is made in this band for the flight testing of manned aircraft.
 - b. In the band 2290-2300 MHz, no specific channels have been established.
 - 3. For the Band 2310-2390 MHz--The following applies to Mobile Telemetry and Associated Telecommand:
- a. Seventy-three (73) one-megahertz channels are designated for use for telemetering and associated telecommand during the flight testing of manned or unmanned aircraft, missiles, or major components thereof (Station Classes MOEA, FLEA, MOD, FLD--see Chapter 6 for definitions).
- b. All assignments will be centered on frequencies at standard intervals of 1 MHz, beginning at 2310.5 MHz, and will normally be authorized bandwidths of 1, 3, or 5 MHz. Wider bandwidths may be authorized on a case-by-case basis to equipment capable of tuning the entire band. Assignments with bandwidths greater than 1 MHz will be centered so that they do not extend outside the allocated band. Telecommand assignments will be limited to 1 MHz bandwidths (see 3.d below)
- c. The frequencies 2312.5, 2332.5, 2352.5, 2364.5, 2370.5, and 2382.5 MHz are also designated for use by both federal and non-federal stations on a co-equal basis for telemetering and associated telecommand operations of expendable and re-usable launch vehicles whether or not such operations involve flight testing. Such uses will be limited to 1 MHz bandwidths. (Station classes MOEA, MOEB, MOD, FLEA, FLEB, and FLD apply).
 - d. Telecommand stations, except as noted in 3c, above, authorized operation in the 2310-2390 MHz band will:
 - (1) Directly support flight test aeronautical telemetering functions;
 - (2) Be limited to 1 MHz bandwidth; and,
- (3) Use antennas having a half power beamwidth of no more than 8 degrees and a front-to-back ratio of at least 20 dB.

4.3.5 VHF/UHF Plan for Aeronautical Radionavigation

- 1. TACAN-DME and VOR comprise the short-distance air navigational system in the common civil/military National Airspace System (NAS). TACAN is capable of providing range and azimuth information to aircraft. Normally civil aircraft receive range-only information. DME provides range only and VOR provides azimuth only.
- 2. Frequencies at 1-MHz increments in the 960-1215 MHz band are used in airborne interrogating and ground transponder equipment as shown in the channel arrangement depicted below. This channel-pairing arrangement,

adopted by International Civil Aviation Organization (ICAO) for facilities supporting operations in the international aeronautical service, also serves as a basis for all frequency planning and assignments for the NAS. TACAN and DME frequencies are designated on aeronautical charts by channel numbers 1-126. TACAN channels in the NAS plan are paired with VOR or ILS localizer frequencies in the 108-118 MHz band and with glide slope frequencies in the 328.6-335.4 MHz band, as shown. This pairing arrangement facilitates the employment of a VOR in conjunction with a TACAN-DME beacon to form a VORTAC facility to provide simultaneous azimuth and range information to civil aircraft. Similarly TACAN-DME beacons may be paired with ILS facilities to provide both range and terminal guidance (azimuth and glide slope) information to properly equipped aircraft.

- 3. When a TACAN or DME transponder is intended to operate in association with a VHF navigational facility (VOR or ILS), the transponder is collocated with the VHF facility and frequency paired with it. If the system use is for terminal services such as for airport approach or landing, the facilities are considered to be collocated only if the transponder and VHF antennas are not more than 260 feet (80 meters) apart. For enroute procedures, collocation is considered to exist if the antenna separation does not exceed 2,000 feet (610 meters). Where the separation exceeds these figures, a VOR/ILS frequency from one pair and the TACAN-DME frequency from another pair must be assigned and suitable notations made on aeronautical charts to alert the user that he is not receiving azimuth and range information from the same point.
- 4. TACAN channels 17-59 and 70-126 are designated for use in the NAS. Frequency assignments on these channels and for VOR and ILS operations are managed by the Aeronautical Advisory Group (AAG) of the FAS, under the provisions of Sections 1.3.2 and 9.14.1. Most of these TACAN channels are used by the FAA to provide air navigation services.
- 5. Channels 1-16 and 60-69 are designated for the military services for tactical uses and are not used in the NAS. The frequency subbands matching these channel designators are assigned to the military departments for use throughout the U. S. and Possessions. Assignments of specific frequencies to areas and locations are accomplished by individual military departments after appropriate coordination between departments. Land and shipborne beacons operating on these channels, as well as airborne beacons for air-to-air operations provide both azimuth and range information to military aircraft.
- 6. The FAA recognizes the need of the military services to use NAS frequencies for tactical purposes, including air-to-air operations, on a secondary basis. The military services recognize the need for frequency adjustments to provide protection for new or reclassified facilities of the NAS. Assignments and adjustments in support of these facilities shall be coordinated on a case-by-case basis through the AAG.
- 7. To minimize the possibility of harmful interference between the NAS and military operations, the FAA shall make every effort to avoid the use of TACAN Channels 17, 59, and 70 in areas of concentrated fleet activity. The military services shall coordinate in advance with the FAA relative to the use of TACAN Channels 16, 60, and 69 for land-based facilities.
- 8. Assignments of TACAN channels in the operational environment of ground radar facilities equipped with Selective Identification Features (SIF) of Secondary Surveillance Radars (SSR) must be considered carefully, in order to avoid interference. The ground SIF/SSR interrogator transmits on 1030 MHz (TACAN Channel 6 interrogator frequency) and the airborne SIF/SSR transponder transmits on 1090 MHz (TACAN Channel 66 interrogator frequency).

			DME/	ILS			
Channel	VOR MHz	Airborne		Gro	und	ILS	
		Int. Freq. MHz	Pulse Code usec	Reply Freq. MHz	Pulse Code usec	Localizer MHz	Glide Slope MHz
1X		1025	12	962	12		
1Y		1025	36	1088	30		
2X		1026	12	963	12		
2Y		1026	36	1089	30		
3X		1027	12	964	12		
3Y		1027	36	1090	30		
4X		1028	12	965	12		
4Y		1028	36	1091	30		
5X		1029	12	966	12		
5Y		1029	36	1092	30		
6X		1030	12	967	12		

			DME/	TACAN		ILS		
Channel	VOR	Airb	orne	Gro	und			
Charles	MHz	Int. Freq. MHz	Pulse Code usec	Reply Freq. MHz	Pulse Code usec	Localizer MHz	Glide Slope MHz	
6Y		1030	36	1093	30			
7X		1031	12	968	12			
7Y		1031	36	1094	30			
8X		1032	12	969	12			
8Y		1032	36	1095	30			
9X		1033	12	970	12			
9Y		1033	36	1096	30			
10X		1034	12	971	12			
10Y		1034	36	1097	30			
11X		1035	12	972	12			
11 Y		1035	36	1098	30			
12X		1036	12	973	12			
12Y		1036	36	1099	30			
13X		1037	12	974	12			
13Y		1037	36	1100	30			
14X		1038	12	975	12			
14Y		1038	36	1101	30			
15X		1039	12	976	12			
15Y		1039	36	1102	30			
16X		1040	12	977	12			
16Y		1040	36	1103	30			
17X	108.00	1041	12	978	12			
17Y	108.05	1041	36	1104	30			
18X		1042	12	979	12	108.10	334.70	
18Y		1042	36	1105	30	108.15	334.55	
19X	108.20	1043	12	980	12			
19Y	108.25	1043	36	1106	30			
20X		1044	12	981	12	108.3	334.1	
20Y		1044	36	1107	30	108.35	333.95	
21X	108.40	1045	12	982	12			
21Y	108.45	1045	36	1108	30			
22X		1046	12	983	12	108.5	329.9	
22Y		1046	36	1109	30	108.55	329.75	
23X	108.6	1047	12	984	12			
23Y	108.65	1047	36	1110	30			
24X		1048	12	985	12	108.70	330.50	
24Y		1048	36	1111	30	108.75	330.35	
25X	108.80	1049	12	986	12			
25Y	108.85	1049	36	1112	30			
26X		1050	12	987	12	108.90	329.30	
26Y		1050	36	1113	30	108.95	329.15	
27X	109.00	1051	12	988	12			
27Y	109.05	1051	36	1114	30			
28X		1052	12	989	12	109.10	331.40	
28Y		1052	36	1115	30	109.15	331.25	
29X	109.20	1053	12	990	12			
29Y	109.25	1053	36	1116	30			
30X		1054	12	991	12	109.30	332.00	
30Y		1054	36	1117	30	109.35	331.85	

			DME/		ILS			
Channel	VOR	Airl	orne	Gro	und	ILS		
Chamici	MHz	Int. Freq. MHz	Pulse Code usec	Reply Freq. MHz	Pulse Code usec	Localizer MHz	Glide Slope MHz	
31X	109.40	1055	12	992	12			
31Y	109.45	1055	36	1118	30			
32X		1056	12	993	12	109.50	332.60	
32Y		1056	36	1119	30	109.55	332.45	
33X	109.60	1057	12	994	12			
33Y	109.65	1057	36	1120	30			
34X		1058	12	995	12	109.70	333.20	
34Y		1058	36	1121	30	109.75	333.05	
35X	109.80	1059	12	996	12			
35Y	109.85	1059	36	1122	30			
36X		1060	12	997	12	109.90	333.80	
36Y		1060	36	1123	30	109.95	333.65	
37X	110.00	1061	12	998	12			
37Y	110.05	1061	36	1124	30			
38X		1062	12	999	12	110.10	334.40	
38Y		1062	36	1125	30	110.15	334.25	
39X	110.20	1063	12	1000	12			
39Y	110.25	1063	36	1126	30			
40X		1064	12	1001	12	110.3	335	
40Y		1064	36	1127	30	110.35	334.85	
41X	110.40	1065	12	1002	12			
41Y	110.45	1065	36	1128	30			
42X		1066	12	1003	12	110.50	329.60	
42Y		1066	36	1129	30	110.55	329.45	
43X	110.60	1067	12	1004	12			
43Y	110.65	1067	36	1130	30			
44X		1068	12	1005	12	110.70	330.20	
44Y		1068	36	1131	30	110.75	330.05	
45X	110.80	1069	12	1006	12			
45Y	110.85	1069	36	1132	30			
46X		1070	12	1007	12	110.90	330.80	
46Y		1070	36	1133	30	110.95	330.65	
47X	111.00	1071	12	1008	12			
47Y	111.05	1071	36	1134	30			
48X		1072	12	1009	12	111.10	331.70	
48Y		1072	36	1135	30	111.15	331.55	
49X	111.20	1073	12	1010	12			
49Y	111.25	1073	36	1136	30			
50X		1074	12	1011	12	111.30	332.30	
50Y		1074	36	1137	30	111.35	332.15	
51X	111.40	1075	12	1012	12			
51Y	111.45	1075	36	1138	30			
52X		1076	12	1013	12	111.50	332.90	
52Y		1076	36	1139	30	111.55	332.75	
53X	111.60	1077	12	1014	12			
53Y	111.65	1077	36	1140	30			
54X		1078	12	1015	12	111.70	333.50	
54Y		1078	36	1141	30	111.75	333.35	
55X	111.80	1079	12	1016	12			

	DME/TACAN			T 0					
Channel	VOR	Airl	orne	Gro	und	į I	ILS		
Chamie	MHz	Int. Freq. MHz	Pulse Code usec	Reply Freq. MHz	Pulse Code usec	Localizer MHz	Glide Slope MHz		
55Y	111.85	1079	36	1142	30				
56X		1080	12	1017	12	111.90	331.10		
56Y		1080	36	1143	30	111.95	330.95		
57X	112.00	1081	12	1018	12				
57Y	112.05	1081	36	1144	30				
58X	112.10	1082	12	1019	12				
58Y	112.15	1082	36	1145	30				
59X	112.20	1083	12	1020	12				
59Y	112.25	1083	36	1146	30				
60X		1084	12	1021	12				
60Y		1084	36	1147	30				
61X		1085	12	1022	12				
61Y		1085	36	1148	30				
62X		1086	12	1023	12				
62Y		1086	36	1149	30				
63X		1087	12	1024	12				
63Y		1087	36	1150	30				
64X		1088	12	1151	12				
64Y		1088	36	1025	30				
65X		1089	12	1152	12				
65Y		1089	36	1026	30				
66X		1090	12	1153	12				
66Y		1090	36	1027	30				
67X		1091	12	1154	12				
67Y		1091	36	1028	30				
68X		1092	12	1155	12				
68Y		1092	36	1029	30				
69X		1093	12	1156	12				
69Y		1093	36	1030	30				
70X	112.30	1094	12	1157	12				
70Y	112.35	1094	36	1031	30				
71X	112.40	1095	12	1158	12				
71Y	112.45	1095	36	1032	30				
72X	112.50	1096	12	1159	12				
72Y	112.55	1096	36	1033	30				
73X	112.60	1097	12	1160	12				
73Y	112.65	1097	36	1034	30				
74X	112.70	1098	12	1161	12				
74Y	112.75	1098	36	1035	30				
75X	112.80	1099	12	1162	12				
75Y	112.85	1099	36	1036	30				
76X	112.90	1100	12	1163	12				
76Y	112.95	1100	36	1037	30				
77X	113.00	1101	12	1164	12				
77Y	113.05	1101	36	1038	30				
771 78X	113.10	1101	12	1165	12				
78Y	113.15	1102	36	1039	30				
79X	113.13	1102	12	1166	12				
79X 79Y	113.25	1103	36	1040	30				

			DME/	пс			
Channel	VOR	Airl	orne	Gro	und	J	LS
Chamier	MHz	Int. Freq. MHz	Pulse Code usec	Reply Freq. MHz	Pulse Code usec	Localizer MHz	Glide Slope MHz
80X	113.30	1104	12	1167	12		
80Y	113.35	1104	36	1041	30		
81X	113.40	1105	12	1168	12		
81Y	113.45	1105	36	1042	30		
82X	113.50	1106	12	1169	12		
82Y	113.55	1106	36	1043	30		
83X	113.60	1107	12	1170	12		
83Y	113.65	1107	36	1044	30		
84X	113.70	1108	12	1171	12		
84Y	113.75	1108	36	1045	30		
85X	113.80	1109	12	1172	12		
85Y	113.85	1109	36	1046	30		
86X	113.90	1110	12	1173	12		
86Y	113.95	1110	36	1047	30		
87X	114.00	1111	12	1174	12		
87Y	114.05	1111	36	1048	30		
88X	114.10	1112	12	1175	12		
88Y	114.15	1112	36	1049	30		
89X	114.20	1113	12	1176	12		
89Y	114.25	1113	36	1050	30		
90X	114.30	1114	12	1177	12		
90Y	114.35	1114	36	1051	30		
91X	114.40	1115	12	1178	12		
91Y	114.45	1115	36	1052	30		
92X	114.50	1116	12	1179	12		
92Y	114.55	1116	36	1053	30		
93X	114.60	1117	12	1180	12		
93Y	114.65	1117	36	1054	30		
94X	114.70	1118	12	1181	12		
94Y	114.75	1118	36	1055	30		
95X	114.80	1119	12	1182	12		
95Y	114.85	1119	36	1056	30		
96X	114.90	1120	12	1183	12		
96Y	114.95	1120	36	1057	30		
97X	115.00	1121	12	1184	12		
97Y	115.05	1121	36	1058	30		
98X	115.10	1122	12	1185	12		
98Y	115.15	1122	36	1059	30		
99X	115.20	1123	12	1186	12		
99Y	115.25	1123	36	1060	30		
100X	115.30	1124	12	1187	12		
100Y	115.35	1124	36	1061	30		
101X	115.40	1125	12	1188	12		
101Y	115.45	1125	36	1062	30		
102X	115.50	1126	12	1189	12		
102Y	115.55	1126	36	1063	30		
103X	115.60	1127	12	1190	12		
103Y	115.65	1127	36	1064	30		
104X	115.70	1128	12	1191	12		

		DME/TACAN					.	
Channel	VOR	Airb	orne	Gro	und	ILS		
Chamici	MHz	Int. Freq.	Pulse Code	Reply Freq.	Pulse Code	Localizer	Glide Slope	
40477	115.55	MHz	usec	MHz	usec	MHz	MHz	
104Y	115.75	1128	36	1065	30			
105X	115.80	1129	12	1192	12			
105Y	115.85	1129	36	1066	30			
106X	115.90	1130	12	1193	12			
106Y	115.95	1130	36	1067	30			
107X	116.00	1131	12	1194	12			
107Y	116.05	1131	36	1068	30			
108X	116.1	1132	12	1195	12			
108Y	116.15	1132	36	1069	30			
109X	116.20	1133	12	1196	12			
109Y	116.25	1133	36	1070	30			
110X	116.30	1134	12	1197	12			
110Y	116.35	1134	36	1071	30			
111X	116.40	1135	12	1198	12			
111Y	116.45	1135	36	1072	30			
112X	116.5	1136	12	1199	12			
112Y	116.55	1136	36	1073	30			
113X	116.6	1137	12	1200	12			
113Y	116.65	1137	36	1074	30			
114X	116.70	1138	12	1201	12			
114Y	116.75	1138	36	1075	30			
115X	116.80	1139	12	1202	12			
115Y	116.85	1139	36	1076	30			
116X	116.90	1140	12	1203	12			
116Y	116.95	1140	36	1077	30			
117X	117.00	1141	12	1204	12			
117Y	117.05	1141	36	1078	30			
118X	117.10	1142	12	1205	12			
118Y	117.15	1142	36	1079	30			
119X	117.20	1143	12	1206	12			
119Y	117.25	1143	36	1080	30			
120X	117.30	1144	12	1207	12			
120Y	117.35	1144	36	1081	30			
121X	117.40	1145	12	1208	12			
121Y	117.45	1145	36	1082	30			
122X	117.50	1146	12	1209	12			
122Y	117.55	1146	36	1083	30			
123X	117.60	1147	12	1210	12			
123Y	117.65	1147	36	1084	30			
124X	117.70	1148	12	1211	12			
124Y	117.75	1148	36	1085	30			
125X	117.80	1149	12	1212	12			
125Y	117.85	1149	36	1086	30			
126X	117.90	1150	12	1213	12			
126Y	117.95	1150	36	1087	30			

4.3.6 Channeling Plan for Assignments in the Band 29.89-50 MHz

This plan is a guide for identifying the center frequencies normally used for assignments with necessary

CONDITIONS AND LIMITATIONS

- 1. Narrowband Operations. Assignments with necessary bandwidths equal to or less than 16 kHz (narrowband assignments) may be authorized on the center frequencies shown in this plan and on qualified interstitial channels. A "qualified interstitial channel" is one which:
- a. Has a center frequency which falls exactly halfway between two adjacent center frequencies shown in this plan,
 - b. does not overlap an all-government-agencies (AGA) channel,
 - c. will result in more efficient use of the spectrum, and
 - d. has been properly coordinated with all affected agencies.
- 2. Wideband Operations. Assignments with necessary bandwidths greater than 16 kHz (wideband assignments) may also be authorized in this band, provided such assignments:
 - a. do not exceed 40 kHz of necessary bandwidth,
 - b. do not overlap an all-government-agencies (AGA) channel,
- c. are positioned between the center frequencies shown in this plan when this will result in more efficient use of the spectrum,
 - d. have been properly coordinated with all affected agencies, and
- e. are needed to satisfy requirements which cannot be accommodated with narrowband state-of-the-art equipment, or
- f. are in direct support of military tactical and training operations which conform to the conditions and limitations of Section 7.15.4.
- 3. Use of Coded Squelch. Coded squelch (squelch control techniques) will be used whenever this technique will promote more efficient use of the spectrum; e.g. use of fewer frequencies, sharing of frequencies, reduction or elimination of interference, etc.

EXCEPTIONS

29.9

Exceptions to the above conditions and limitations will be considered by the FAS on a case-by-case basis.

29.9						
30.01	32.01	34.01	36.01		40.01	41.01
30.03	32.03	34.03	36.03		40.03	41.03
30.05	32.05	34.05	36.05		40.05	41.05
30.07	32.07	34.07	36.07		40.07	41.07
30.09	32.09	34.09	36.09		40.09	41.09
30.11	32.11	34.11	36.11		40.11	41.11
30.13	32.13	34.13	36.13		40.13	41.13
30.15	32.15	34.15	36.15		40.15	41.15
30.17	32.17	34.17	36.17		40.17	41.17
30.19	32.19	34.19	36.19		40.19	41.19
30.21	32.21	34.21	36.21		40.21	41.21
30.23	32.23	34.23	36.23		40.23	41.23
30.25	32.25	34.25	36.25		40.25	41.25
30.27	32.27	34.27	36.27	38.27	40.27	41.27
30.29	32.29	34.29	36.29	38.29	40.29	41.29
30.31	32.31	34.31	36.31	38.31	40.31	41.31
30.33	32.33	34.33	36.33	38.33	40.33	41.33
30.35	32.35	34.35	36.35	38.35	40.35	41.35
30.37	32.37	34.37	36.37	38.37	40.37	41.37
30.39	32.39	34.39	36.39	38.39	40.39	41.39
30.41	32.41	34.41	36.41	38.41	40.41	41.41
30.43	32.43	34.43	36.43	38.43	40.43	41.43
30.45	32.45	34.45	36.45	38.45	40.45	41.45
30.47	32.47	34.47	36.47	38.47	40.47	41.47
30.49	32.49	34.49	36.49	38.49	40.49	41.49
30.51	32.51	34.51	36.51	38.51	40.51	41.51

30.53	32.53	34.53	36.53	38.53	40.53	41.53		
30.55	32.55	34.55	36.55	38.55	40.55	41.55		
	32.57	34.57	36.57	38.57	40.57	41.57		
	32.59	34.59	36.59	38.59	40.59	41.59		
	32.61	34.61	36.61	38.61	40.61	41.61	46.61	49.61
	32.63	34.63	36.63	38.63	40.63	41.63	46.63	49.63
	32.65	34.65	36.65	38.65	40.65	41.65	46.65	49.65
	32.67	34.67	36.67	38.67	40.67	41.67	46.67	49.67
	32.69	34.69	36.69	38.69	40.69	41.69	46.69	49.69
	32.71	34.71	36.71	38.71	40.71	41.71	46.71	49.71
	32.73	34.73	36.73	38.73	40.73	41.73	46.73	49.73
	32.75	34.75	36.75	38.75	40.75	41.75	46.75	49.75
	32.77	34.77	36.77	38.77	40.77	41.77	46.77	49.77
	32.79	34.79	36.79	38.79	40.79	41.79	46.79	49.79
	32.81	34.81	36.81	38.81	40.81	41.81	46.81	49.81
	32.83	34.83	36.83	38.83	40.83	41.83	46.83	49.83
	32.85	34.85	36.85	38.85	40.85	41.85	46.85	49.85
	32.87	34.87	36.87	38.87	40.87	41.87	46.87	49.87
	32.89	34.89	36.89	38.89	40.89	41.89	46.89	49.89
	32.91	34.91	36.91	38.91	40.91	41.91	46.91	49.91
	32.93	34.93	36.93	38.93	40.93	41.93	46.93	49.93
	32.95	34.95	36.95	38.95	40.95	41.95	46.95	49.95
	32.97	34.97	36.97	38.97	40.97	41.97	46.97	49.97
	32.99	34.99	36.99	38.99	40.99	41.99	46.99	49.99

4.3.7 Channeling Plan for Assignments in the Band 162-174 MHz (12.5 kHz Plan)

The channeling plan for the band 162-174 MHz is a guide for identifying the center frequencies used for assignments with necessary bandwidths less than 12.5 kHz. The channeling plan is composed of 942 channels beginning with the center frequency 162.0125 MHz with intervals of 12.5 kHz, excluding frequencies contained within the sub-band 173.2-173.4 MHz.

CONDITIONS AND LIMITATIONS

- 1. Narrowband Operations. Narrowband assignments (with a necessary bandwidth of less than 12.5 kHz) may be authorized on the center frequencies identified in this plan.
- 2. Wideband Operations. Wideband assignments (with necessary bandwidths equal to or greater than 12.5 kHz) for new systems are not authorized. Renewals for wideband assignments may be granted with the understanding that operations are subject to the provisions set forth in paragraph 2a below and Section 5.3.5 of this Manual. As an exception, NOAA Weather Radio operations on channels in the frequency range 162.3625-162.5875 MHz may continue to operate with necessary bandwidths equal to 16 kHz. The Automatic Identification System (AIS) (162.025 MHz) will also continue to operate with a 25 kHz bandwidth pursuant to the International Telecommunication Union (ITU) and International Maritime Organization (IMO).
- a. Wideband operations may continue after December 31, 2006 with the understanding that an agency with wideband operations ultimately bears responsibility to mitigate harmful interference (e.g. change to narrowband operations, alter technical operating characteristics, change frequency, or assist the narrowband user to find another frequency) within 180¹ days of notification of an adjacent narrowband use requirement. Agencies requiring use of frequencies for narrowband operations, where wideband operations overlap the proposed narrowband operations shall submit a frequency proposal as formal notice through the FAS assignment process after concluding that they do not have other available options. Prior to formal notification the agency requesting narrowband operations shall inform the agency(ies) with wideband operations of the intended use of the adjacent narrowband frequency (Section 8.2.2). If at any time prior to or within 60 days of formal notification, either agency concludes that they cannot identify between them a resolution, the agency with wideband operations shall submit documentation to the FAS

¹ For the purpose of this paragraph 180 days begins when the frequency proposal for the specific narrowband frequency first appears on an NTIA FAS Agenda.

substantiating the requirement for continued wideband operations and describing the options considered in their discussions with the narrowband user. Agencies with wideband operations who do not submit substantiating documentation to the FAS shall be considered in concurrence with the proposed narrowband operation. The FAS will evaluate the documentation and identify any options not previously considered or possibly not available to the two agencies involved. If the subcommittee cannot identify a solution that can be agreed by the two parties, the issue will be referred in accordance with Section 8.1.1 paragraph 4. In cases where no solution can be found, the wideband operations may continue on a non-interference basis.

- 3. Use of Coded Squelch. Coded squelch (squelch control techniques) will be used whenever this technique will promote more efficient use of the spectrum; e.g. use of fewer frequencies, sharing of frequencies, reduction or elimination of interference, etc.
- 4. Time Division Multiple Access (TDMA) Operations. TDMA systems, with at least 1 voice channel per 12.5 kHz, will be allowed and can be accommodated on adjacent 12.5 kHz channels listed in this channeling plan. The center frequency of the TDMA channel must be offset midway between the existing narrowband channels to avoid adjacent channel interference problems with existing or planned narrowband systems. Refer to Section 5.3.5 for technical standards.
- 5. Paired Frequency Operations. The channeling plan identifies 280 pairs of frequencies that are intended to be used for two-frequency simplex operations using equipment operating with a necessary bandwidth less than 12.5 kHz. The paired-use portion includes 359 channels, however 79 of these channels cannot be used for paired use due to existing limitations on the use of one of the frequencies that comprise these pairs (i.e., the 19 frequencies allotted for the NOAA weather radios, the 17 frequencies contained within the non-federal sub-band 173.2-173.4 MHz, and 43 frequencies designated for other specified use by US footnote).
- a. For paired frequency operations, the frequencies in the range 162.0500-166.4875 MHz will be used for land station receive (or mobile transmit), and frequencies in the range 169.5125-173.9875 MHz will be used for land station transmissions (or mobile receive).
- b. Base stations with a power not greater than 125 watts are permitted to transmit in the range 162.0500-166.4875 MHz for access to the repeater.
 - c. Mobile and base stations are permitted to use repeater transmit frequencies for talk-around communications.
- d. Unpaired single frequency operations may be authorized using either of the paired frequencies, except pairs allotted AGA, if the requesting agency believes it to be a more effective use of the spectrum. All such assignments must bear the Record Note S396 (see Annex A). However, as long as an agency has assignments for unpaired single frequency operations on frequencies designated for paired operations, that agency shall not be authorized paired frequency assignments on designated paired frequencies allotted AGA, unless justified otherwise.
- e . An agency may use any of their allotted frequencies in the range 162.0500-166.4875 MHz and any of their allotted frequencies in the range 169.5125-173.9875 MHz to make up a single channel pair.
- f. An agency may use any of their allotted frequencies in the range 166.5-169.5 MHz and any of their allotted frequencies in the ranges 162.0500-166.4875 MHz and 169.5125-173.9875 MHz to make up a single channel pair if the requesting agency believes it to be more effective use of the spectrum and if it complies, in part, to the provisions of paragraph 5.a.
- g. Existing assignments that do not conform to the provisions of this paragraph and assignments that were converted or are converting to comply with the narrowband mandate are grand fathered until a replacement to those systems are necessary. Additionally, expansion of existing systems will continue to be authorized on the system's current operating frequencies. After January 1, 2019, all assignments must conform to the provisions of paragraph 5a through 5f. After April 1, 2004, assignments for new systems (i.e., those without the Record Note S391) will be approved only if they follow the provisions of paragraph 5a through 5f.
- 6. Single Frequency Operations. The channeling plan identifies 382 center frequencies that are intended to be used for single frequency operations with necessary bandwidths less than 12.5 kHz. The number of frequencies available for single frequency operations includes the 241 center frequencies contained in the frequency range 166.5-169.5 MHz plus those that cannot be used for paired operations in the remainder of the band.
- 7. Use of the Band by Military Agencies. Use of the band 162-174 MHz by the military agencies is limited to non-tactical or intra-base radio operations with the following provisions:
 - a. Frequency assignments may be authorized on the center frequencies designated AF/AR.
- b. Frequency assignments for certified trunked systems may be authorized on the center frequencies allotted primarily for non-military agencies or AGA, subject to the conditions imposed on the NTIA certification of spectrum support and coordination between the affected agencies. The priority note P074 shall be applied to assignments on center frequencies allotted primarily for non-military agencies and those allotted for shared use, unless the

agency(ies) to which the frequency is primarily allotted agrees to waive this requirement. Applicant agencies obtaining waivers to the imposition of P074 on any assignment shall include in the assignment application the coordination note C095 (see Section 9.8.2, paragraph 18, and Annex A). If a waiver agreement contains any special arrangements, the terms or text of the arrangements must be submitted to the FAS Secretary, where an FAS administrative document number will be assigned. Reference to these arrangements (using the FAS administrative document number as a reference) also shall be included in the frequency assignment application as an *M002 note entry in the Circuit Remarks (see Section 9.8.2, paragraph 39k, Annex A).

- c. Frequency assignments for purposes other than trunked systems may be authorized on the center frequencies allotted primarily for non-military agencies or AGA, provided the proper selection and coordination procedures have been followed, and provided the priority note P074 is applied to each such assignment.
- 8. Exceptions to the above conditions, limitations, and frequency selection/coordination procedures will be considered by the FAS on a case-by-case basis.

4.3.8 Splinter Channel Assignment Plan in the band 162-174 MHz (12.5 kHz plan)

The frequencies shown in this plan are available for assignment to all federal agencies in accordance with allocation footnote G5 and as specified herein.

162.596875 ²	163.396875 ²	164.0^{1}	165.796875 ²	166.421875^2	167.196875 ²	171.221875^2
.6 ¹	.41	164.003125^2	.81	$.425000^{1}$	$.2^{1}$	$.225^{1}$
$.603125^{2}$	$.403125^{2}$	$.009375^{2}$	$.803125^{2}$	$.428125^{2}$	$.203125^{2}$	$.228125^{2}$
$.796875^{2}$	$.596875^{2}$	$.0125^{1}$	$.809375^{2}$	$.646875^{2}$	$.796875^{2}$	$.396875^{2}$
.81	.61	$.015625^{2}$	$.8125^{1}$	$.650000^{1}$.81	.41
$.803125^{2}$	$.603125^{2}$	$.846875^{2}$	$.815625^{2}$	$.653125^2$	$.803125^{2}$	171.403125^2
$.809375^{2}$	$.609375^{2}$	$.85^{1}$		$.659375^{2}$	$.809375^{2}$	$.409375^{2}$
$.81250^{1}$	$.6125^{1}$	$.853125^{2}$		$.662500^{1}$	$.8125^{1}$	$.4125^{1}$
$.815625^{2}$	$.615625^{2}$			$.665625^2$	$.815625^{2}$	$.415625^{2}$
	$.796875^{2}$					
	$.8^{1}$					
	$.803125^{2}$					
	163.996875^2					

¹ These frequencies are available for operations requiring a bandwidth up to 11 kHz.

CONDITIONS FOR USE

- 1. Use of voice or data with emissions less than 12.5 kHz on footnote one channels is authorized. New users shall ensure that they do not interfere with low power operations.
- 2. The technical standards applicable to the use of the channels listed above are shown in Section 5.3.6.
- 3. Directional antennas shall be used where practicable on point-to-point circuits.
- 4. Transmitter output power shall not exceed 5 watts.
- 5. Wherever practical, frequencies in the 406.1-420 MHz band, (Section 4.3.9) or the 932.5-935 and 941.5-944 MHz bands, (Section 4.3.14) should be used in lieu of the above frequencies.
- 6. Exceptions to these conditions will be considered on a case-by-case basis.

4.3.9 Channeling Plan for Assignments in the Band 406.1-420 MHz

This plan is a guide for identifying center frequencies for assignments normally with necessary bandwidths of 6.25 kHz or 12.5 kHz. This plan contains two tables, Table 1 contains center frequencies for channel pairs and Table 2 contains center frequencies for single frequency operations. This plan also includes conditions and limitation for use of assignments in the band 406.1-420 MHz. The addition of the 6.25 kHz channel spacing supports agencies purchasing equipment capable of using this bandwidth. There is no requirement for agencies to transition to 6.25 kHz Channels.

CONDITIONS AND LIMITATIONS

² These frequencies are available for operations requiring a bandwidth up to 5 kHz.

- 1. Transition. To allow for an orderly transition from previous channel plans to this plan, the following apply:
- a. Agencies having assignments on, or overlapping, frequencies allotted for primary use by other agencies, shall make every attempt to move their operations to frequencies allotted primarily for their own use, or to frequencies allotted for their shared use. Agencies must complete all moves by the earliest possible date.
- b. Any wideband assignment authorized prior to December 31, 2007, and continued in use after that date, which is on or overlaps a narrowband frequency allotted for primary use by another agency, shall be vacated by the using agency or agencies within 180 days of a formal notice of requirement from the agency allotted the frequency. The notifying agency must demonstrate a valid requirement for the frequency and the FAS recommends the using agency vacate the assignment.
- 2. Narrowband Operations. Agencies may request narrowband assignments on the center frequencies shown in Table 1 and Table 2 for for transmitters with necessary bandwidths less than 12.5 kHz. Agencies requesting new narrowband assignments adjacent to wideband assignments (bandwidths 12.5 kHz or greater), must consider that additional distance separation may be required due to the increased potential for adjacent channel interference, and then only after coordination/notification with affected agencies.
- 3. Wideband Operations. NTIA may authorize renewal of assignments to existing stations with necessary bandwidths of 12.5 kHz or greater. In addition, NTIA may authorize assignments for expansion of stations within existing networks operating with bandwidths of 12.5 kHz or greater, but all such assignments must bear Special Note S391 (see Annex A). By January 1, 2008, all assignments and equipment must conform to the provisions set forth in paragraph 1, above, and Section 5.3.5 of this Manual. The Automated Surface Observing System (ASOS) operations centered on frequencies 410.075 and 410.950 MHz may continue to operate with necessary bandwidths greater than 12.5 kHz, but less than 25 kHz. Exceptions to these rules may be authorized on a case-by-case basis, provided the assignment with bandwidth(s) of 12.5 kHz or greater is needed to satisfy requirements and , has been properly coordinated with all affected agencies, and has been recommended for approval by the FAS. However, the rule outlined in subparagraph 1.b, above, applies.
- 4. Use of Coded Squelch. Use coded squelch techniques whenever this technique will promote more efficient use of the spectrum (e.g., use of fewer frequencies, sharing frequencies, or reduction or elimination of interference).
- 5. Time Division Multiple Access (TDMA) Operations. TDMA systems with at least one voice channel per 12.5 kHz will be allowed and accommodated on adjacent 12.5 kHz center frequencies listed in this channeling plan. The center frequency of the TDMA emission must be offset midway between the center frequencies listed in this plan to limit adjacent channel interference problems with existing or planned narrowband operations. Refer to Section 5.3 of this Manual for technical details.
- 6. Paired Frequency Operations. Table 1 contains pairs of frequencies used primarily for two-frequency simplex operations using equipment operating with a necessary bandwidth less than 12.5 kHz.
- a. For paired frequency operations, use the frequencies in the range 406.1125-410.9875 MHz for land station transmissions (or mobile receive), and use the frequencies in the range 415.1125-419.9875 MHz for land station receive (or mobile transmit).
- b. Base stations can transmit with an operating power of 125 watts or less in the range 415.1125-419.9875 MHz to access a repeater.
 - c. Mobile stations are permitted to use repeater transmit frequencies for talk-around communications.
- d. NTIA may authorize unpaired single frequency operations using either of the paired frequencies, except those allotted AGA, if the requesting agency believes it to be a more effective use of the spectrum. All such assignments must bear Special Note S396 (see Annex A). However, as long as an agency has assignments for unpaired single frequency operations on frequencies listed in Table 1, that agency shall not be authorized paired frequency assignments on those frequencies in Table 1 allotted AGA, unless justified.
 - e. Agencies will first propose frequency pairs allotted primarily for their own use from the Table 1 structure.
- f. If there are no agency allotted structured pairs available, the requesting agency or agencies must propose frequency pairs allotted primarily for AGA use from the Table 1 structure.
- g. If there are no AGA allotted structured pairs available, an agency may use any of their allotted frequencies in the range 406.1125-410.9875 MHz and any of their allotted frequencies in the range 415.1125-419.9875 MHz to make up a single channel pair. This is if the requesting agency believes this is more effective spectrum use and if it complies, in part to the provisions of paragraph 6.a.
- h. If a channel pair cannot be found from the transmit and receive ranges, an agency may use any of their allotted frequencies in the range 406.1125-410.9875 MHz and any of their allotted frequencies in the ranges 411.000-

- 415.1000 MHz or 415.1125-419.9875 MHz to make up a single channel pair. This is if the requesting agency believes it to be more effective spectrum use.
- i. Existing narrowband assignments that do not conform to the provisions of this paragraph are grand fathered until January 1, 2022. Additionally, authorizations expanding existing narrowband systems will continue within this period.
- 7. Single Frequency Operations. Table 2 contains the center frequencies used for single frequency operations with necessary bandwidths less than 12.5 kHz.
- 8. Use of the Band by Military Agencies. Use of the band 406.1-420 MHz by the military agencies is limited to non-tactical or intra-base radio operations with the following provisions:
 - a. Frequency assignments may be authorized on center frequencies allotted primarily for DOD.
- b. Frequency assignments for certified trunked systems may be authorized on the center frequencies allotted primarily for non-military agencies or AGA, subject to the conditions imposed on the NTIA certification of spectrum support and coordination between the affected agencies. The priority note P076 shall be applied to assignments on center frequencies allotted primarily for non-military agencies and those allotted for shared use, unless the agency(ies) to which the frequency is primarily allotted agrees to waive this requirement. Applicant agencies obtaining waivers to the imposition of P076 on any assignment shall include in the assignment application the coordination note C095 (see Section 9.8.2, paragraph 18, and Annex A). If a waiver agreement contains any special arrangements, the terms or text of the arrangements must be submitted to the FAS Secretary, where an FAS administrative document number will be assigned. Reference to these arrangements (using the FAS administrative document number as a reference) also shall be included in the frequency assignment application as an *M002 note entry in the Circuit Remarks (see Section 9.8.2, paragraph 39k, Annex A).
- c. Frequency assignments for purposes other than trunked systems may be authorized on the center frequencies allotted primarily for non-military agencies or AGA, provided the proper selection and coordination procedures have been followed, and provided the priority note P076 is applied to each such assignment.

TABLE 1: Paired Channels				
Center Frequency	Center Frequency	Center Frequency	Center Frequency	
12.5KHz	6.25KHz	12.5KHz	6.25KHz	
406.1125	406.109375	415.1125	415.109375	
	406.115625		415.115625	
406.1250	406.121875	415.1250	415.121875	
	406.128125		415.128125	
406.1375	406.134375	415.1375	415.134375	
	406.140625		415.140625	
406.1500	406.146875	415.1500	415.146875	
	406.153125		415.153125	
406.1625	406.159375	415.1625	415.159375	
	406.165625		415.165625	
406.1750	406.171875	415.1750	415.171875	
	406.178125		415.178125	
406.1875	406.184375	415.1875	415.184375	
	406.190625		415.190625	
406.2000	406.196875	415.2000	415.196875	
	406.203125		415.203125	
406.2125	406.209375	415.2125	415.209375	
	406.215625		415.215625	
406.2250	406.221875	415.2250	415.221875	
	406.228125		415.228125	

TABLE 1: Paired Channels					
Center	Center	Center	Center		
Frequency 12.5KHz	Frequency 6.25KHz	Frequency 12.5KHz	Frequency 6.25KHz		
406.2375	406.234375	415.2375	415.234375		
	406.240625		415.240625		
406.2500	406.246875	415.2500	415.246875		
	406.253125		415.253125		
406.2625	406.259375	415.2625	415.259375		
	406.265625		415.265625		
406.2750	406.271875	415.2750	415.271875		
	406.278125		415.278125		
406.2875	406.284375	415.2875	415.284375		
	406.290625		415.290625		
406.3000	406.296875	415.3000	415.296875		
	406.303125		415.303125		
406.3125	406.309375	415.3125	415.309375		
	406.315625		415.315625		
406.3250	406.321875	415.3250	415.321875		
	406.328125		415.328125		
406.3375	406.334375	415.3375	415.334375		
	406.340625		415.340625		
406.3500	406.346875	415.3500	415.346875		
	406.353125		415.353125		

TABLE 1: Paired Channels			
Center	Center	Center	Center
Frequency 12.5KHz	Frequency 6.25KHz	Frequency 12.5KHz	Frequency 6.25KHz
406.3625	406.359375	415.3625	415.359375
400.3023	406.365625	413.3023	415.365625
406.0750	406.371875	415.2550	415.371875
406.3750	406.378125	415.3750	415.378125
406 2075	406.384375	415.2075	415.384375
406.3875	406.390625	415.3875	415.390625
406.4000	406.396875	415.4000	415.396875
400.4000	406.403125	413.4000	415.403125
406 4125	406.409375	415 4125	415.409375
406.4125	406.415625	415.4125	415.415625
406.4250	406.421875	415 4250	415.421875
400.4230	406.428125	415.4250	415.428125
406.4375	406.434375	415.4375	415.434375
400.4373	406.440625	413.43/3	415.440625
406.4500	406.446875	415.4500	415.446875
400.4300	406.453125	415.4500	415.453125
106 1625	406.459375	415 4625	415.459375
406.4625	406.465625	415.4625	415.465625
406.4750	406.471875	415.4750	415.471875
400.4730	406.478125		415.478125
406.4875	406.484375	415.4875	415.484375
400.4673	406.490625		415.490625
406.5000	406.496875	415.5000	415.496875
400.3000	406.503125	415.5000	415.503125
406.5125	406.509375	415.5125	415.509375
400.5125	406.515625	413.3123	415.515625
406.5250	406.521875	415.5250	415.521875
400.3230	406.528125	413.3230	415.528125
406.5375	406.534375	415.5375	415.534375
400.5575	406.540625	413.3373	415.540625
406.5500	406.546875	415.5500	415.546875
400.5500	406.553125	413.3300	415.553125
406.5625	406.559375	415,5625	415.559375
700.3023	406.565625	713.3023	415.565625
406.5750	406.571875	415.5750	415.571875
400.5750	406.578125	413.3730	415.578125
406.5875	406.584375	415.5875	415.584375
T00.0013	406.590625	713.3073	415.590625
406.6000	406.596875	415.6000	415.596875
+00.0000	406.603125	713.0000	415.603125
406.6125	406.609375		415.609375
700.0123	406.615625	415.6125	415.615625

TABLE 1: Paired Channels			
Center Frequency 12.5KHz	Center Frequency 6.25KHz	Center Frequency 12.5KHz	Center Frequency 6.25KHz
	406.621875		415.621875
406.6250	406.628125	415.6250	415.628125
	406.634375		415.634375
406.6375	406.640625	415.6375	415.640625
	406.646875		415.646875
406.6500	406.653125	415.6500	415.653125
	406.659375		415.659375
406.6625	406.665625	415.6625	415.665625
	406.671875		415.671875
406.6750	406.678125	415.6750	415.678125
	406.684375		415.684375
406.6875	406.690625	415.6875	415.690625
407 7000	406.696875	415 7000	415.696875
406.7000	406.703125	415.7000	415.703125
406.7105	406.709375	415 5105	415.709375
406.7125	406.715625	415.7125	415.715625
406.7050	406.721875	415 5250	415.721875
406.7250	406.728125	415.7250	415.728125
406 7275	406.734375	415 7275	415.734375
406.7375	406.740625	415.7375	415.740625
106 7500	406.746875	415.7500	415.746875
406.7500	406.753125		415.753125
406.7625	406.759375	415.7625	415.759375
400.7023	406.765625	413.7023	415.765625
406.7750	406.771875	415.7750	415.771875
400.7730	406.778125	415.7750	415.778125
406.7875	406.784375	415.7875	415.784375
400.7873	406.790625	413.7673	415.790625
406.8000	406.796875	415.8000	415.796875
400.0000	406.803125	413.0000	415.803125
406.8125	406.809375	415.8125	415.809375
400.0123	406.815625	413.0123	415.815625
406.8250	406.821875	415.8250	415.821875
400.0230	406.828125	413.0230	415.828125
406.8375	406.834375	415.8375	415.834375
700.0373	406.840625	713.0373	415.840625
406.8500	406.846875	415.8500	415.846875
.00.0500	406.853125	110.0000	415.853125
406.8625	406.859375	415.8625	415.859375
.00.0023	406.865625	110.0020	415.865625
406.8750	406.871875	415.8750	415.871875
+00.0730	406.878125	413.0730	415.878125

TABLE 1: Paired Channels			
Center	Center	Center	Center
Frequency 12.5KHz	Frequency 6.25KHz	Frequency 12.5KHz	Frequency 6.25KHz
	406.884375		415.884375
406.8875	406.890625	415.8875	415.890625
	406.896875		415.896875
406.9000	406.903125	415.9000	415.903125
	406.909375		415.909375
406.9125	406.915625	415.9125	415.915625
106.0250	406.921875	415.0250	415.921875
406.9250	406.928125	415.9250	415.928125
106 0275	406.934375	415.0275	415.934375
406.9375	406.940625	415.9375	415.940625
106.0500	406.946875	415.0500	415.946875
406.9500	406.953125	415.9500	415.953125
406.9625	406.959375	415.0625	415.959375
400.9023	406.965625	415.9625	415.965625
406.0750	406.971875	415.0750	415.971875
406.9750	406.978125	415.9750	415.978125
406.0975	406.984375	415 0075	415.984375
406.9875	406.990625	415.9875	415.990625
407.0000	406.996875	416.0000	415.996875
407.0000	407.003125		416.003125
407.0125	407.009375	416.0125	416.009375
407.0123	407.015625		416.015625
407.0250	407.021875	416.0250	416.021875
407.0230	407.028125	410.0230	416.028125
407.0375	407.034375	416.0375	416.034375
407.0373	407.040625	410.0373	416.040625
407.0500	407.046875	416.0500	416.046875
407.0300	407.053125	410.0300	416.053125
407.0625	407.059375	416.0625	416.059375
407.0023	407.065625	410.0023	416.065625
407.0750	407.071875	416.0750	416.071875
407.0730	407.078125	410.0730	416.078125
407.0875	407.084375	416.0875	416.084375
407.0075	407.090625	410.0073	416.090625
407.1000	407.096875	416.1000	416.096875
407.1000	407.103125	410.1000	416.103125
407.1125	407.109375	416.1125	416.109375
.07.1123	407.115625	710.1123	416.115625
407.1250	407.121875	416.1250	416.121875
107.1230	407.128125		416.128125
407.1375	407.134375	416.1375	416.134375
407.1373	407.140625		416.140625

Center Frequency 12.5KHz Center Frequency 6.25KHz Center Frequency 12.5KHz 416.146875 416.146875 416.153125 416.153125 416.153125 416.153125 416.159375 416.159375 416.159375 416.165625 416.17875 416.17875 416.17875 416.17875 416.178125 416.178125 416.178125 416.178125 416.178125 416.178125 416.178125 416.178125 416.178125 416.178125 416.178125 416.178125 416.178125 416.178125 416.178125 416.178125 416.178125 416.1813125 416.178125 416.1813125 416.1813125 416.1813125 416.1813125 416.1813125 416.1813125 416.1813125 416.1813125 416.1813125 416.1813125 416.1813125 416.1813125 416.1813125 416.1813125 416.290373 416.290373 416.221873 416.221873 416.23125 416.23125 416.23125 <th< th=""><th colspan="4">TABLE 1: Paired Channels</th></th<>	TABLE 1: Paired Channels			
407.1500 407.146875 407.153125 416.1500 416.146875 416.153125 407.1625 407.159375 407.17875 407.178125 416.1625 416.165625 416.159375 416.165625 407.1750 407.171875 407.184375 407.190625 416.1750 416.178125 416.178125 416.184375 416.190625 407.2000 407.196875 407.203125 407.203125 416.2000 416.203125 416.203125 416.203125 407.215625 407.221875 407.221875 407.234375 407.240625 416.2250 416.2375 416.2375 416.2375 416.240625 416.2250 416.2375 416.234375 416.240625 407.2500 407.253125 407.253125 407.253125 407.253125 407.278125 407.278125 407.278125 407.278125 407.284375 407.290625 407.290625 407.303125 407.3000 407.303125 407.303125 407.303125 407.33125 407.33125 407.33125 407.33125 407.33125 407.33125 407.33125 407.33125 407.33125 407.33125 407.33125 407.33125 407.33125 407.33125 407.33125 407.33475 407.33475 407.33475 407.33475 407.33475 407.334875 407.334875 407.3350 407.3350 407.335375 407.336625 407.359375 407.359375 407.378125 407.384375 <br< th=""><th>Frequency</th><th>Frequency</th><th>Frequency</th><th>Frequency</th></br<>	Frequency	Frequency	Frequency	Frequency
407.1500 407.153125 416.1500 416.153125 407.1625 407.159375 416.165625 416.165625 407.1750 407.171875 416.1750 416.17875 407.1875 407.178125 416.1750 416.178125 407.1875 407.184375 416.1875 416.184375 407.2000 407.196875 416.2000 416.196875 407.203125 407.203125 416.2000 416.203125 407.215625 407.203125 416.2125 416.209375 407.2250 407.221875 416.2250 416.221875 407.2375 407.246875 416.2375 416.246875 407.2500 407.246875 416.2500 416.246875 407.2501 407.259375 416.2500 416.246875 407.2750 407.271875 416.2655 416.271875 407.2875 407.284375 416.2750 416.271875 407.3000 407.284375 416.2875 416.271875 407.3001 407.303125 416.3000 416.284375 <tr< td=""><td>12.5KHz</td><td></td><td>12.5KHz</td><td></td></tr<>	12.5KHz		12.5KHz	
407.1625 407.159375 416.1625 416.165625 407.1750 407.171875 416.17875 416.171875 407.1875 407.184375 416.17875 416.178125 407.1875 407.184375 416.184375 416.184375 407.2000 407.196875 416.2000 416.196875 407.2125 407.203125 416.2025 416.203125 407.2250 407.221875 416.2125 416.221875 407.2375 407.224825 416.2250 416.234375 407.234375 416.2375 416.246875 416.246625 407.2500 407.246875 416.2500 416.24875 407.253125 416.2500 416.24875 416.246875 407.2502 407.259375 416.2500 416.253125 407.2750 407.271875 416.26525 416.271875 407.2875 407.284375 416.2875 416.271875 407.3000 407.296875 416.2875 416.278875 407.30125 407.309375 416.3000 416.3030125	407.1500		416.1500	
407.1625 407.17505 416.165625 416.165625 416.171875 407.1750 407.178125 416.1750 416.178125 416.178125 407.1875 407.184375 416.184375 416.190625 416.190625 407.2000 407.196875 416.2000 416.196875 416.203125 407.2125 407.203125 416.2000 416.20375 416.20375 407.2250 407.21875 416.2250 416.215625 407.2375 407.224825 416.2250 416.234375 416.240625 407.2375 407.246875 416.2500 416.246875 416.240625 407.2500 407.246875 416.2500 416.254875 416.254875 407.2550 407.259375 416.2625 416.259375 416.25625 407.2750 407.271875 416.278125 416.278125 407.2875 407.296625 416.2875 416.278125 407.3000 407.296875 416.3000 416.296875 416.303125 407.3125 407.315625 416.3125 416.30375 </td <td></td> <td></td> <td></td> <td></td>				
407.1750 407.171875 416.171875 416.171875 416.178125 407.1875 407.184375 416.1875 416.184375 416.184375 416.190625 407.2000 407.196875 416.2000 416.196875 416.203125 416.203125 407.2125 407.209375 416.2125 416.209375 416.215625 416.2125 416.215625 416.215625 416.21875 416.21875 416.21875 416.221875 416.221875 416.221875 416.221875 416.221875 416.221875 416.221875 416.221875 416.221875 416.221875 416.221875 416.224625 416.240625 416.246875 416.240625 416.246875 416.246875 416.246875 416.246875 416.253125 416.253125 416.253125 416.253125 416.253125 416.253125 416.253125 416.253125 416.25625 416.25625 416.25625 416.25625 416.25625 416.259375 416.25625 416.25875 416.25875 416.25875 416.278125 416.278125 416.278125 416.278125 416.278125 416.29625 416.296	407.1625		416.1625	
407.1750 407.178125 416.1750 416.178125 407.1875 407.184375 416.1875 416.184375 407.2000 407.196875 416.2000 416.196875 407.20125 407.203125 416.2000 416.203125 407.215625 407.215625 416.2125 416.209375 407.2250 407.221875 416.2250 416.221875 407.2375 407.240625 416.2375 416.246875 407.2500 407.246875 416.2500 416.246875 407.259375 416.2500 416.253125 407.2625 407.259375 416.2625 416.253125 407.2750 407.259375 416.2625 416.253125 407.2750 407.271875 416.2625 416.253125 407.2750 407.271875 416.2875 416.271875 407.3000 407.29625 416.32875 416.290625 407.30125 407.309375 416.3000 416.296875 407.321875 407.315625 416.3125 416.302875 407.3375 <td></td> <td></td> <td></td> <td></td>				
407.1875 407.190625 416.1875 416.184375 407.2000 407.190625 416.2000 416.190625 407.2001 407.203125 416.2000 416.196875 407.2125 407.209375 416.2125 416.20375 407.2250 407.221875 416.2250 416.221875 407.2375 407.240625 416.2375 416.234375 407.2500 407.246875 416.2500 416.246875 407.2501 407.259375 416.2625 416.253125 407.2625 407.259375 416.2625 416.259375 407.2750 407.271875 416.2750 416.278125 407.2875 407.284375 416.2875 416.284375 407.3000 407.296875 416.3000 416.284375 407.3125 407.309375 416.3000 416.309375 407.3125 407.315625 416.3125 416.309375 407.3250 407.321875 416.3325 416.33250 407.3375 407.346625 416.3350 416.334375	407.1750		416.1750	
407.1875 407.19625 416.1875 416.190625 407.2000 407.196875 416.2000 416.196875 407.203125 416.2000 416.203125 407.2186 407.209375 416.2125 416.209375 407.2250 407.221875 416.2250 416.221875 407.234375 407.240625 416.2375 416.24875 407.2500 407.246875 416.2500 416.246875 407.253125 416.2500 416.246875 416.253125 407.2652 407.253125 416.26525 416.259375 407.271875 416.2625 416.259375 416.278125 407.2750 407.271875 416.2750 416.278125 407.284375 407.290625 416.2875 416.290625 407.3000 407.296875 416.3000 416.296875 407.3125 407.303125 416.3125 416.303125 407.328175 416.3125 416.30375 416.309375 407.328175 407.340625 416.3250 416.328125 407.356				
407.2000 407.196875 407.203125 416.2000 416.196875 416.203125 407.215625 407.20375 407.215625 416.2125 416.215625 416.209375 416.215625 407.2250 407.221875 407.234375 407.240625 416.2250 416.2375 416.221875 416.246875 416.246875 416.234375 416.246875 407.2500 407.240625 407.253125 416.2500 416.253125 416.253125 416.253125 407.2652 407.259375 407.278125 416.2625 416.265625 416.27875 416.278125 407.2750 407.278125 407.290625 416.2875 416.284375 407.3000 416.284375 416.284375 416.3000 416.303125 416.296875 416.3000 416.303125 407.3125 407.303125 407.315625 416.3125 416.3125 416.309375 416.315625 416.328125 407.3250 407.321875 407.334375 407.340625 416.3350 416.334375 416.334375 416.359375 416.359375 416.359375 407.365625 416.36525 416.359375 416.378125 407.3750 407.378125 407.384375 407.390625 416.3875 416.390625 416.390625 416.390625 407.3875 407.390625 407.390625 416.3000 416.390625 416.390625 407.3870 407.386875 407.390625 416.3875 416.390625 407.390625 407.3000 416.390625 416.390625	407.1875		416.1875	
407.2000 407.203125 416.2000 416.203125 407.215625 407.209375 416.2125 416.209375 407.2250 407.221875 416.2250 416.221875 407.234375 416.2250 416.221875 407.2375 407.240625 416.2375 416.234375 407.2500 407.240625 416.2500 416.246875 407.253125 416.2500 416.253125 407.26525 407.259375 416.2625 416.259375 407.2750 407.271875 416.2625 416.259375 407.2750 407.278125 416.2750 416.278125 407.284375 416.2875 416.278125 416.278125 407.38125 416.32875 416.284375 416.284375 407.3000 407.296875 416.3000 416.296875 407.3125 407.303125 416.3000 416.309375 407.3250 407.321875 416.3125 416.315625 407.3500 407.346875 416.33375 416.346875 407.35025 407.3593				
407.2125 407.209375 416.2125 416.209375 407.2250 407.221875 416.2250 416.21875 407.2250 407.228125 416.2250 416.221875 407.234375 407.240625 416.2375 416.234375 407.2500 407.240625 416.2500 416.246875 407.253125 407.259375 416.2625 416.259375 407.271875 407.271875 416.2750 416.271875 407.278125 416.284375 416.284375 416.284375 407.284375 407.290625 416.2875 416.296875 407.3000 407.303125 416.3000 416.303125 407.3125 407.309375 416.3125 416.309375 407.328125 416.3125 416.309375 416.321875 407.3250 407.328125 416.3250 416.321875 407.334375 416.3250 416.328125 416.328125 407.3500 407.346875 416.3500 416.346875 407.350125 407.365625 416.3500 416.353125 <	407.2000		416.2000	
407.2125 407.215625 416.2125 416.215625 407.2250 407.221875 416.2250 416.221875 407.2375 407.234375 416.234375 416.234375 407.2500 407.246875 416.2375 416.246875 407.253125 407.253125 416.2500 416.253125 407.2625 407.259375 416.2625 416.259375 407.2750 407.271875 416.26525 416.271875 407.278125 407.278125 416.2875 416.284375 407.2875 407.290625 416.2875 416.290625 407.3000 407.296875 416.3000 416.396875 407.3125 407.309375 416.3125 416.309375 407.3250 407.321875 416.3125 416.309375 407.325125 407.334375 416.3250 416.321875 407.3500 407.346875 416.3375 416.328125 407.3500 407.359375 416.3500 416.359375 407.3625 407.359375 416.3625 416.359375				
407.2250 407.221875 416.2250 416.228125 407.2375 407.234375 416.2375 416.234375 407.2500 407.246875 416.2500 416.246875 407.2501 407.253125 416.2500 416.246875 407.2625 407.259375 416.2625 416.259375 407.2750 407.271875 416.2625 416.271875 407.2751 407.278125 416.2750 416.278125 407.284375 407.290625 416.2875 416.284375 407.3000 407.296875 416.3000 416.296875 407.3125 407.309375 416.3125 416.309375 407.32187 407.321875 416.3125 416.309375 407.3250 407.321875 416.3250 416.321875 407.3375 407.346875 416.3375 416.328125 407.3500 407.346875 416.3500 416.346875 407.35012 407.359375 416.3500 416.359375 407.37812 407.378125 416.3625 416.359375 <tr< td=""><td>407.2125</td><td></td><td>416.2125</td><td></td></tr<>	407.2125		416.2125	
407.2250 407.228125 416.2250 416.228125 407.2375 407.234375 416.234375 416.234375 407.2500 407.246875 416.2500 416.246875 407.253125 416.2500 416.246875 407.253125 416.2500 416.253125 407.2625 407.259375 416.2625 416.259375 407.2750 407.271875 416.2750 416.271875 407.278125 416.2750 416.278125 407.284375 416.2875 416.284375 407.290625 416.2875 416.296875 407.3000 407.296875 416.3000 416.303125 407.3125 407.309375 416.3125 416.309375 407.321875 407.321875 416.3125 416.321875 407.328125 416.3250 416.321875 416.328125 407.3375 407.346875 416.3375 416.346875 407.3500 407.346875 416.3500 416.353125 407.3625 407.378125 416.36525 416.359375		407.215625		416.215625
407.2375 407.234375 416.2375 416.234375 407.240625 407.240625 416.2375 416.240625 407.2500 407.246875 416.2500 416.253125 407.2625 407.259375 416.2625 416.259375 407.2750 407.271875 416.2750 416.278125 407.2875 407.284375 416.2875 416.284375 407.3000 407.296875 416.3000 416.296875 407.3125 407.309375 416.3000 416.303125 407.3125 407.315625 416.3125 416.309375 407.328125 416.3250 416.321875 416.328125 407.328125 416.3250 416.328125 416.328125 407.3375 407.346875 416.3375 416.346875 416.346875 407.3500 407.346875 416.3500 416.346875 416.353125 407.3501 407.365625 416.3500 416.359375 416.359375 407.3625 407.371875 416.365625 416.371875 416.378125 <t< td=""><td>407.2250</td><td>407.221875</td><td>416.2250</td><td>416.221875</td></t<>	407.2250	407.221875	416.2250	416.221875
407.2375 407.240625 416.2375 416.240625 407.2500 407.246875 416.2500 416.246875 407.253125 407.253125 416.253125 407.2625 407.259375 416.2625 416.259375 407.2750 407.271875 416.2750 416.271875 407.2875 407.284375 416.2875 416.284375 407.3000 407.296875 416.3000 416.296875 407.3125 407.309375 416.3000 416.303125 407.315625 407.315625 416.3125 416.309375 407.3250 407.321875 416.3250 416.321875 407.3250 407.324875 416.33250 416.321875 407.3375 407.346875 416.3375 416.346875 407.3500 407.346875 416.3500 416.346875 407.3550 407.359375 416.365625 416.353125 407.378125 407.378125 416.371875 416.371875 407.3750 407.378125 416.3875 416.378125 407.38		407.228125		416.228125
407.240625 416.240625 407.2500 407.246875 416.2500 416.246875 407.253125 416.2500 416.253125 407.2625 407.259375 416.2625 416.259375 407.2750 407.271875 416.271875 416.271875 407.2875 407.284375 416.2875 416.284375 407.3000 407.296875 416.3000 416.296875 407.30125 407.309375 416.303125 416.3033125 407.3250 407.321875 416.3125 416.39375 407.3250 407.321875 416.3250 416.321875 407.340625 416.3375 416.346875 407.3500 407.346875 416.3500 416.346875 407.3501 407.359375 416.3500 416.353125 407.3625 407.365625 416.3625 416.359375 407.378125 416.378125 416.378125 407.378125 416.3875 416.378125 407.3875 407.384375 416.3875 416.396875 407.390625 416.38875 416.396875	407.2375	407.234375	416.2375	416.234375
407.2500 407.253125 416.2500 416.253125 407.2625 407.259375 416.2625 416.259375 407.2750 407.271875 416.2625 416.271875 407.278125 416.2750 416.271875 416.278125 407.284375 407.290625 416.2875 416.284375 407.3000 407.296875 416.3000 416.309375 407.3125 407.309375 416.3000 416.309375 407.321875 416.3125 416.309375 407.3250 407.321875 416.3250 416.321875 407.334375 416.3250 416.328125 407.3340625 416.3375 416.340625 407.3500 407.346875 416.3590 416.346875 407.365625 407.365625 416.3625 416.359375 407.378125 416.378125 416.378125 407.384375 416.3875 416.378125 407.384375 416.3875 416.378125 407.386525 407.390625 416.3875 416.396875 407.4000<		407.240625		416.240625
407.253125 416.253125 407.2625 407.259375 416.2625 416.259375 407.271875 407.271875 416.271875 416.271875 407.284375 407.284375 416.2875 416.284375 407.290625 407.290625 416.3000 416.296875 407.303125 407.309375 416.3000 416.309375 407.3125 407.315625 416.3125 416.309375 407.321875 407.321875 416.3250 416.321875 407.334375 416.3250 416.328125 407.334375 416.3375 416.340625 407.3500 407.346875 416.3500 416.346875 407.3625 407.359375 416.365025 416.359375 407.378125 416.371875 416.371875 416.371875 407.378125 416.3875 416.378125 416.384375 407.3875 407.384375 416.3875 416.384375 407.390625 407.390625 416.3000 416.396875	407 2500	407.246875	416.2500	416.246875
407.2625 407.265625 416.2625 416.265625 407.2750 407.271875 416.2750 416.271875 407.278125 416.2750 416.271875 416.278125 407.284375 407.290625 416.284375 416.290625 407.3000 407.296875 416.3000 416.296875 416.303125 407.3125 407.309375 416.3125 416.309375 416.315625 407.321875 407.321875 416.3250 416.321875 416.328125 407.3375 407.340625 416.3375 416.340625 416.340625 407.3500 407.346875 416.3500 416.346875 416.353125 407.3625 407.359375 416.3625 416.359375 416.365625 407.3750 407.371875 416.3750 416.378125 407.384375 407.384375 416.38875 416.390625 407.4000 407.396875 416.4000 416.396875	407.2300	407.253125	410.2300	416.253125
$\begin{array}{c} 407.265625 \\ 407.271875 \\ \hline 407.278125 \\ \hline \end{array} \begin{array}{c} 407.271875 \\ \hline 407.278125 \\ \hline \end{array} \begin{array}{c} 416.2750 \\ \hline \end{array} \begin{array}{c} 416.271875 \\ \hline 416.278125 \\ \hline \end{array} \begin{array}{c} 416.284375 \\ \hline \end{array} \begin{array}{c} 416.284375 \\ \hline \end{array} \begin{array}{c} 407.284375 \\ \hline \end{array} \begin{array}{c} 407.290625 \\ \hline \end{array} \begin{array}{c} 407.290625 \\ \hline \end{array} \begin{array}{c} 416.2875 \\ \hline \end{array} \begin{array}{c} 416.284375 \\ \hline \end{array} \begin{array}{c} 416.290625 \\ \hline \end{array} \begin{array}{c} 407.3000 \\ \hline \end{array} \begin{array}{c} 407.303125 \\ \hline \end{array} \begin{array}{c} 407.303125 \\ \hline \end{array} \begin{array}{c} 407.309375 \\ \hline \end{array} \begin{array}{c} 416.3000 \\ \hline \end{array} \begin{array}{c} 416.309375 \\ \hline \end{array} \begin{array}{c} 416.309375 \\ \hline \end{array} \begin{array}{c} 416.315625 \\ \hline \end{array} \begin{array}{c} 416.3125 \\ \hline \end{array} \begin{array}{c} 416.321875 \\ \hline \end{array} \begin{array}{c} 416.321875 \\ \hline \end{array} \begin{array}{c} 416.328125 \\ \hline \end{array} \begin{array}{c} 407.328125 \\ \hline \end{array} \begin{array}{c} 416.334375 \\ \hline \end{array} \begin{array}{c} 416.340625 \\ \hline \end{array} \begin{array}{c} 416.340625 \\ \hline \end{array} \begin{array}{c} 407.3500 \\ \hline \end{array} \begin{array}{c} 407.346875 \\ \hline \end{array} \begin{array}{c} 416.3500 \\ \hline \end{array} \begin{array}{c} 416.353125 \\ \hline \end{array} \begin{array}{c} 416.353125 \\ \hline \end{array} \begin{array}{c} 416.359375 \\ \hline \end{array} \begin{array}{c} 416.359375 \\ \hline \end{array} \begin{array}{c} 416.365625 \\ \hline \end{array} \begin{array}{c} 416.371875 \\ \hline \end{array} \begin{array}{c} 416.371875 \\ \hline \end{array} \begin{array}{c} 416.378125 \\ \hline \end{array} \begin{array}{c} 416.384375 \\ \hline \end{array} \begin{array}{c} 416.378125 \\ \hline \end{array} \begin{array}{c} 416.384375 \\ \hline \end{array} \begin{array}{c} 416.384375 \\ \hline \end{array} \begin{array}{c} 416.378125 \\ \hline \end{array} \begin{array}{c} 407.378125 \\ \hline \end{array} \begin{array}{c} 416.3875 \\ \hline \end{array} \begin{array}{c} 416.384375 \\ \hline \end{array} \begin{array}{c} 416.3865625 \\ \hline \end{array} \begin{array}{c} 416.384375 \\ \hline \end{array} \begin{array}{c} 416.384375 \\ \hline \end{array} \begin{array}{c} 416.3865625 \\ \hline \end{array} \begin{array}{c} 416.386375 $	407 2625	407.259375	416.2625	416.259375
407.2750 407.278125 416.2750 416.278125 407.284375 407.284375 416.2875 416.284375 407.3000 407.290625 416.3875 416.290625 407.3000 407.296875 416.3000 416.296875 407.3125 407.309375 416.303125 416.309375 407.321875 407.321875 416.3250 416.321875 407.328125 416.3250 416.328125 416.328125 407.3375 407.340625 416.3375 416.340625 407.3500 407.346875 416.3500 416.346875 407.3625 407.359375 416.3625 416.359375 407.3750 407.371875 416.3750 416.371875 407.378125 416.3750 416.378125 407.3875 407.390625 416.3875 416.390625 407.4000 407.396875 416.4000 416.396875	407.2023	407.265625		416.265625
$\begin{array}{c} 407.278125 \\ 407.284375 \\ \hline 407.290625 \\ \hline \end{array} \begin{array}{c} 416.284375 \\ \hline 407.290625 \\ \hline \end{array} \begin{array}{c} 416.2875 \\ \hline \end{array} \begin{array}{c} 416.284375 \\ \hline 416.290625 \\ \hline \end{array} \\ \begin{array}{c} 407.3000 \\ \hline \end{array} \begin{array}{c} 407.296875 \\ \hline 407.303125 \\ \hline \end{array} \begin{array}{c} 416.3000 \\ \hline \end{array} \begin{array}{c} 416.296875 \\ \hline \end{array} \begin{array}{c} 416.303125 \\ \hline \end{array} \\ \begin{array}{c} 407.3125 \\ \hline \end{array} \begin{array}{c} 407.309375 \\ \hline \end{array} \begin{array}{c} 416.3125 \\ \hline \end{array} \begin{array}{c} 416.309375 \\ \hline \end{array} \begin{array}{c} 416.3125 \\ \hline \end{array} \begin{array}{c} 416.3125 \\ \hline \end{array} \begin{array}{c} 416.3125 \\ \hline \end{array} \begin{array}{c} 416.321875 \\ \hline \end{array} \begin{array}{c} 416.321875 \\ \hline \end{array} \begin{array}{c} 416.321875 \\ \hline \end{array} \begin{array}{c} 416.328125 \\ \hline \end{array} \begin{array}{c} 416.328125 \\ \hline \end{array} \begin{array}{c} 416.328125 \\ \hline \end{array} \begin{array}{c} 416.334375 \\ \hline \end{array} \begin{array}{c} 416.334375 \\ \hline \end{array} \begin{array}{c} 416.346875 \\ \hline \end{array} \begin{array}{c} 416.346875 \\ \hline \end{array} \begin{array}{c} 416.3500 \\ \hline \end{array} \begin{array}{c} 416.353125 \\ \hline \end{array} \begin{array}{c} 416.359375 \\ \hline \end{array} \begin{array}{c} 416.359375 \\ \hline \end{array} \begin{array}{c} 416.365625 \\ \hline \end{array} \begin{array}{c} 416.371875 \\ \hline \end{array} \begin{array}{c} 416.378125 \\ \hline \end{array} \begin{array}{c} 416.378125 \\ \hline \end{array} \begin{array}{c} 416.378125 \\ \hline \end{array} \begin{array}{c} 416.384375 \\ \hline \end{array} \begin{array}{c} 416.3865625 \\ \hline \end{array} \begin{array}{c} 416.384375 \\ \hline \end{array} \begin{array}{c} 416.384375 \\ \hline \end{array} \begin{array}{c} 416.390625 \\ \end{array} \begin{array}{c} 416.390$	407 2750	407.271875	416.2750	416.271875
407.2875 407.290625 416.2875 416.290625 407.3000 407.296875 416.3000 416.296875 407.3125 407.309375 416.3000 416.309375 407.3125 407.315625 416.3125 416.309375 407.321875 407.321875 416.321875 416.321875 407.334375 407.334375 416.3375 416.334375 407.340625 416.3375 416.346875 416.346875 407.3500 407.346875 416.3500 416.346875 407.3625 407.359375 416.3625 416.359375 407.3750 407.371875 416.3750 416.371875 407.3875 407.384375 416.3875 416.384375 407.390625 416.3875 416.390625 407.4000 407.396875 416.4000 416.396875	407.2730	407.278125		416.278125
$\begin{array}{c} 407.290625 \\ 407.3000 \\ \hline \\ 407.296875 \\ \hline \\ 407.303125 \\ \hline \\ 407.303125 \\ \hline \\ 407.3125 \\ \hline \\ 407.315625 \\ \hline \\ 407.321875 \\ \hline \\ 407.321875 \\ \hline \\ 407.328125 \\ \hline \\ 407.328125 \\ \hline \\ 407.3375 \\ \hline \\ 407.340625 \\ \hline \\ 407.3500 \\ \hline \\ 407.359375 \\ \hline \\ 407.359375 \\ \hline \\ 407.365625 \\ \hline \\ 407.3750 \\ \hline \\ 407.378125 \\ \hline \\ 407.378125 \\ \hline \\ 407.3875 \\ \hline \\ 407.3875 \\ \hline \\ 407.3875 \\ \hline \\ 407.3875 \\ \hline \\ 407.388375 \\ \hline \\ 407.390625 \\ \hline \\ 407.390625 \\ \hline \\ 407.4000 \\ \hline \\ 407.396875 \\ \hline \\ 416.3000 \\ \hline \\ 416.3000 \\ \hline \\ 416.3000 \\ \hline \\ 416.38875 \\ \hline \\ 416.38875 \\ \hline \\ 416.396875 \\ \hline \\ \\ \\ 416.396875 \\ \hline \\ \\ \\ \\ \\ \\ \\ \\ \\ \\ \\ \\ \\ \\ \\ \\ \\ $	407 2875	407.284375	416 2075	416.284375
407.3000 407.303125 416.3000 416.303125 407.3125 407.309375 416.309375 416.309375 407.315625 416.3125 416.315625 416.315625 407.3250 407.321875 416.3250 416.321875 407.3375 407.334375 416.3250 416.328125 407.340625 416.3375 416.340625 407.3500 407.346875 416.3500 416.346875 407.359375 407.359375 416.3625 416.359375 407.3750 407.371875 416.3750 416.371875 407.3875 407.384375 416.3875 416.384375 407.390625 416.389675 416.396875	407.2873	407.290625	410.2073	416.290625
$\begin{array}{c} 407.303125 \\ 407.309375 \\ 407.3125 \\ \hline \end{array} \begin{array}{c} 407.309375 \\ 407.315625 \\ \hline \end{array} \begin{array}{c} 416.309375 \\ 416.3125 \\ \hline \end{array} \begin{array}{c} 416.309375 \\ 416.315625 \\ \hline \end{array} \\ \begin{array}{c} 416.3125 \\ \hline \end{array} \begin{array}{c} 416.309375 \\ 416.315625 \\ \hline \end{array} \\ \begin{array}{c} 407.321875 \\ 407.328125 \\ \hline \end{array} \begin{array}{c} 416.3250 \\ \hline \end{array} \begin{array}{c} 416.321875 \\ 416.328125 \\ \hline \end{array} \\ \begin{array}{c} 407.334375 \\ 407.340625 \\ \hline \end{array} \begin{array}{c} 416.3375 \\ \hline \end{array} \begin{array}{c} 416.334375 \\ 416.34375 \\ \hline \end{array} \\ \begin{array}{c} 407.3500 \\ \hline \end{array} \begin{array}{c} 407.346875 \\ 407.359375 \\ \hline \end{array} \begin{array}{c} 416.3500 \\ \hline \end{array} \begin{array}{c} 416.353125 \\ \hline \end{array} \begin{array}{c} 416.353125 \\ \hline \end{array} \\ \begin{array}{c} 416.359375 \\ 416.365625 \\ \hline \end{array} \\ \begin{array}{c} 407.371875 \\ 407.378125 \\ \hline \end{array} \begin{array}{c} 416.3750 \\ \hline \end{array} \begin{array}{c} 416.371875 \\ 416.378125 \\ \hline \end{array} \\ \begin{array}{c} 407.3875 \\ \hline \end{array} \begin{array}{c} 407.384375 \\ 407.390625 \\ \hline \end{array} \begin{array}{c} 416.3875 \\ \hline \end{array} \begin{array}{c} 416.384375 \\ 416.390625 \\ \hline \end{array} \begin{array}{c} 416.390625 \\ \hline \end{array} \\ \begin{array}{c} 416.396875 \\ \hline \end{array} \begin{array}{c} 416.396875 \\ \hline \end{array} \end{array} \begin{array}{c} 416.396875 \\ \hline \end{array} \end{array}$	407 2000	407.296875	416 2000	416.296875
407.3125 407.315625 416.3125 416.315625 407.3250 407.321875 416.3250 416.321875 407.3375 407.334375 416.3250 416.328125 407.3375 407.340625 416.3375 416.340625 407.3500 407.346875 416.3500 416.346875 407.353125 416.3500 416.353125 407.3625 407.359375 416.3625 416.359375 407.371875 407.371875 416.371875 416.378125 407.3875 407.384375 416.3875 416.384375 407.390625 416.390625 416.396875 407.4000 407.396875 416.4000 416.396875	407.3000	407.303125	410.3000	416.303125
$\begin{array}{c} 407.315625 \\ 407.321875 \\ 407.328125 \\ \end{array} \begin{array}{c} 416.3250 \\ \hline \\ 407.328125 \\ \end{array} \begin{array}{c} 416.3250 \\ \hline \\ 416.328125 \\ \end{array} \\ \begin{array}{c} 416.328125 \\ \hline \\ 416.328125 \\ \end{array} \\ \begin{array}{c} 416.328125 \\ \hline \\ 416.334375 \\ \hline \\ 407.340625 \\ \hline \\ 407.3500 \\ \hline \\ 407.346875 \\ \hline \\ 407.353125 \\ \hline \\ 407.359375 \\ \hline \\ 407.365625 \\ \hline \\ 407.371875 \\ \hline \\ 407.378125 \\ \hline \\ 407.3875 \\ \hline \\ 407.3875 \\ \hline \\ 407.390625 \\ \hline \\ 407.4000 \\ \hline \end{array} \begin{array}{c} 416.3250 \\ \hline \\ 416.328125 \\ \hline \\ 416.346875 \\ \hline \\ 416.353125 \\ \hline \\ 416.359375 \\ \hline \\ 416.3750 \\ \hline \\ 416.378125 \\ \hline \\ 416.378125 \\ \hline \\ 416.384375 \\ \hline \\ 416.384375 \\ \hline \\ 416.390625 \\ \hline \\ 407.4000 \\ \hline \end{array} \begin{array}{c} 407.396875 \\ \hline \\ 407.4000 \\ \hline \end{array} \begin{array}{c} 416.3250 \\ \hline \\ 416.328125 \\ \hline \\ 416.359375 \\ \hline \\ 416.378125 \\ \hline \\ 416.384375 \\ \hline \\ 416.390625 \\ \hline \\ 416.396875 \\ \hline \end{array} \begin{array}{c} 416.396875 \\ \hline \\ 416.396875 \\ \hline \end{array}$	407 2125	407.309375	416 2125	416.309375
407.3250 407.328125 416.3250 416.328125 407.3375 407.334375 416.3375 416.334375 407.3500 407.346875 416.3500 416.346875 407.353125 416.3500 416.353125 407.3625 407.359375 416.3625 416.359375 407.371875 407.371875 416.3750 416.371875 407.3875 407.384375 416.3875 416.384375 407.390625 416.390625 416.396875 407.4000 407.396875 416.4000 416.396875	407.3123	407.315625	410.3123	416.315625
$\begin{array}{c} 407.328125 \\ 407.334375 \\ \hline 407.334375 \\ \hline 407.340625 \\ \end{array} \begin{array}{c} 416.3375 \\ \hline 416.334375 \\ \hline 416.340625 \\ \end{array} \\ \begin{array}{c} 416.340625 \\ \hline 416.340625 \\ \hline \end{array} \\ \begin{array}{c} 407.3500 \\ \hline \end{array} \begin{array}{c} 407.346875 \\ \hline 407.353125 \\ \hline \end{array} \begin{array}{c} 416.3500 \\ \hline \end{array} \begin{array}{c} 416.346875 \\ \hline 416.353125 \\ \hline \end{array} \\ \begin{array}{c} 407.3625 \\ \hline \end{array} \begin{array}{c} 407.365625 \\ \hline \end{array} \begin{array}{c} 416.3625 \\ \hline \end{array} \begin{array}{c} 416.3625 \\ \hline \end{array} \begin{array}{c} 416.371875 \\ \hline 407.371875 \\ \hline \end{array} \\ \begin{array}{c} 407.378125 \\ \hline \end{array} \begin{array}{c} 416.3750 \\ \hline \end{array} \begin{array}{c} 416.378125 \\ \hline \end{array} \\ \begin{array}{c} 416.384375 \\ \hline \end{array} \\ \begin{array}{c} 416.384375 \\ \hline \end{array} \\ \begin{array}{c} 416.384375 \\ \hline \end{array} \\ \begin{array}{c} 416.390625 \\ \hline \end{array} \\ \begin{array}{c} 407.4000 \\ \end{array} \begin{array}{c} 407.396875 \\ \hline \end{array} \begin{array}{c} 416.4000 \\ \hline \end{array} \begin{array}{c} 416.396875 \\ \hline \end{array} \end{array} \end{array} $	407.2250	407.321875	416 2250	416.321875
407.3375 407.340625 416.3375 416.340625 407.3500 407.346875 416.3500 416.346875 407.353125 416.353125 416.353125 407.3625 407.359375 416.3625 416.365625 407.371875 407.371875 416.3750 416.378125 407.3875 407.384375 416.3875 416.384375 407.390625 416.390625 416.396875 407.4000 407.396875 416.4000 416.396875	407.3230	407.328125	410.3230	416.328125
$\begin{array}{c} 407.340625 \\ 407.340625 \\ \hline \\ 407.3500 \\ \hline \\ 407.353125 \\ \hline \\ 407.353125 \\ \hline \\ 407.3625 \\ \hline \\ 407.365625 \\ \hline \\ 407.371875 \\ \hline \\ 407.378125 \\ \hline \\ 407.3875 \\ \hline \\ 407.3875 \\ \hline \\ 407.3875 \\ \hline \\ 407.38875 \\ \hline \\ 407.390625 \\ \hline \\ 407.4000 \\ \hline \\ 407.396875 \\ \hline \\ 416.340625 \\ \hline \\ 416.359375 \\ \hline \\ 416.365625 \\ \hline \\ 416.371875 \\ \hline \\ 416.378125 \\ \hline \\ 416.3875 \\ \hline \\ 416.384375 \\ \hline \\ 416.390625 \\ \hline \\ 416.396875 \\ \hline \\ \\ \\ 416.396875 \\ \hline \\ \\ \\ 416.396875 \\ \hline \\ \\ \\ \\ \\ \\ \\ \\ \\ \\ \\ \\ \\ \\ \\ \\ \\ $	407.2275	407.334375	41 6 2275	416.334375
407.3500 407.353125 416.3500 416.353125 407.3625 407.359375 416.3625 416.359375 407.3750 407.371875 416.3750 416.371875 407.378125 416.3750 416.378125 407.3875 407.384375 416.3875 416.384375 407.390625 416.390625 416.396875 407.4000 416.4000 416.396875	407.3375	407.340625	410.33/5	416.340625
407.353125 416.353125 407.3625 407.359375 416.3625 407.3750 407.371875 416.3750 407.378125 416.3750 416.378125 407.3875 407.384375 416.384375 407.390625 416.3875 416.390625 407.4000 407.396875 416.4000	405.2500	407.346875	41 6 2500	416.346875
407.3625 407.365625 416.3625 416.365625 407.3750 407.371875 416.3750 416.371875 407.38125 416.3750 416.378125 407.3875 407.384375 416.3875 416.384375 407.390625 416.390625 416.396875 407.4000 416.4000 416.396875	407.3500	407.353125	416.3500	416.353125
407.365625 416.365625 407.371875 416.3750 407.378125 416.3750 407.38125 416.378125 407.3875 407.384375 407.390625 416.3875 407.4000 407.396875 416.4000 416.396875	105 0	407.359375	44 4 0 17 7	416.359375
407.3750 407.378125 416.3750 416.378125 407.38125 407.384375 416.3875 416.384375 407.390625 416.390625 416.390625 407.4000 416.4000 416.396875	407.3625	407.365625	416.3625	416.365625
407.378125 416.378125 407.384375 416.384375 407.390625 416.3875 407.4000 407.396875 416.4000 416.396875	40= 0===	407.371875	44 4 05	416.371875
407.3875 407.390625 416.3875 416.390625 407.4000 407.396875 416.4000 416.396875	407.3750	407.378125	416.3750	416.378125
407.390625 416.390625 407.4000 416.4000 416.396875		407.384375		416.384375
407.4000 407.396875 416.4000 416.396875	407.3875	407.390625	416.3875	416.390625
407.4000 416.4000				
1 407.403123 1 410.403123	407.4000	407.403125	416.4000	416.403125

TABLE 1: Paired Channels			
Center	Center	Center	Center
Frequency 12.5KHz	Frequency 6.25KHz	Frequency 12.5KHz	Frequency 6.25KHz
407 4125	407.409375	416.4125	416.409375
407.4125	407.415625	410.4125	416.415625
407.4250	407.421875	417.4250	416.421875
407.4250	407.428125	416.4250	416.428125
407 4275	407.434375	417 4275	416.434375
407.4375	407.440625	416.4375	416.440625
407.4500	407.446875	416.4500	416.446875
407.4300	407.453125	410.4300	416.453125
407.4625	407.459375	416 4625	416.459375
407.4625	407.465625	416.4625	416.465625
407 4750	407.471875	416 4750	416.471875
407.4750	407.478125	416.4750	416.478125
407.4875	407.484375	416.4875	416.484375
407.4873	407.490625	410.48/3	416.490625
407.5000	407.496875	416 5000	416.496875
407.5000	407.503125	416.5000	416.503125
407.5125	407.509375	416 5105	416.509375
407.5125	407.515625	416.5125	416.515625
407.5250	407.521875	416.5250	416.521875
407.5250	407.528125	416.5250	416.528125
407 5275	407.534375	416.5375	416.534375
407.5375	407.540625		416.540625
407.5500	407.546875	416 5500	416.546875
407.3300	407.553125	416.5500	416.553125
407.5625	407.559375	416.5625	416.559375
407.3023	407.565625	410.3023	416.565625
407.5750	407.571875	416.5750	416.571875
407.5750	407.578125	410.5750	416.578125
407.5875	407.584375	416.5875	416.584375
407.3673	407.590625	410.3673	416.590625
407.6000	407.596875	416.6000	416.596875
407.0000	407.603125	410.0000	416.603125
407.6125	407.609375	416.6125	416.609375
TU1.0123	407.615625	710.0123	416.615625
407.6250	407.621875	416.6250	416.621875
+07.0230	407.628125	+10.0230	416.628125
407.6375	407.634375	416.6375	416.634375
+01.0313	407.640625	+10.03/3	416.640625
407.6500	407.646875	416.6500	416.646875
407.0300	407.653125	410.0300	416.653125
107 6625	407.659375	116 6625	416.659375
407.6625	407.665625	416.6625	416.665625

TABLE 1: Paired Channels			
Center Frequency 12.5KHz	Center Frequency 6.25KHz	Center Frequency 12.5KHz	Center Frequency 6.25KHz
	407.671875		416.671875
407.6750	407.678125	416.6750	416.678125
	407.684375		416.684375
407.6875	407.690625	416.6875	416.690625
40==000	407.696875	44 4 = 000	416.696875
407.7000	407.703125	416.7000	416.703125
405.5125	407.709375	41 6 5105	416.709375
407.7125	407.715625	416.7125	416.715625
107.70	407.721875	44 4 50 50	416.721875
407.7250	407.728125	416.7250	416.728125
102	407.734375	44 4 505 5	416.734375
407.7375	407.740625	416.7375	416.740625
407.7500	407.746875	416.7500	416.746875
407.7500	407.753125	416.7500	416.753125
407.7605	407.759375	416.7605	416.759375
407.7625	407.765625	416.7625	416.765625
407.7750	407.771875	41 6 77 50	416.771875
407.7750	407.778125	416.7750	416.778125
407.7975	407.784375	416.7875	416.784375
407.7875	407.790625		416.790625
407.8000	407.796875	416.8000	416.796875
407.8000	407.803125		416.803125
407.8125	407.809375	416.8125	416.809375
407.8125	407.815625	410.8125	416.815625
407.8250	407.821875	416.8250	416.821875
407.8230	407.828125	410.8230	416.828125
407.8375	407.834375	416.8375	416.834375
407.6373	407.840625	410.6373	416.840625
407.8500	407.846875	416.8500	416.846875
407.8300	407.853125	410.0300	416.853125
407.8625	407.859375	416.8625	416.859375
407.8023	407.865625	410.8023	416.865625
407.8750	407.871875	416.8750	416.871875
407.8730	407.878125	410.0730	416.878125
407.8875	407.884375	416.8875	416.884375
407.0075	407.890625	410.0073	416.890625
407.9000	407.896875	416.9000	416.896875
107.7000	407.903125	710.7000	416.903125
407.9125	407.909375	416.9125	416.909375
707.7123	407.915625	710.7123	416.915625
407.9250	407.921875	416.9250	416.921875
407.9250	407.928125	416.9250	416.928125

a .		ired Channels	
Center	Center	Center	Center
Frequency 12.5KHz	Frequency 6.25KHz	Frequency 12.5KHz	Frequency 6.25KHz
407.9375	407.934375	416.9375	416.934375
407.9373	407.940625	410.9373	416.940625
407.9500	407.946875	416.9500	416.946875
407.9300	407.953125	410.9300	416.953125
407.9625	407.959375	416.9625	416.959375
407.7023	407.965625	410.7023	416.965625
407.9750	407.971875	416.9750	416.971875
407.5750	407.978125	410.7730	416.978125
407.9875	407.984375	416.9875	416.984375
407.7073	407.990625	410.7073	416.990625
408.0000	407.996875	417.0000	416.996875
400.0000	408.003125	417.0000	417.003125
408.0125	408.009375	417.0125	417.009375
400.0123	408.015625	417.0125	417.015625
408.0250	408.021875	417.0250	417.021875
400.0230	408.028125	417.0230	417.028125
408.0375	408.034375	417.0375	417.034375
408.0373	408.040625	417.0373	417.040625
408.0500	408.046875	417.0500	417.046875
408.0300	408.053125	417.0300	417.053125
408.0625	408.059375	417.0625	417.059375
400.0023	408.065625		417.065625
408.0750	408.071875	417.0750	417.071875
408.0730	408.078125	417.0730	417.078125
408.0875	408.084375	417.0875	417.084375
400.0073	408.090625	417.0075	417.090625
408.1000	408.096875	417.1000	417.096875
400.1000	408.103125	417.1000	417.103125
408.1125	408.109375	417.1125	417.109375
400.1123	408.115625	417.1123	417.115625
408.1250	408.121875	417.1250	417.121875
408.1230	408.128125	417.1230	417.128125
408.1375	408.134375	417.1375	417.134375
400.1373	408.140625	417.1373	417.140625
408.1500	408.146875	417.1500	417.146875
1 00.1300	408.153125	717.1300	417.153125
408.1625	408.159375	417.1625	417.159375
+00.1023	408.165625	717.1U4J	417.165625
408.1750	408.171875	417.1750	417.171875
400.1730	408.178125	417.1730	417.178125
100 1075	408.184375		417.184375
408.1875	408.190625	417.1875	417.190625

TABLE 1: Paired Channels			
Center Frequency 12.5KHz	Center Frequency 6.25KHz	Center Frequency 12.5KHz	Center Frequency 6.25KHz
409 2000	408.196875	417.2000	417.196875
408.2000	408.203125	417.2000	417.203125
409 2125	408.209375	417 2125	417.209375
408.2125	408.215625	417.2125	417.215625
400 2250	408.221875	417.2250	417.221875
408.2250	408.228125	417.2250	417.228125
409 2275	408.234375	417 2275	417.234375
408.2375	408.240625	417.2375	417.240625
409.2500	408.246875	417.2500	417.246875
408.2500	408.253125	417.2500	417.253125
100.0505	408.259375	415.2625	417.259375
408.2625	408.265625	417.2625	417.265625
400.0550	408.271875	415.2550	417.271875
408.2750	408.278125	417.2750	417.278125
400.2055	408.284375	415.2055	417.284375
408.2875	408.290625	417.2875	417.290625
400 2000	408.296875	417.2000	417.296875
408.3000	408.303125	417.3000	417.303125
409 2125	408.309375	417.3125	417.309375
408.3125	408.315625		417.315625
408.3250	408.321875	417.3250	417.321875
406.3230	408.328125		417.328125
408.3375	408.334375	417.3375	417.334375
406.3373	408.340625	417.3373	417.340625
408.3500	408.346875	417.3500	417.346875
400.5500	408.353125	417.3300	417.353125
408.3625	408.359375	417.3625	417.359375
400.3023	408.365625	417.3023	417.365625
408.3750	408.371875	417.3750	417.371875
400.3730	408.378125	417.5750	417.378125
408.3875	408.384375	417.3875	417.384375
	408.390625	117.0070	417.390625
408.4000	408.396875	417.4000	417.396875
100.1000	408.403125	117.1000	417.403125
408.4125	408.409375	417.4125	417.409375
	408.415625	11711120	417.415625
408.4250	408.421875	417.4250	417.421875
	408.428125		417.428125
408.4375	408.434375	417.4375	417.434375
	408.440625		417.440625
408.4500	408.446875	417.4500	417.446875
400.4300	408.453125	11.1.1500	417.453125

TABLE 1: Paired Channels			
Center	Center	Center	Center
Frequency 12.5KHz	Frequency 6.25KHz	Frequency 12.5KHz	Frequency 6.25KHz
100 1625	408.459375	417.4625	417.459375
408.4625	408.465625	417.4625	417.465625
400 4750	408.471875	417 4750	417.471875
408.4750	408.478125	417.4750	417.478125
400 4075	408.484375	417 4075	417.484375
408.4875	408.490625	417.4875	417.490625
408.5000	408.496875	417.5000	417.496875
406.3000	408.503125	417.3000	417.503125
408.5125	408.509375	417.5125	417.509375
406.3123	408.515625	417.3123	417.515625
100 5250	408.521875	417.5250	417.521875
408.5250	408.528125	417.5250	417.528125
109 5275	408.534375	117 5275	417.534375
408.5375	408.540625	417.5375	417.540625
408.5500	408.546875	417.5500	417.546875
408.5500	408.553125	417.5500	417.553125
408.5625	408.559375	417.5625	417.559375
408.3023	408.565625	417.3023	417.565625
408.5750	408.571875	417.5750	417.571875
406.3730	408.578125	417.5750	417.578125
408.5875	408.584375	417.5875	417.584375
406.3673	408.590625		417.590625
408.6000	408.596875	417.6000	417.596875
408.0000	408.603125	417.0000	417.603125
408.6125	408.609375	417.6125	417.609375
408.0123	408.615625	417.0123	417.615625
408.6250	408.621875	417.6250	417.621875
408.0230	408.628125	417.0230	417.628125
408.6375	408.634375	417.6375	417.634375
400.0373	408.640625	417.0373	417.640625
408.6500	408.646875	417.6500	417.646875
400.0300	408.653125	417.0300	417.653125
408.6625	408.659375	417.6625	417.659375
400.0023	408.665625	417.0023	417.665625
408.6750	408.671875	417.6750	417.671875
тоо.0730	408.678125	717.0730	417.678125
408.6875	408.684375	417.6875	417.684375
100.0013	408.690625	117.0073	417.690625
408.7000	408.696875	417.7000	417.696875
100.7000	408.703125	717.7000	417.703125
408 7125	408.709375	417.7125	417.709375
408.7125	408.715625	717.7123	417.715625

TABLE 1: Paired Channels			
Center	Center	Center	Center
Frequency 12.5KHz	Frequency 6.25KHz	Frequency 12.5KHz	Frequency 6.25KHz
408.7250	408.721875	417.7250	417.721875
408.7250	408.728125	417.7250	417.728125
409 7275	408.734375	417.7275	417.734375
408.7375	408.740625	417.7375	417.740625
100 7500	408.746875	417.7500	417.746875
408.7500	408.753125	417.7500	417.753125
408.7625	408.759375	417.7625	417.759375
408.7023	408.765625	417.7023	417.765625
408.7750	408.771875	417.7750	417.771875
406.7730	408.778125	417.7730	417.778125
400 7075	408.784375	417.7075	417.784375
408.7875	408.790625	417.7875	417.790625
408.8000	408.796875	417.8000	417.796875
408.8000	408.803125	417.8000	417.803125
408.8125	408.809375	417.8125	417.809375
400.0123	408.815625	417.0123	417.815625
408.8250	408.821875	417.8250	417.821875
400.0230	408.828125	417.0230	417.828125
408.8375	408.834375	417.8375	417.834375
400.0373	408.840625		417.840625
408.8500	408.846875	417.8500	417.846875
400.0300	408.853125		417.853125
408.8625	408.859375	417.8625	417.859375
400.0023	408.865625	417.0023	417.865625
408.8750	408.871875	417.8750	417.871875
400.0750	408.878125	417.0730	417.878125
408.8875	408.884375	417.8875	417.884375
400.0075	408.890625	417.0073	417.890625
408.9000	408.896875	417.9000	417.896875
400.7000	408.903125	417.5000	417.903125
408.9125	408.909375	417.9125	417.909375
400.7123	408.915625	417.7123	417.915625
408.9250	408.921875	417.9250	417.921875
400.9230	408.928125	417.9230	417.928125
408.9375	408.934375	417.9375	417.934375
400.9373	408.940625	417.9373	417.940625
408.9500	408.946875	417.9500	417.946875
+00.7300	408.953125	+11.7JUU	417.953125
408.9625	408.959375	417.9625	417.959375
+00.7043	408.965625	417.7043	417.965625
408 0750	408.971875	417.9750	417.971875
408.9750	408.978125	711.7130	417.978125

TABLE 1: Paired Channels			
Center Frequency 12.5KHz	Center Frequency 6.25KHz	Center Frequency 12.5KHz	Center Frequency 6.25KHz
408.9875	408.984375	417.9875	417.984375
400.9073	408.990625	417.9073	417.990625
409.0000	408.996875	418.0000	417.996875
409.0000	409.003125	418.0000	418.003125
400.0125	409.009375	410.0125	418.009375
409.0125	409.015625	418.0125	418.015625
409.0250	409.021875	418.0250	418.021875
409.0230	409.028125	418.0230	418.028125
409.0375	409.034375	418.0375	418.034375
409.0373	409.040625	418.0373	418.040625
400.0500	409.046875	418.0500	418.046875
409.0500	409.053125	418.0300	418.053125
409.0625	409.059375	418.0625	418.059375
+U7.UU2J	409.065625	+10.0023	418.065625
409.0750	409.071875	418.0750	418.071875
409.0730	409.078125	410.0750	418.078125
409.0875	409.084375	418.0875	418.084375
409.0673	409.090625	410.0073	418.090625
400 1000	409.096875	418.1000	418.096875
409.1000	409.103125		418.103125
409.1125	409.109375	418.1125	418.109375
409.1123	409.115625		418.115625
409.1250	409.121875	418.1250	418.121875
409.1250	409.128125	418.1230	418.128125
409.1375	409.134375	410 1275	418.134375
409.1373	409.140625	418.1375	418.140625
400 1500	409.146875	419 1500	418.146875
409.1500	409.153125	418.1500	418.153125
400 1625	409.159375	410 1625	418.159375
409.1625	409.165625	418.1625	418.165625
400 1750	409.171875	410 1750	418.171875
409.1750	409.178125	418.1750	418.178125
400 1975	409.184375	110 1075	418.184375
409.1875	409.190625	418.1875	418.190625
400 2000	409.196875	419 2000	418.196875
409.2000	409.203125	418.2000	418.203125
400 2125	409.209375	418 2125	418.209375
409.2125	409.215625	418.2125	418.215625
400 2250	409.221875	419 2250	418.221875
409.2250	409.228125	418.2250	418.228125
400 2275	409.234375	119 2275	418.234375
409.2375	409.240625	418.2375	418.240625

TABLE 1: Paired Channels			
Center	Center	Center	Center
Frequency 12.5KHz	Frequency 6.25KHz	Frequency 12.5KHz	Frequency 6.25KHz
	409.246875	12.51112	418.246875
409.2500	409.253125	418.2500	418.253125
	409.259375		418.259375
409.2625	409.265625	418.2625	418.265625
	409.271875		418.271875
409.2750	409.278125	418.2750	418.278125
400.2075	409.284375	410.2077	418.284375
409.2875	409.290625	418.2875	418.290625
400 2000	409.296875	410 2000	418.296875
409.3000	409.303125	418.3000	418.303125
400 2125	409.309375	410 2125	418.309375
409.3125	409.315625	418.3125	418.315625
409.3250	409.321875	418.3250	418.321875
409.3230	409.328125	418.3230	418.328125
400 2275	409.334375	410 2275	418.334375
409.3375	409.340625	418.3375	418.340625
409.3500	409.346875	418.3500	418.346875
409.3300	409.353125	416.3300	418.353125
409.3625	409.359375	418.3625	418.359375
407.3023	409.365625		418.365625
409.3750	409.371875	418.3750	418.371875
407.3730	409.378125		418.378125
409.3875	409.384375	418.3875	418.384375
407.3673	409.390625	410.3073	418.390625
409.4000	409.396875	418.4000	418.396875
409.4000	409.403125	410.4000	418.403125
409.4125	409.409375	418.4125	418.409375
407.4123	409.415625	410.4123	418.415625
409.4250	409.421875	418.4250	418.421875
407.4230	409.428125	410.4230	418.428125
409.4375	409.434375	418.4375	418.434375
107.1373	409.440625	110.1373	418.440625
409.4500	409.446875	418.4500	418.446875
407.4300	409.453125	410.4300	418.453125
409.4625	409.459375	418.4625	418.459375
	409.465625		418.465625
409.4750	409.471875	418.4750	418.471875
	409.478125		418.478125
409.4875	409.484375	418.4875	418.484375
.07.1073	409.490625	.10.1075	418.490625
409.5000	409.496875	418.5000	418.496875
407.3000	409.503125	710.5000	418.503125

Center Frequency 12.5KHz Center Frequency 6.25KHz 418.516625 418.515625 418.521875 418.521875 418.521875 418.521875 418.546875 418.546875 418.546875 418.546875 418.553125 418.553125 418.571875 418.571875 418.571875 418.571875 418.571875 418.571875 418.578125 418.578125 418.578125 418.584375 418.584375 418.590625 418.590625 418.590625 418.603125 418.603125 418.603125 418.603125 418.615625 418.615625 418.621875 418.621
12.5KHz 6.25KHz 12.5KHz 6.25KHz 409.5125 409.509375 418.5125 418.509375 409.5250 409.521875 418.521875 418.521875 409.528125 418.5250 418.521875 418.528125 409.5375 409.534375 418.534375 418.540625 409.5500 409.546875 418.5500 418.546875 409.553125 409.559375 418.5625 418.559375 409.571875 409.571875 418.571875 418.571875 409.578125 418.571875 418.584375 418.584375 409.590625 418.5875 418.584375 418.590625 409.6000 409.596875 418.6000 418.596875 409.6125 409.609375 418.6000 418.603125 409.6250 409.621875 418.6125 418.60375 409.6250 409.6238125 418.6250 418.621875 409.6375 409.634375 418.6375 418.634375 409.6500 409.646875 418.653025 418.646875
409.5125 409.509375 418.5125 418.509375 409.5250 409.521875 418.5250 418.521875 409.534375 409.534375 418.534375 418.534375 409.5500 409.546875 418.5500 418.546875 409.553125 418.5625 418.559375 409.57802 409.571875 418.578125 409.578125 418.578125 418.578125 409.5875 409.584375 418.5875 418.590625 409.6000 409.596875 418.6000 418.69375 409.6125 409.603125 418.6125 418.603125 409.6250 409.621875 418.6125 418.628125 409.6375 409.621875 418.6250 418.628125 409.6375 409.634375 418.6375 418.634375 409.6375 409.634375 418.6375 418.634375 409.6500 409.634375 418.6375 418.646875 409.650125 409.646875 418.6500 418.646875 409.65025 409.659375 418.665625 418.659375 409.665625 409.665625 418.665625 418.665625 409.671875 418.671875 418.671875
409.515625 418.515625 409.5250 409.521875 418.521875 409.5375 409.534375 418.534375 409.540625 418.5375 418.540625 409.5500 409.546875 418.5500 418.546875 409.553125 418.5500 418.553125 409.5625 409.559375 418.5625 418.571875 409.5750 409.571875 418.5750 418.571875 409.5875 409.584375 418.5875 418.584375 409.6000 409.590625 418.6000 418.590625 409.603125 418.6000 418.603125 409.6125 409.60375 418.6125 418.609375 409.6250 409.621875 418.621875 418.621875 409.6375 409.634375 418.6250 418.628125 409.6375 409.634375 418.6375 418.634375 409.6500 409.646875 418.6375 418.646875 409.650125 409.659375 418.6500 418.653125 409.6625 409.659375 418.6625 418.665625 409.6750 409.671875 418.6750 418.671875
409.5250 409.528125 418.5250 418.528125 409.534375 409.534375 418.534375 418.534375 409.5500 409.546875 418.5500 418.546875 409.553125 418.5500 418.546875 418.553125 409.5625 409.559375 418.5625 418.559375 409.571875 409.578125 418.5750 418.571875 409.584375 409.590625 418.5875 418.584375 409.6000 409.596875 418.6000 418.596875 409.603125 418.6000 418.603125 409.6125 409.615625 418.6125 409.6250 409.621875 418.6250 409.6375 409.634375 418.6250 409.6375 409.634375 418.6375 409.6500 409.646875 418.6375 409.653125 418.6500 418.64875 409.653125 418.6625 418.659375 409.665625 409.671875 418.6750 409.6750 409.671875 418.6750
409.528125 418.528125 409.534375 409.534375 418.534375 409.540625 418.534375 418.540625 409.5500 409.546875 418.5500 418.546875 409.553125 418.5500 418.553125 409.5625 409.559375 418.5625 418.559375 409.571875 409.571875 418.571875 418.578125 409.584375 409.584375 418.5875 418.584375 409.6000 409.596875 418.6000 418.596875 409.603125 418.6000 418.603125 409.615625 418.6125 418.609375 409.6250 409.621875 418.6250 418.621875 409.634375 409.634375 418.6375 418.634375 409.6375 409.640625 418.6375 418.640625 409.653125 418.6500 418.646875 409.659375 409.659375 418.6625 418.659375 409.67500 409.671875 418.6750 418.671875
409.5375 409.540625 418.5375 418.540625 409.5500 409.546875 418.5500 418.546875 409.553125 418.5500 418.546875 418.553125 409.5625 409.57375 418.5625 418.59375 409.571875 409.571875 418.5750 418.571875 409.584375 409.584375 418.5875 418.584375 409.69000 409.596875 418.6000 418.596875 409.603125 418.6000 418.603125 409.615625 418.6125 418.609375 409.6250 409.621875 418.6250 418.621875 409.634375 409.634375 418.6375 418.634375 409.6500 409.646875 418.6500 418.646875 409.650125 409.659375 418.6500 418.653125 409.6625 409.659375 418.6625 418.659375 409.6750 409.671875 418.6750 418.671875
409.540625 418.540625 409.546875 409.546875 418.546875 409.553125 418.55302 418.546875 409.5625 409.559375 418.5625 409.571875 409.571875 418.571875 409.584375 409.584375 418.5875 409.6000 409.596875 418.6000 409.603125 418.6000 418.69875 409.6125 409.609375 418.6125 409.6250 409.621875 418.6250 409.6375 409.634375 418.6250 409.6375 409.640625 418.6375 409.6500 409.646875 418.6375 409.650125 409.653125 418.6500 409.659375 418.6500 418.646875 409.659375 409.65625 418.6500 409.665625 418.6625 418.659375 409.6750 409.671875 418.6750
409.5500 409.553125 418.5500 418.553125 409.5625 409.559375 418.5625 418.559375 409.5750 409.571875 418.571875 418.578125 409.5875 409.584375 418.5875 418.584375 409.6000 409.596875 418.6000 418.596875 409.603125 418.6000 418.603125 409.6125 409.609375 418.6125 418.609375 409.6250 409.621875 418.6250 418.621875 409.6375 409.634375 418.634375 418.634375 409.6500 409.646875 418.6375 418.646875 409.653125 418.6500 418.653125 409.6625 409.659375 418.6625 418.659375 409.665625 409.671875 418.671875 418.671875
$\begin{array}{c} 409.553125 \\ 409.559375 \\ \hline 409.565625 \\ \hline \end{array} \begin{array}{c} 418.553125 \\ \hline 409.565625 \\ \hline \end{array} \begin{array}{c} 418.5625 \\ \hline \end{array} \begin{array}{c} 418.55375 \\ \hline 418.565625 \\ \hline \end{array} \\ \begin{array}{c} 418.565625 \\ \hline \end{array} \\ \begin{array}{c} 418.565625 \\ \hline \end{array} \\ \begin{array}{c} 418.571875 \\ \hline \end{array} \\ \begin{array}{c} 409.571875 \\ \hline \end{array} \begin{array}{c} 409.571875 \\ \hline \end{array} \begin{array}{c} 409.578125 \\ \hline \end{array} \begin{array}{c} 418.57500 \\ \hline \end{array} \begin{array}{c} 418.578125 \\ \hline \end{array} \\ \begin{array}{c} 418.578125 \\ \hline \end{array} \\ \begin{array}{c} 409.584375 \\ \hline \end{array} \begin{array}{c} 418.584375 \\ \hline \end{array} \begin{array}{c} 418.584375 \\ \hline \end{array} \\ \begin{array}{c} 418.590625 \\ \hline \end{array} \\ \begin{array}{c} 409.603125 \\ \hline \end{array} \begin{array}{c} 409.603125 \\ \hline \end{array} \begin{array}{c} 418.6000 \\ \hline \end{array} \begin{array}{c} 418.603125 \\ \hline \end{array} \\ \begin{array}{c} 418.603125 \\ \hline \end{array} \\ \begin{array}{c} 409.615625 \\ \hline \end{array} \begin{array}{c} 418.6125 \\ \hline \end{array} \begin{array}{c} 418.609375 \\ \hline \end{array} \\ \begin{array}{c} 418.615625 \\ \hline \end{array} \\ \begin{array}{c} 418.621875 \\ \hline \end{array} \\ \begin{array}{c} 418.621875 \\ \hline \end{array} \\ \begin{array}{c} 418.628125 \\ \hline \end{array} \\ \begin{array}{c} 409.634375 \\ \hline \end{array} \begin{array}{c} 409.634375 \\ \hline \end{array} \begin{array}{c} 418.634375 \\ \hline \end{array} \\ \begin{array}{c} 418.640625 \\ \hline \end{array} \\ \begin{array}{c} 409.653125 \\ \hline \end{array} \begin{array}{c} 409.653125 \\ \hline \end{array} \begin{array}{c} 418.6500 \\ \hline \end{array} \begin{array}{c} 418.659375 \\ \hline \end{array} \\ \begin{array}{c} 418.665625 \\ \hline \end{array} \\ \begin{array}{c} 418.659375 \\ \hline \end{array} \\ \begin{array}{c} 418.665625 \\ \hline \end{array} \\ \begin{array}{c} 418.6671875 \\ \hline \end{array} \end{array} $
409.5625 409.565625 418.5625 418.565625 409.5750 409.571875 418.571875 418.571875 409.578125 418.578125 418.578125 409.5875 409.590625 418.584375 418.584375 409.6000 409.596875 418.6000 418.596875 409.603125 418.6000 418.603125 409.6125 409.609375 418.6125 418.609375 409.6250 409.621875 418.621875 418.621875 409.634375 409.634375 418.6375 418.634375 409.640625 409.640625 418.6375 418.640625 409.653125 418.6500 418.646875 418.653125 409.6625 409.659375 418.6625 418.659375 409.6750 409.671875 418.671875 418.671875
$\begin{array}{c} 409.565625 \\ 409.571875 \\ \hline 409.578125 \\ \hline \end{array} \begin{array}{c} 418.57500 \\ \hline \end{array} \begin{array}{c} 418.571875 \\ \hline 409.578125 \\ \hline \end{array} \begin{array}{c} 418.57500 \\ \hline \end{array} \begin{array}{c} 418.571875 \\ \hline \end{array} \\ 418.578125 \\ \hline \end{array} \begin{array}{c} 418.578125 \\ \hline \end{array} \begin{array}{c} 418.578125 \\ \hline \end{array} \\ 418.578125 \\ \hline \end{array} \begin{array}{c} 409.584375 \\ \hline \end{array} \begin{array}{c} 409.590625 \\ \hline \end{array} \begin{array}{c} 418.584375 \\ \hline \end{array} \begin{array}{c} 418.584375 \\ \hline \end{array} \\ 418.590625 \\ \hline \end{array} \\ \begin{array}{c} 409.6000 \\ \hline \end{array} \begin{array}{c} 409.596875 \\ \hline \end{array} \begin{array}{c} 409.603125 \\ \hline \end{array} \begin{array}{c} 418.6000 \\ \hline \end{array} \begin{array}{c} 418.603125 \\ \hline \end{array} \begin{array}{c} 418.603125 \\ \hline \end{array} \\ \begin{array}{c} 409.615625 \\ \hline \end{array} \begin{array}{c} 418.6125 \\ \hline \end{array} \begin{array}{c} 418.609375 \\ \hline \end{array} \\ \begin{array}{c} 418.615625 \\ \hline \end{array} \\ \begin{array}{c} 409.621875 \\ \hline \end{array} \begin{array}{c} 409.621875 \\ \hline \end{array} \begin{array}{c} 409.628125 \\ \hline \end{array} \begin{array}{c} 418.6250 \\ \hline \end{array} \begin{array}{c} 418.628125 \\ \hline \end{array} \\ \begin{array}{c} 418.634375 \\ \hline \end{array} \\ \begin{array}{c} 418.634375 \\ \hline \end{array} \\ \begin{array}{c} 409.634375 \\ \hline \end{array} \begin{array}{c} 409.640625 \\ \hline \end{array} \begin{array}{c} 418.6375 \\ \hline \end{array} \begin{array}{c} 418.646875 \\ \hline \end{array} \\ \begin{array}{c} 418.646875 \\ \hline \end{array} \\ \begin{array}{c} 409.653125 \\ \hline \end{array} \begin{array}{c} 409.653125 \\ \hline \end{array} \begin{array}{c} 418.6625 \\ \hline \end{array} \begin{array}{c} 418.659375 \\ \hline \end{array} \begin{array}{c} 418.659375 \\ \hline \end{array} \\ \begin{array}{c} 418.659375 \\ \hline \end{array} \begin{array}{c} 418.665625 \\ \hline \end{array} \begin{array}{c} 418.665625 \\ \hline \end{array} \\ \begin{array}{c} 418.665625 \\ \hline \end{array} \begin{array}{c} 418.6671875 \\ \hline \end{array} \begin{array}{c} 418.671875 \\ \end{array} \begin{array}{c} 418.671875 \\ \hline \end{array} \begin{array}{c} 418.671875 \\ \hline \end{array} \begin{array}$
409.5750 409.578125 418.5750 418.578125 409.5875 409.584375 418.584375 418.584375 409.6000 409.596875 418.6000 418.596875 409.6125 409.603125 418.6000 418.603125 409.6125 409.609375 418.6125 418.609375 409.6250 409.621875 418.621875 418.621875 409.634375 409.634375 418.634375 418.634375 409.6500 409.646875 418.6500 418.646875 409.653125 418.6500 418.653125 409.6625 409.659375 418.6625 418.659375 409.6750 409.671875 418.6750 418.671875
$\begin{array}{c} 409.578125 \\ 409.584375 \\ \hline 409.590625 \\ \hline \end{array} \begin{array}{c} 418.584375 \\ 418.584375 \\ \hline \end{array} \begin{array}{c} 418.584375 \\ 418.590625 \\ \hline \end{array} \\ \begin{array}{c} 409.6000 \\ \hline \end{array} \begin{array}{c} 409.596875 \\ 409.603125 \\ \hline \end{array} \begin{array}{c} 418.6000 \\ \hline \end{array} \begin{array}{c} 418.596875 \\ 418.603125 \\ \hline \end{array} \\ \begin{array}{c} 409.6125 \\ \hline \end{array} \begin{array}{c} 409.609375 \\ 409.615625 \\ \hline \end{array} \begin{array}{c} 418.6125 \\ \hline \end{array} \begin{array}{c} 418.609375 \\ 418.615625 \\ \hline \end{array} \\ \begin{array}{c} 418.6125 \\ \hline \end{array} \begin{array}{c} 418.621875 \\ 418.621875 \\ \hline \end{array} \\ \begin{array}{c} 409.621875 \\ 409.62125 \\ \hline \end{array} \begin{array}{c} 418.6250 \\ \hline \end{array} \begin{array}{c} 418.621875 \\ 418.628125 \\ \hline \end{array} \\ \begin{array}{c} 409.634375 \\ 409.634375 \\ \hline \end{array} \begin{array}{c} 418.634375 \\ 418.634375 \\ \hline \end{array} \\ \begin{array}{c} 418.634375 \\ 418.640625 \\ \hline \end{array} \\ \begin{array}{c} 409.653125 \\ \hline \end{array} \begin{array}{c} 409.653125 \\ \hline \end{array} \begin{array}{c} 418.6500 \\ \hline \end{array} \begin{array}{c} 418.653125 \\ \hline \end{array} \\ \begin{array}{c} 418.659375 \\ 418.665625 \\ \hline \end{array} \\ \begin{array}{c} 418.659375 \\ 418.665625 \\ \hline \end{array} \begin{array}{c} 418.665625 \\ \hline \end{array} \\ \begin{array}{c} 418.671875 \\ \hline \end{array} \end{array} \begin{array}{c} 418.671875 \\ \hline \end{array} \end{array}$
409.5875 409.590625 418.5875 418.590625 409.6000 409.596875 418.6000 418.596875 409.603125 418.6000 418.603125 409.6125 409.609375 418.6125 418.609375 409.6250 409.621875 418.621875 418.621875 409.634375 409.634375 418.6375 418.634375 409.640625 409.640625 418.6375 418.646875 409.653125 418.6500 418.653125 409.6625 409.659375 418.6625 418.659375 409.6750 409.671875 418.671875 418.671875
$\begin{array}{c} 409.590625 \\ 409.6000 \\ \hline \\ 409.603125 \\ \hline \\ 409.603125 \\ \hline \\ 409.603125 \\ \hline \\ 409.6125 \\ \hline \\ 409.615625 \\ \hline \\ 409.621875 \\ \hline \\ 409.628125 \\ \hline \\ 409.634375 \\ \hline \\ 409.634375 \\ \hline \\ 409.634375 \\ \hline \\ 409.640625 \\ \hline \\ 409.653125 \\ \hline \\ 409.665625 \\ \hline \\ 409.665625 \\ \hline \\ 409.6750 \\ \hline \\ 409.671875 \\ \hline \\ 409.671875 \\ \hline \\ 409.6750 \\ \hline \\ 409.671875 \\ \hline \\ 418.6000 \\ \hline \\ 418.621875 \\ \hline \\ 418.621875 \\ \hline \\ 418.621875 \\ \hline \\ 418.628125 \\ \hline \\ 418.634375 \\ \hline \\ 418.634375 \\ \hline \\ 418.640625 \\ \hline \\ 418.653125 \\ \hline \\ 418.659375 \\ \hline \\ 418.665625 \\ \hline \\ 418.665625 \\ \hline \\ 418.671875 \\ \hline \\ \\ \\ 418.671875 \\ \hline \\ \\ 418.671875 \\ \hline \\ \\ \\ 418.671875 \\ \hline \\ \\ \\ 418.671875 \\ \hline \\ \\ \\ \\ \\ \\ \\ \\ \\ \\ \\ \\ \\ \\ \\ \\ \\ $
409.6000 409.603125 418.6000 418.603125 409.6125 409.609375 418.6125 418.609375 409.6250 409.621875 418.621875 418.621875 409.6375 409.634375 418.6375 418.634375 409.630625 409.640625 418.6375 418.640625 409.653125 418.6500 418.653125 409.6625 409.659375 418.6625 418.659375 409.6750 409.671875 418.671875 409.6750 418.671875
$\begin{array}{c} 409.603125 \\ 409.603125 \\ \hline \\ 409.6125 \\ \hline \\ 409.6125 \\ \hline \\ 409.6250 \\ \hline \\ 409.621875 \\ \hline \\ 409.628125 \\ \hline \\ 409.634375 \\ \hline \\ 409.634375 \\ \hline \\ 409.640625 \\ \hline \\ 409.653125 \\ \hline \\ 409.665625 \\ \hline \\ 409.6750 \\ \hline \\ 409.671875 \\ \hline \\ 409.671875 \\ \hline \\ 418.603125 \\ \hline \\ 418.6125 \\ \hline \\ 418.621875 \\ \hline \\ 418.628125 \\ \hline \\ 418.634375 \\ \hline \\ 418.634375 \\ \hline \\ 418.640625 \\ \hline \\ 418.653125 \\ \hline \\ 418.653125 \\ \hline \\ 418.659375 \\ \hline \\ 418.665625 \\ \hline \\ 418.665625 \\ \hline \\ 418.671875 \\ \hline \\ \\ \\ 418.671875 \\ \hline \\ \\ \\ 418.671875 \\ \hline \\ \\ \\ 418.671875 \\ \hline \\ \\ \\ 418.671875 \\ \hline \\ \\ \\ \\ \\ \\ \\ \\ \\ \\ \\ \\ \\ \\ \\ \\ \\ $
409.6125 409.615625 418.6125 418.615625 409.6250 409.621875 418.6250 418.621875 409.63125 418.6250 418.628125 409.6375 409.634375 418.6375 418.634375 409.6500 409.646875 418.6500 418.646875 409.653125 418.653125 418.659375 409.6625 409.656625 418.665625 409.6750 409.671875 418.671875
$\begin{array}{c} 409.615625 \\ 409.621875 \\ 409.628125 \\ \end{array} \begin{array}{c} 418.6250525 \\ 418.621875 \\ 409.628125 \\ \end{array} \begin{array}{c} 418.621875 \\ 418.628125 \\ \end{array} \\ \begin{array}{c} 409.634375 \\ 409.640625 \\ \end{array} \begin{array}{c} 418.634375 \\ 418.634375 \\ \end{array} \\ \begin{array}{c} 418.634375 \\ 418.640625 \\ \end{array} \\ \begin{array}{c} 409.6500 \\ \end{array} \begin{array}{c} 409.646875 \\ 409.653125 \\ \end{array} \begin{array}{c} 418.6500 \\ 418.653125 \\ \end{array} \begin{array}{c} 418.653125 \\ \end{array} \\ \begin{array}{c} 409.665625 \\ \end{array} \begin{array}{c} 418.6625 \\ \end{array} \begin{array}{c} 418.659375 \\ 418.665625 \\ \end{array} \\ \begin{array}{c} 409.6750 \\ \end{array} \begin{array}{c} 409.671875 \\ \end{array} \begin{array}{c} 418.671875 \\ \end{array} \end{array} \begin{array}{c} 418.671875 \\ \end{array} \end{array}$
409.6250 409.628125 418.6250 418.628125 409.6375 409.634375 418.6375 418.634375 409.640625 418.6375 418.640625 409.6500 409.646875 418.6500 418.653125 409.6625 409.659375 418.6625 418.659375 409.6750 409.671875 418.671875 409.6750 418.671875
409.628125 418.628125 409.634375 418.634375 409.640625 418.6375 409.6500 409.646875 409.653125 418.6500 409.6625 418.653125 409.665625 418.6625 409.6750 418.671875 418.6750 418.671875
409.6375 409.640625 418.6375 418.640625 409.6500 409.646875 418.6500 418.646875 409.653125 418.653125 418.653125 409.6625 409.659375 418.6625 418.665625 409.6750 409.671875 418.671875
409.640625 418.640625 409.6500 409.646875 418.6500 409.653125 418.653125 409.6625 409.659375 418.6625 409.665625 418.665625 409.6750 418.671875
409.6500 409.653125 418.6500 418.653125 409.6625 409.659375 418.6625 418.659375 409.665625 418.6625 418.665625 409.6750 418.671875 418.671875
409.653125 418.653125 409.6625 409.659375 418.6625 409.665625 418.665625 409.6750 418.671875
409.6625 409.665625 418.6625 418.665625 409.6750 409.671875 418.6750 418.671875
409.665625 418.665625 409.6750 409.671875 418.6750 418.671875
409.6750 418.6750
409.6875 418.6875 418.684375
409.690625 418.690625
409.7000 409.696875 418.7000 418.696875
409.703125 418.7000 418.703125
409.7125 418.7125 418.709375
409.715625 418.715625 418.715625
409.7250 409.721875 418.7250 418.721875
409.728125 418.728125 418.728125
409.7375 418.7375 418.7375
409.740625 418.740625 418.740625
409.7500 418.7500 418.7500
409.753125 418.7500 418.753125
409.7625 418.7625 418.759375
409.765625 418.765625 418.765625

TABLE 1: Paired Channels			
Center Frequency 12.5KHz	Center Frequency 6.25KHz	Center Frequency 12.5KHz	Center Frequency 6.25KHz
	409.771875		418.771875
409.7750	409.778125	418.7750	418.778125
	409.784375		418.784375
409.7875	409.790625	418.7875	418.790625
400 0000	409.796875	440.0000	418.796875
409.8000	409.803125	418.8000	418.803125
400.0125	409.809375	410.0125	418.809375
409.8125	409.815625	418.8125	418.815625
400.0250	409.821875	410.0250	418.821875
409.8250	409.828125	418.8250	418.828125
400.0255	409.834375	410.0255	418.834375
409.8375	409.840625	418.8375	418.840625
409.8500	409.846875	410.0500	418.846875
409.8500	409.853125	418.8500	418.853125
400.9625	409.859375	410.0625	418.859375
409.8625	409.865625	418.8625	418.865625
400.0750	409.871875	418.8750	418.871875
409.8750	409.878125		418.878125
400 9975	409.884375	418.8875	418.884375
409.8875	409.890625		418.890625
409.9000	409.896875	418.9000	418.896875
409.9000	409.903125		418.903125
400.012=	409.909375	418.9125	418.909375
409.9125	409.915625	416.9123	418.915625
409.9250	409.921875	418.9250	418.921875
409.9230	409.928125		418.928125
409.9375	409.934375	418.9375	418.934375
409.9373	409.940625	410.9373	418.940625
409.9500	409.946875	418.0500	418.946875
409.9300	409.953125	418.9500	418.953125
409.9625	409.959375	418.9625	418.959375
407.7023	409.965625	410.7023	418.965625
409.9750	409.971875	418.9750	418.971875
407.7730	409.978125	410.7730	418.978125
409.9875	409.984375	418.9875	418.984375
407.7673	409.990625		418.990625
410.0000	409.996875	419.0000	418.996875
110.0000	410.003125		419.003125
410.0125	410.009375	419.0125	419.009375
710.0123	410.015625	419.0123	419.015625
410.0250	410.021875	419.0250	419.021875
410.0230	410.028125		419.028125

TABLE 1: Paired Channels			
Center	Center	Center	Center
Frequency 12.5KHz	Frequency 6.25KHz	Frequency 12.5KHz	Frequency 6.25KHz
410.0375	410.034375		419.034375
410.0373	410.040625	419.0375	419.040625
410.0500	410.046875	419.0500	419.046875
410.0300	410.053125	419.0300	419.053125
410.0625	410.059375	419.0625	419.059375
410.0023	410.065625	419.0023	419.065625
410.0750	410.071875	419.0750	419.071875
410.0730	410.078125	417.0730	419.078125
410.0875	410.084375	419.0875	419.084375
410.0075	410.090625	417.0073	419.090625
410.1000	410.096875	419.1000	419.096875
410.1000	410.103125	417.1000	419.103125
410.1125	410.109375	419.1125	419.109375
410.1123	410.115625	419.1123	419.115625
410.1250	410.121875	419.1250	419.121875
410.1230	410.128125	419.1230	419.128125
410.1375	410.134375	419.1375	419.134375
410.1373	410.140625	419.1373	419.140625
410.1500	410.146875	419.1500	419.146875
410.1300	410.153125		419.153125
410.1625	410.159375	419.1625	419.159375
410.1023	410.165625		419.165625
410.1750	410.171875	419.1750	419.171875
410.1730	410.178125	419.1730	419.178125
410.1875	410.184375	419.1875	419.184375
410.1673	410.190625	419.1073	419.190625
410.2000	410.196875	419.2000	419.196875
410.2000	410.203125	419.2000	419.203125
410.2125	410.209375	419.2125	419.209375
410.2123	410.215625	419.2123	419.215625
410.2250	410.221875	419.2250	419.221875
410.2230	410.228125	419.2230	419.228125
410.2375	410.234375	419.2375	419.234375
410.2373	410.240625	417.2373	419.240625
410.2500	410.246875	419.2500	419.246875
+10.2300	410.253125		419.253125
410.2625	410.259375	419.2625	419.259375
+10.2023	410.265625		419.265625
410 2750	410.271875	410 2750	419.271875
410.2750	410.278125	419.2750 419.2	419.278125
410.2875 410.284375 410.290625 419.2875	410 2975	419.284375	
	410.290625	419.28/5	419.290625

TABLE 1: Paired Channels			
Center	Center Center	Center	
Frequency 12.5KHz	Frequency 6.25KHz	Frequency 12.5KHz	Frequency 6.25KHz
12,31112	410.296875	12.51112	419.296875
410.3000	410.303125	419.3000	419.303125
	410.309375		419.309375
410.3125	410.315625	419.3125	419.315625
	410.321875		419.321875
410.3250	410.328125	419.3250	419.328125
	410.334375		419.334375
410.3375	410.340625	419.3375	419.340625
	410.346875		419.346875
410.3500	410.353125	419.3500	419.353125
	410.359375		419.359375
410.3625	410.365625	419.3625	419.365625
	410.371875		419.371875
410.3750	410.378125	419.3750	419.378125
	410.384375		419.384375
410.3875	410.390625	419.3875	419.390625
	410.396875	419.4000	419.396875
410.4000	410.403125		419.403125
440.440.5	410.409375	419.4125	419.409375
410.4125	410.415625		419.415625
110 1250	410.421875		419.421875
410.4250	410.428125	419.4250	419.428125
410.4255	410.434375		419.434375
410.4375	410.440625	419.4375	419.440625
410 4500	410.446875	410.4500	419.446875
410.4500	410.453125	419.4500	419.453125
410 4625	410.459375	410.4625	419.459375
410.4625	410.465625	419.4625	419.465625
410 4750	410.471875	410 4750	419.471875
410.4750	410.478125	419.4750	419.478125
410.4875	410.484375	419.4875	419.484375
410.4673	410.490625	419.4673	419.490625
410.5000	410.496875	419.5000	419.496875
410.3000	410.503125	419.3000	419.503125
410.5125	410.509375	419.5125	419.509375
710.3123	410.515625	717.3143	419.515625
410.5250	410.521875	419.5250	419.521875
+10.J2JU	410.528125		419.528125
410.5375	410.534375	419.5375	419.534375
710.3373	410.540625	717.33/3	419.540625
410.5500	410.546875	419.5500	419.546875
410.3300	410.553125	417.3300	419.553125

TABLE 1: Paired Channels			
Center Frequency	Center Frequency	Center Frequency	Center Frequency
12.5KHz	6.25KHz	12.5KHz	6.25KHz
410.5625	410.559375	419.5625	419.559375
410.3023	410.565625	419.3023	419.565625
410.5750	410.571875	419.5750	419.571875
410.5750	410.578125	419.5750	419.578125
410 5975	410.584375	410 5075	419.584375
410.5875	410.590625	419.5875	419.590625
410.6000	410.596875	419.6000	419.596875
410.0000	410.603125	419.0000	419.603125
410.6125	410.609375	419.6125	419.609375
410.0123	410.615625	419.0123	419.615625
410.6250	410.621875	419.6250	419.621875
410.0230	410.628125	419.0230	419.628125
410.6375	410.634375	419.6375	419.634375
410.0373	410.640625	419.0373	419.640625
410.6500	410.646875	410.6500	419.646875
410.0300	410.653125	419.6500	419.653125
410 6625	410.659375	419.6625	419.659375
410.6625	410.665625		419.665625
410.6750	410.671875	410.6750	419.671875
410.0730	410.678125	419.6750	419.678125
410.6075	410.684375	410.6075	419.684375
410.6875	410.690625	419.6875	419.690625
410.7000	410.696875	410.7000	419.696875
410.7000	410.703125	419.7000	419.703125
410.7125	410.709375	410.7105	419.709375
410.7123	410.715625	419.7125	419.715625
410.7250	410.721875	419.7250	419.721875
410.7250	410.728125		419.728125
410.7375	410.734375	419.7375	419.734375
410.7373	410.740625		419.740625
410.7500	410.746875	419.7500	419.746875
+10.7500	410.753125		419.753125
410.7625	410.759375	410.7625	419.759375
410.7625	410.765625	419.7625	419.765625
410.7750	410.771875	419.7750	419.771875

TABLE 1: Paired Channels			
Center Frequency 12.5KHz	Center Frequency 6.25KHz	Center Frequency 12.5KHz	Center Frequency 6.25KHz
	410.778125		419.778125
410.7875	410.784375	419.7875	419.784375
410.7673	410.790625	419.7673	419.790625
410.8000	410.796875	419.8000	419.796875
410.8000	410.803125	419.0000	419.803125
410.8125	410.809375	419.8125	419.809375
410.6123	410.815625	419.0123	419.815625
410.8250	410.821875	419.8250	419.821875
410.8230	410.828125	419.8230	419.828125
410.8375	410.834375	419.8375	419.834375
410.6575	410.840625	419.0373	419.840625
410.8500	410.846875	419.8500	419.846875
410.8300	410.853125	419.8300	419.853125
410.8625	410.859375	410.9625	419.859375
410.8023	410.865625	419.8625	419.865625
410.9750	410.871875	419.8750	419.871875
410.8750	410.878125		419.878125
410.8875	410.884375	419.8875	419.884375
410.8873	410.890625	419.0073	419.890625
410.9000	410.896875	419.9000	419.896875
410.9000	410.903125		419.903125
410.9125	410.909375	419.9125	419.909375
410.7123	410.915625	417.7123	419.915625
410.9250	410.921875	419.9250	419.921875
410.7230	410.928125	419.9250	419.928125
410.9375	410.934375	419.9375	419.934375
410.7373	410.940625	417.7373	419.940625
410.9500	410.946875	419.9500	419.946875
410.2300	410.953125	417.7300	419.953125
410.9625	410.959375	419.9625	419.959375
410.7023	410.965625		419.965625
410.9750	410.971875	419.9750	419.971875
710.7/30	410.978125		419.978125
410.9875	410.984375	419.9875 -	419.984375
410.98/3	410.990625		419.990625

TABLE 2: Single Channel		
Center Frequency 12.5kHz	Center Frequency 6.25 kHz	
411.0000	410.996875	
	411.003125	
411.0125	411.009375	
	411.015625	
	411.021875	
411.0250	411.028125	
	411.034375	
411.0375	411.040625	
411.0500	411.046875	
411.0500	411.053125	
	411.059375	
411.0625	411.065625	
444.0==0	411.071875	
411.0750	411.078125	
444.00==	411.084375	
411.0875	411.090625	
411 1000	411.096875	
411.1000	411.103125	
411 1105	411.109375	
411.1125	411.115625	
411 1250	411.121875	
411.1250	411.128125	
A11 1275	411.134375	
411.1375	411.140625	
411.1500	411.146875	
	411.153125	
411.1625	411.159375	
411.1023	411.165625	
411.1750	411.171875	
411.1730	411.178125	
411.1875	411.184375	
	411.190625	
411.2000	411.196875	
	411.203125	
411.2125	411.209375	
· · · · · · · · · · · · · · · · · · ·	411.215625	
411.2250	411.221875	
	411.228125	
411.2375	411.234375	
111.2373	411.240625	

TABLE 2: Single Channel		
Center Frequency 12.5kHz	Center Frequency 6.25 kHz	
411.2500	411.246875	
411.2500	411.253125	
411.2625	411.259375	
	411.265625	
444.0000	411.271875	
411.2750	411.278125	
	411.284375	
411.2875	411.290625	
	411.296875	
411.3000	411.303125	
	411.309375	
411.3125	411.315625	
	411.321875	
411.3250	411.328125	
	411.334375	
411.3375	411.340625	
444.0700	411.346875	
411.3500	411.353125	
	411.359375	
411.3625	411.365625	
411.2750	411.371875	
411.3750	411.378125	
411 2075	411.384375	
411.3875	411.390625	
444 4000	411.396875	
411.4000	411.403125	
411 4125	411.409375	
411.4125	411.415625	
411 4250	411.421875	
411.4250	411.428125	
411 4275	411.434375	
411.4375	411.440625	
411 4500	411.446875	
411.4500	411.453125	
411 4625	411.459375	
411.4625	411.465625	
411 4750	411.471875	
411.4750	411.478125	
411 4075	411.484375	
411.4875	411.490625	

TABLE 2: Single Channel		
Center Frequency	Center Frequency	
12.5kHz	6.25 kHz 411.496875	
411.5000	411.503125	
411.5125	411.509375	
	411.515625	
411.5250	411.521875	
	411.528125	
411.5375	411.534375	
	411.540625	
411.5500	411.546875	
	411.553125	
411.5625	411.559375	
	411.565625	
411.5750	411.571875	
	411.578125	
411.5875	411.584375	
111.5075	411.590625	
411.6000	411.596875	
411.0000	411.603125	
411.6125	411.609375	
411.0123	411.615625	
411,6250	411.621875	
411.6250	411.628125	
411.6375	411.634375	
	411.640625	
411.6500	411.646875	
411.6500	411.653125	
	411.659375	
411.6625	411.665625	
	411.671875	
411.6750	411.678125	
	411.684375	
411.6875	411.690625	
	411.696875	
411.7000	411.703125	
	411.709375	
411.7125	411.715625	
	411.721875	
411.7250	411.728125	
	411.734375	
411.7375	411.740625	
	411.746875	
411.7500	411.753125	
	411./33143	

TABLE 2: Single Channel		
Center Frequency 12.5kHz	Center Frequency 6.25 kHz	
411.7605	411.759375	
411.7625	411.765625	
444.===0	411.771875	
411.7750	411.778125	
444 = 0 = 2	411.784375	
411.7875	411.790625	
411,0000	411.796875	
411.8000	411.803125	
411.0105	411.809375	
411.8125	411.815625	
414.0250	411.821875	
411.8250	411.828125	
411 0275	411.834375	
411.8375	411.840625	
411.0700	411.846875	
411.8500	411.853125	
411.0625	411.859375	
411.8625	411.865625	
411.0750	411.871875	
411.8750	411.878125	
411.8875	411.884375	
411.00/3	411.890625	
411.9000	411.896875	
411.9000	411.903125	
411.9125	411.909375	
411.7123	411.915625	
411.9250	411.921875	
411.9230	411.928125	
411.9375	411.934375	
T11./J/J	411.940625	
411.9500	411.946875	
411.7500	411.953125	
411.9625	411.959375	
T11.7023	411.965625	
411.9750	411.971875	
711.7730	411.978125	
411.9875	411.984375	
.11.7070	411.990625	
412.0000	411.996875	
112.0000	412.003125	
412.0125	412.009375	
T14.U14J	412.015625	

TABLE 2: Single Channel		
Center Frequency	Center Frequency	
12.5kHz	6.25 kHz 412.021875	
412.0250		
	412.028125	
412.0375	412.034375	
	412.040625	
412.0500	412.046875	
	412.053125	
412.0625	412.059375	
	412.065625	
412.0750	412.071875	
	412.078125	
412.0875	412.084375	
	412.090625	
412.1000	412.096875	
	412.103125	
412.1125	412.109375	
712.1123	412.115625	
412.1250	412.121875	
412.1230	412.128125	
412.1375	412.134375	
412.1373	412.140625	
412 1500	412.146875	
412.1500	412.153125	
412.1625	412.159375	
	412.165625	
412 1750	412.171875	
412.1750	412.178125	
	412.184375	
412.1875	412.190625	
	412.196875	
412.2000	412.203125	
	412.209375	
412.2125	412.215625	
	412.221875	
412.2250	412.228125	
	412.234375	
412.2375	412.240625	
	412.246875	
412.2500	412.253125	
	412.259375	
412.2625	412.265625	
	412.271875	
412.2750		
	412.278125	

TABLE 2: Single Channel		
Center Frequency 12.5kHz	Center Frequency 6.25 kHz	
412.2875	412.284375	
412.2073	412.290625	
412 2000	412.296875	
412.3000	412.303125	
412 2125	412.309375	
412.3125	412.315625	
412 2250	412.321875	
412.3250	412.328125	
410 2077	412.334375	
412.3375	412.340625	
412.2500	412.346875	
412.3500	412.353125	
410.2625	412.359375	
412.3625	412.365625	
	412.371875	
412.3750	412.378125	
	412.384375	
412.3875	412.390625	
	412.396875	
412.4000	412.403125	
	412.409375	
412.4125	412.415625	
	412.421875	
412.4250	412.428125	
	412.434375	
412.4375	412.440625	
442.4700	412.446875	
412.4500	412.453125	
	412.459375	
412.4625	412.465625	
412.4550	412.471875	
412.4750	412.478125	
440 40==	412.484375	
412.4875	412.490625	
412 5000	412.496875	
412.5000	412.503125	
412.5125	412.509375	
412.5125	412.515625	
412.5250	412.521875	
412.5250	412.528125	
410 5275	412.534375	
412.5375	412.540625	

TABLE 2: Single Channel			
Center Frequency	Center Frequency Center Frequency		
12.5kHz	6.25 kHz 412.546875		
412.5500			
412.5625	412.553125		
	412.559375		
	412.565625		
412.5750	412.571875		
	412.578125		
412.5875	412.584375		
	412.590625		
412.6000	412.596875		
	412.603125		
412.6125	412.609375		
	412.615625		
412.6250	412.621875		
	412.628125		
412.6375	412.634375		
412.0373	412.640625		
412.6500	412.646875		
412.0300	412.653125		
412.6625	412.659375		
412.0023	412.665625		
412.6750	412.671875		
412.0/30	412.678125		
	412.684375		
412.6875	412.690625		
412.7000	412.696875		
	412.703125		
	412.709375		
412.7125	412.715625		
	412.721875		
412.7250	412.728125		
	412.734375		
412.7375	412.740625		
	412.746875		
412.7500	412.753125		
	412.759375		
412.7625	412.765625		
	412.771875		
412.7750	412.778125		
	412.784375		
412.7875	412.790625		
	412.796875		
412.8000	412.803125		
	712.003123		

TABLE 2: Single Channel		
Center Frequency 12.5kHz	Center Frequency 6.25 kHz	
412.8125	412.809375	
412.0123	412.815625	
412.8250	412.821875	
	412.828125	
412.0275	412.834375	
412.8375	412.840625	
412.0500	412.846875	
412.8500	412.853125	
412.9725	412.859375	
412.8625	412.865625	
412.0750	412.871875	
412.8750	412.878125	
412.0075	412.884375	
412.8875	412.890625	
412.0000	412.896875	
412.9000	412.903125	
412.0125	412.909375	
412.9125	412.915625	
412.0250	412.921875	
412.9250	412.928125	
412.0275	412.934375	
412.9375	412.940625	
412.9500	412.946875	
412.9300	412.953125	
412.0725	412.959375	
412.9625	412.965625	
412.0750	412.971875	
412.9750	412.978125	
412.0075	412.984375	
412.9875	412.990625	
412,0000	412.996875	
413.0000	413.003125	
413.0125	413.009375	
713.0123	413.015625	
413 0250	413.021875	
413.0250	413.028125	
413.0375	413.034375	
	413.040625	
413.0500	413.046875	
415.0500	413.053125	
413.0625	413.059375	
113.0023	413.065625	

TABLE 2: Single Channel		
Center Frequency Center Frequency		
12.5kHz	6.25 kHz 413.071875	
413.0750		
413.0875	413.078125	
	413.084375	
	413.090625	
413.1000	413.096875	
	413.103125	
413.1125	413.109375	
	413.115625	
413.1250	413.121875	
	413.128125	
413.1375	413.134375	
	413.140625	
413.1500	413.146875	
	413.153125	
413.1625	413.159375	
+13.1023	413.165625	
413.1750	413.171875	
413.1730	413.178125	
413.1875	413.184375	
413.1073	413.190625	
412 2000	413.196875	
413.2000	413.203125	
	413.209375	
413.2125	413.215625	
413.2250	413.221875	
	413.228125	
	413.234375	
413.2375	413.240625	
	413.246875	
413.2500	413.253125	
	413.259375	
413.2625	413.265625	
	413.271875	
413.2750	413.278125	
	413.284375	
413.2875	413.290625	
	413.296875	
413.3000	413.303125	
	413.309375	
413.3125	413.315625	
	413.321875	
413.3250		
	413.328125	

Center Frequency 12.5kHz Center Frequency 6.25 kHz 413.3375 413.34375 413.340625 413.340625 413.3500 413.346875 413.35125 413.353125 413.37875 413.359375 413.37875 413.37875 413.378125 413.378125 413.390625 413.390625 413.4000 413.396875 413.403125 413.403125 413.4125 413.41875 413.428125 413.428125 413.4375 413.434375 413.4500 413.446875 413.4501 413.459375 413.4525 413.459375 413.47875 413.47875 413.47875 413.47875 413.4875 413.484375 413.5000 413.490625 413.51562 413.590375 413.5250 413.59375 413.53475 413.594625 413.5375 413.546875 413.590625 413.59375 413.590625 413.59375 413.5906	TABLE 2: Single Channel		
413.3375 413.340625 413.3500 413.346875 413.35125 413.353125 413.3625 413.35375 413.371875 413.371875 413.371875 413.371875 413.384375 413.390625 413.4000 413.390625 413.403125 413.403125 413.4250 413.421875 413.428125 413.421875 413.4375 413.434375 413.4500 413.453125 413.4502 413.453125 413.478125 413.471875 413.47812 413.471875 413.478125 413.478125 413.484375 413.490625 413.5000 413.490625 413.503125 413.503125 413.5250 413.59375 413.528125 413.534375 413.5346875 413.5346875 413.5500 413.5346875 413.5502 413.559375 413.578125 413.578125 413.578125 413.578125 413.58875 413.584375			
413.340625 413.3500 413.346875 413.353125 413.353125 413.365625 413.37875 413.37812 413.378125 413.3875 413.384375 413.4000 413.490875 413.4125 413.403125 413.4250 413.421875 413.4375 413.4375 413.4500 413.440625 413.4500 413.453125 413.453125 413.453125 413.4780 413.45375 413.47812 413.47875 413.47812 413.47875 413.47812 413.484375 413.5000 413.484375 413.5001 413.503125 413.5125 413.50375 413.5125 413.59375 413.515625 413.516625 413.5375 413.540625 413.5375 413.540625 413.5500 413.540625 413.559375 413.559375 413.5780 413.578125 413.5780 413.578125 413.578125 413.584375	413.3375	413.334375	
413.3500 413.353125 413.3625 413.359375 413.3780 413.371875 413.378125 413.378125 413.3875 413.384375 413.4000 413.396875 413.403125 413.403125 413.4125 413.409375 413.4250 413.421875 413.4375 413.434375 413.4500 413.459375 413.4502 413.459375 413.4750 413.471875 413.4750 413.471875 413.4875 413.484375 413.4875 413.490625 413.5000 413.496875 413.503125 413.503125 413.5250 413.515625 413.5375 413.521875 413.5375 413.546875 413.5500 413.546875 413.559375 413.546875 413.5750 413.559375 413.578125 413.578125 413.578125 413.578125		413.340625	
413.353125 413.359375 413.359375 413.3780 413.371875 413.378125 413.378125 413.3875 413.384375 413.4000 413.396875 413.403125 413.403125 413.4250 413.421875 413.428125 413.428125 413.4375 413.434375 413.4500 413.453125 413.4500 413.459375 413.4750 413.478125 413.4750 413.478125 413.4875 413.484375 413.5000 413.496875 413.5000 413.503125 413.5000 413.503125 413.5125 413.503125 413.5250 413.521875 413.5250 413.521875 413.5375 413.546875 413.53025 413.546875 413.5500 413.55625 413.57802 413.571875 413.57802 413.578125 413.5875 413.584375	413.3500	413.346875	
413.3625 413.365625 413.3750 413.371875 413.3875 413.384375 413.390625 413.390625 413.4000 413.396875 413.403125 413.409375 413.4125 413.418625 413.4250 413.421875 413.4375 413.434375 413.4500 413.446625 413.4500 413.459375 413.465625 413.471875 413.4750 413.471875 413.4875 413.484375 413.5000 413.484375 413.5001 413.500325 413.5125 413.500375 413.5250 413.521875 413.5250 413.521875 413.5375 413.546625 413.53025 413.546875 413.5500 413.546875 413.55025 413.559375 413.5750 413.571875 413.571875 413.571875 413.5875 413.584375		413.353125	
413.3750 413.371875 413.371875 413.371875 413.3875 413.384375 413.4000 413.390625 413.403125 413.403125 413.4125 413.409375 413.4250 413.421875 413.4375 413.434375 413.4500 413.459375 413.459375 413.459375 413.4750 413.471875 413.4875 413.48375 413.4875 413.484375 413.5000 413.490625 413.503125 413.503125 413.5250 413.509375 413.528125 413.528125 413.5375 413.546875 413.5500 413.534375 413.5500 413.553125 413.5500 413.553125 413.5750 413.571875 413.578125 413.571875 413.5875 413.584375	412.2625	413.359375	
413.3750 413.378125 413.384375 413.384375 413.4000 413.396875 413.403125 413.409375 413.4125 413.421875 413.4250 413.428125 413.4375 413.434375 413.4500 413.446875 413.45025 413.459375 413.478125 413.471875 413.478125 413.478125 413.47812 413.478125 413.5000 413.496875 413.500125 413.503125 413.5125 413.599375 413.5250 413.521875 413.534375 413.528125 413.534375 413.546875 413.5500 413.534375 413.55025 413.559375 413.57825 413.571875 413.578125 413.578125 413.5875 413.578125 413.5875 413.584375	413.3625	413.365625	
413.378125 413.384375 413.390625 413.4000 413.396875 413.403125 413.409375 413.409375 413.421875 413.421875 413.434375 413.434375 413.4500 413.446875 413.4502 413.453125 413.4750 413.471875 413.471875 413.471875 413.4875 413.484375 413.5000 413.496875 413.5125 413.509375 413.5125 413.5125 413.5250 413.521875 413.534375 413.534375 413.534375 413.546875 413.5500 413.546875 413.55025 413.553125 413.57875 413.57875 413.57875 413.578125 413.57875 413.578125 413.58875 413.584375	412.2750	413.371875	
413.3875 413.390625 413.4000 413.396875 413.403125 413.409375 413.4125 413.421875 413.4250 413.421875 413.434375 413.434375 413.4375 413.440625 413.4500 413.453125 413.459375 413.459375 413.47875 413.471875 413.478125 413.478125 413.48475 413.490625 413.5000 413.503125 413.5125 413.509375 413.5125 413.512625 413.521875 413.534375 413.5375 413.546875 413.5500 413.546875 413.55025 413.559375 413.578125 413.571875 413.578125 413.578125 413.5785 413.578125 413.5875 413.584375	413.3750	413.378125	
413.390625 413.4000 413.396875 413.403125 413.409375 413.415625 413.415625 413.421875 413.428125 413.4375 413.434375 413.4500 413.45875 413.45025 413.459375 413.471875 413.471875 413.478125 413.478125 413.48475 413.484375 413.5000 413.500125 413.5125 413.509375 413.5125 413.515625 413.521875 413.521875 413.5375 413.546875 413.546875 413.546875 413.5500 413.546875 413.55025 413.553125 413.578125 413.571875 413.578125 413.578125 413.578125 413.578125 413.58875 413.584375	412.2077	413.384375	
413,4000 413,403125 413,4125 413,409375 413,415625 413,421875 413,428125 413,428125 413,434375 413,434375 413,4500 413,446875 413,453125 413,459375 413,478125 413,478125 413,478125 413,478125 413,484375 413,490625 413,5000 413,503125 413,503125 413,503125 413,515625 413,515625 413,534375 413,540625 413,540625 413,540625 413,553125 413,553125 413,56625 413,571875 413,571875 413,578125 413,584375 413,584375	413.38/5	413.390625	
413.403125 413.409375 413.415625 413.421875 413.421875 413.434375 413.434375 413.434375 413.4500 413.459375 413.459375 413.478125 413.471875 413.471875 413.4875 413.490625 413.5000 413.503125 413.5125 413.5125 413.521875 413.521875 413.534375 413.534375 413.540625 413.553125 413.553125 413.553125 413.578125 413.578125 413.578125 413.578125 413.578125 413.584375	442 4000	413.396875	
413.4125 413.415625 413.42810 413.428125 413.4375 413.434375 413.4375 413.440625 413.4500 413.45875 413.453125 413.459375 413.478125 413.478125 413.47812 413.484375 413.490625 413.490625 413.5000 413.503125 413.5125 413.509375 413.5125 413.528125 413.528125 413.534375 413.5375 413.540625 413.559375 413.559375 413.578125 413.578125 413.578125 413.578125 413.578125 413.584375	413.4000	413.403125	
413.415625 413.4250 413.421875 413.428125 413.434375 413.434375 413.446025 413.4500 413.453125 413.453125 413.459375 413.471875 413.478125 413.484375 413.490625 413.5000 413.503125 413.5125 413.521875 413.521875 413.534375 413.534375 413.546875 413.5500 413.553125 413.578125 413.57875 413.57875 413.57875 413.578125 413.584375	412.4125	413.409375	
413,4250 413,428125 413,4375 413,440625 413,4500 413,446875 413,453125 413,453125 413,465625 413,471875 413,478125 413,478125 413,490625 413,490625 413,503125 413,503125 413,5125 413,515625 413,528125 413,534375 413,5375 413,546875 413,5500 413,546875 413,553125 413,559375 413,578125 413,578125 413,578125 413,578125 413,584375 413,584375	413.4125	413.415625	
413.428125 413.4375 413.4375 413.4340625 413.4500 413.453125 413.453125 413.459375 413.478125 413.478125 413.4875 413.490625 413.5000 413.503125 413.503125 413.515625 413.521875 413.528125 413.534375 413.540625 413.5500 413.53125 413.553125 413.578125 413.578125 413.578125 413.578125 413.584375	110 1050	413.421875	
413.4375 413.440625 413.4500 413.446875 413.453125 413.459375 413.47875 413.471875 413.478125 413.478125 413.484375 413.490625 413.5000 413.503125 413.5125 413.509375 413.5125 413.515625 413.521875 413.528125 413.534375 413.540625 413.5500 413.546875 413.559375 413.559375 413.571875 413.571875 413.578125 413.578125 413.584375 413.584375	413.4250	413.428125	
413.440625 413.4500 413.446875 413.453125 413.459375 413.4625 413.459375 413.471875 413.471875 413.484375 413.484375 413.5000 413.496875 413.503125 413.509375 413.5125 413.515625 413.521875 413.521875 413.534375 413.540625 413.5500 413.546875 413.559375 413.559375 413.571875 413.571875 413.578125 413.578125 413.584375 413.584375		413.434375	
413.4500 413.453125 413.4625 413.459375 413.47875 413.471875 413.478125 413.484375 413.5000 413.496875 413.503125 413.503125 413.5125 413.515625 413.521875 413.521875 413.534375 413.546875 413.5500 413.546875 413.553125 413.559375 413.57805 413.571875 413.578125 413.578125 413.584375 413.584375	413.4375	413.440625	
413.453125 413.4625 413.459375 413.47875 413.47875 413.478125 413.484375 413.5000 413.490625 413.503125 413.503125 413.5125 413.515625 413.528125 413.528125 413.534375 413.540625 413.5500 413.553125 413.578125 413.578125 413.578125 413.578125 413.584375 413.584375		413.446875	
413.4625 413.465625 413.4750 413.471875 413.4875 413.484375 413.5000 413.490625 413.503125 413.503125 413.515625 413.515625 413.528125 413.528125 413.5375 413.540625 413.5500 413.546875 413.559375 413.559375 413.571875 413.571875 413.578125 413.578125 413.584375 413.584375	413.4500	413.453125	
$\begin{array}{c} 413.465625 \\ 413.471875 \\ \hline 413.478125 \\ \hline 413.484375 \\ \hline 413.490625 \\ \hline 413.5000 \\ \hline 413.503125 \\ \hline 413.503125 \\ \hline 413.5125 \\ \hline 413.5250 \\ \hline 413.528125 \\ \hline 413.534375 \\ \hline 413.534375 \\ \hline 413.534375 \\ \hline 413.553125 \\ \hline 413.5750 \\ \hline 413.5750 \\ \hline 413.5750 \\ \hline 413.578125 \\ \hline 413.584375 \\ \hline \end{array}$		413.459375	
413.4750 413.478125 413.484375 413.490625 413.5000 413.496875 413.503125 413.509375 413.5125 413.515625 413.521875 413.528125 413.534375 413.540625 413.553125 413.559375 413.571875 413.571875 413.578125 413.584375	413.4625	413.465625	
$ \begin{array}{r} 413.478125 \\ 413.484375 \\ 413.490625 \\ 413.5000 \\ \hline 413.503125 \\ 413.503125 \\ 413.5125 \\ \hline 413.5125 \\ 413.521875 \\ 413.528125 \\ 413.528125 \\ 413.534375 \\ \hline 413.540625 \\ 413.553125 \\ 413.553125 \\ 413.5750 \\ \hline 413.5750 \\ \hline 413.578125 \\ 413.584375 \\ \hline 413.584375 \\ \hline 413.584375 \end{array} $	440.4550	413.471875	
413.4875 413.490625 413.5000 413.496875 413.503125 413.509375 413.5125 413.515625 413.521875 413.521875 413.534375 413.534375 413.540625 413.546875 413.553125 413.559375 413.571875 413.571875 413.578125 413.584375	413.4750	413.478125	
$ \begin{array}{r} 413.490625\\ 413.490625\\ 413.5000 \end{array} $ $ \begin{array}{r} 413.5000\\ 413.503125\\ 413.509375\\ 413.515625\\ 413.521875\\ 413.528125\\ 413.528125\\ 413.534375\\ 413.540625\\ 413.540625\\ 413.553125\\ 413.559375\\ 413.5750 \end{array} $ $ \begin{array}{r} 413.57500\\ 413.571875\\ 413.578125\\ 413.584375 \end{array} $ $ \begin{array}{r} 413.584375\\ 413.584375\\ 413.584375 \end{array} $	413.4875	413.484375	
413.5000 413.503125 413.509375 413.515625 413.521875 413.521875 413.534375 413.534375 413.5500 413.546875 413.553125 413.559375 413.571875 413.571875 413.578125 413.584375		413.490625	
$ \begin{array}{r} 413.503125 \\ 413.509375 \\ 413.515625 \\ 413.521875 \\ 413.528125 \\ 413.534375 \\ 413.540625 \\ 413.540625 \\ 413.553125 \\ 413.553125 \\ 413.565625 \\ 413.5750 \\ 413.578125 \\ 413.584375 \\ 413.584375 \end{array} $	442 7000	413.496875	
413.5125 413.515625 413.521875 413.521875 413.528125 413.534375 413.540625 413.546875 413.553125 413.553125 413.5625 413.571875 413.578125 413.578125 413.584375 413.584375	413.5000	413.503125	
$ \begin{array}{r} 413.515625 \\ 413.521875 \\ 413.528125 \\ 413.534375 \\ 413.540625 \\ 413.540625 \\ 413.553125 \\ 413.553125 \\ 413.559375 \\ 413.565625 \\ 413.571875 \\ 413.578125 \\ 413.584375 \\ \end{array} $		413.509375	
413.5250 413.528125 413.534375 413.540625 413.5500 413.546875 413.553125 413.559375 413.5625 413.571875 413.578125 413.584375	413.5125	413.515625	
413.528125 413.534375 413.540625 413.540625 413.553125 413.553125 413.5625 413.5750 413.5750 413.578125 413.584375	440.7070	413.521875	
413.5375 413.540625 413.540625 413.546875 413.553125 413.559375 413.5625 413.565625 413.571875 413.578125 413.584375 413.584375	413.5250	413.528125	
413.540625 413.540625 413.546875 413.553125 413.559375 413.565625 413.571875 413.578125 413.584375	410 5055	413.534375	
413.5500 413.553125 413.559375 413.565625 413.571875 413.578125 413.584375 413.584375	413.5375	413.540625	
413.553125 413.553125 413.559375 413.565625 413.571875 413.578125 413.584375	412.5500	413.546875	
413.5625 413.565625 413.571875 413.578125 413.584375	413.5500	413.553125	
413.565625 413.571875 413.578125 413.584375 413.584375	412.5625	413.559375	
413.5750 413.578125 413.584375	413.5625	413.565625	
413.578125 413.584375	412.5750	413.571875	
413.5875	413.5750	413.578125	
413.590625	412 5055	413.584375	
	413.58/5	413.590625	

TABLE 2: Single Channel		
Center Frequency Center Frequency		
12.5kHz	6.25 kHz 413.596875	
413.6000		
413.6125	413.603125 413.609375	
	413.615625	
413.6250	413.621875 413.628125	
413.6375	413.634375	
	413.640625	
413.6500	413.646875	
	413.653125	
413.6625	413.659375	
	413.665625	
413.6750	413.671875	
	413.678125	
413.6875	413.684375	
113.0073	413.690625	
413.7000	413.696875	
413.7000	413.703125	
413.7125	413.709375	
413.7123	413.715625	
413.7250	413.721875	
413.7230	413.728125	
412 727	413.734375	
413.7375	413.740625	
413.7500	413.746875	
	413.753125	
413.7625	413.759375	
	413.765625	
442 ===0	413.771875	
413.7750	413.778125	
112 = 2 = 2	413.784375	
413.7875	413.790625	
	413.796875	
413.8000	413.803125	
	413.809375	
413.8125	413.815625	
	413.821875	
413.8250	413.828125	
	413.834375	
413.8375	413.840625	
	413.846875	
413.8500	413.853125	
	113.033123	

TABLE 2: Single Channel		
Center Frequency 12.5kHz	Center Frequency 6.25 kHz	
413.8625	413.859375	
	413.865625	
413.8750	413.871875	
	413.878125	
412.0075	413.884375	
413.8875	413.890625	
412,000	413.896875	
413.9000	413.903125	
412.0125	413.909375	
413.9125	413.915625	
	413.921875	
413.9250	413.928125	
412.0255	413.934375	
413.9375	413.940625	
	413.946875	
413.9500	413.953125	
	413.959375	
413.9625	413.965625	
	413.971875	
413.9750	413.978125	
	413.984375	
413.9875	413.990625	
	413.996875	
414.0000	414.003125	
	414.009375	
414.0125	414.015625	
	414.021875	
414.0250	414.028125	
444.00==	414.034375	
414.0375	414.040625	
41.4.0500	414.046875	
414.0500	414.053125	
44.0.00	414.059375	
414.0625	414.065625	
	414.071875	
414.0750	414.078125	
414.0875	414.084375	
	414.090625	
44.4.4000	414.096875	
414.1000	414.103125	
	414.109375	
414.1125	414.115625	
	<u> </u>	

TABLE 2: Single Channel			
Center Frequency	Center Frequency Center Frequency		
12.5kHz	6.25 kHz 414.121875		
414.1250	111121070		
414.1375	414.128125		
	414.134375		
	414.140625		
414.1500	414.146875		
	414.153125		
414.1625	414.159375		
	414.165625		
414.1750	414.171875		
	414.178125		
414.1875	414.184375		
	414.190625		
414.2000	414.196875		
	414.203125		
414.2125	414.209375		
717.2123	414.215625		
414.2250	414.221875		
414.2230	414.228125		
414.2375	414.234375		
414.2373	414.240625		
414.2500	414.246875		
414.2500	414.253125		
41.4.2625	414.259375		
414.2625	414.265625		
414.2750	414.271875		
	414.278125		
444.00==	414.284375		
414.2875	414.290625		
	414.296875		
414.3000	414.303125		
	414.309375		
414.3125	414.315625		
	414.321875		
414.3250	414.328125		
	414.334375		
414.3375	414.340625		
	414.346875		
414.3500	414.353125		
	414.359375		
414.3625	414.365625		
	414.371875		
414.3750	414.378125		
	717.370123		

TABLE 2: Single Channel		
Center Frequency 12.5kHz	Center Frequency 6.25 kHz	
414.3875	414.384375	
	414.390625	
414.4000	414.396875	
	414.403125	
414 4105	414.409375	
414.4125	414.415625	
414.4250	414.421875	
414.4230	414.428125	
41.4.4275	414.434375	
414.4375	414.440625	
414.4500	414.446875	
414.4500	414.453125	
414.4605	414.459375	
414.4625	414.465625	
41.4.4750	414.471875	
414.4750	414.478125	
44.4.0==	414.484375	
414.4875	414.490625	
44.4.7000	414.496875	
414.5000	414.503125	
	414.509375	
414.5125	414.515625	
44.4.70	414.521875	
414.5250	414.528125	
414.5375	414.534375	
	414.540625	
44.4.7.00	414.546875	
414.5500	414.553125	
	414.559375	
414.5625	414.565625	
44.4.	414.571875	
414.5750	414.578125	
	414.584375	
414.5875	414.590625	
41.4.6000	414.596875	
414.6000	414.603125	
414.6125	414.609375	
	414.615625	
44.4.40	414.621875	
414.6250	414.628125	
41.4.6055	414.634375	
414.6375	414.640625	
L	l .	

TABLE 2: Single Channel		
Center Frequency 12.5kHz	Center Frequency 6.25 kHz	
414.6500	414.646875	
	414.653125	
414 6625	414.659375	
414.6625	414.665625	
414.6750	414.671875	
414.0730	414.678125	
414.6875	414.684375	
414.0873	414.690625	
414 7000	414.696875	
414.7000	414.703125	
414.7105	414.709375	
414.7125	414.715625	
414 7250	414.721875	
414.7250	414.728125	
414 7275	414.734375	
414.7375	414.740625	
414.7500	414.746875	
414.7500	414.753125	
414.7605	414.759375	
414.7625	414.765625	
414.5550	414.771875	
414.7750	414.778125	
414.7875	414.784375	
414./8/3	414.790625	
414.8000	414.796875	
414.8000	414.803125	
414 0125	414.809375	
414.8125	414.815625	
414 9250	414.821875	
414.8250	414.828125	
414 9275	414.834375	
414.8375	414.840625	
414.9500	414.846875	
414.8500	414.853125	
414 9625	414.859375	
414.8625	414.865625	
414.8750	414.871875	

TABLE 2: Single Channel		
Center Frequency Center Frequency		
12.5kHz	6.25 kHz	
	414.878125	
414.8875	414.884375	
	414.890625	
414.9000	414.896875	
	414.903125	
414.9125	414.909375	
	414.915625	
414.9250	414.921875	
111.7230	414.928125	
414.9375	414.934375	
414.7373	414.940625	
414.9500	414.946875	
414.9300	414.953125	
414.0625	414.959375	
414.9625	414.965625	
41.4.0750	414.971875	
414.9750	414.978125	
44400==	414.984375	
414.9875	414.990625	
41.5.0000	414.996875	
415.0000	415.003125	
415.0105	415.009375	
415.0125	415.015625	
44.5.00.50	415.021875	
415.0250	415.028125	
	415.034375	
415.0375	415.040625	
	415.046875	
415.0500	415.053125	
	415.059375	
415.0625	415.065625	
	415.071875	
415.0750	415.078125	
	415.084375	
415.0875	415.090625	
	415.096875	
415.1000	415.103125	
	713.103123	

4.3.10 Reserved

4.3.11 Plan for Bio-Medical Telemetry and Medical Radiocommunication

BIO-MEDICAL TELEMETRY ONLY

38-41 MHz (see Annex K) 174-216 MHz (see Annex K) 460.650-460.875 MHz (see US209 in Section 4.1.3) 465.650-465.875 MHz (see US209 in Section 4.1.3)

MEDICAL RADIOCOMMUNICATION

The following frequencies may be authorized for the purpose of conducting radio operations for the delivery or rendition of medical services to individuals, subject to the indicated limitations.

Frequency (MHz)	Class of Station(s)	Limitation
150.775	Base and Mobile	1
150.790	Base and Mobile	1
152.0075	Base	2
163.250	Base	2
462.950	Base and Mobile	3,5
462.975	Base and Mobile	3,5
463.000	Base and Mobile	3,4,6,7
463.025	Base and Mobile	3,4,6,7
463.050	Base and Mobile	3,4,6,7
463.075	Base and Mobile	3,4,7,8
463.100	Base and Mobile	3,4,7,8
463.125	Base and Mobile	3,4,7,8
463.150	Base and Mobile	3,4,7,8
463.175	Base and Mobile	3,4,7,8
467.950	Mobile Only	3,5,9
467.975	Mobile Only	3,5,9
468.000	Mobile Only	3,4,6,7,9
468.025	Mobile Only	3,4,6,7,9
468.050	Mobile Only	3,4,6,7,9
468.075	Mobile Only	3,4,6,7,9
468.100	Mobile Only	3,4,6,7,9
468.125	Mobile Only	3,4,6,7,9
468.150	Mobile Only	3,4,6,7,9
468.175	Mobile Only	3,4,6,7,9

- 1. This frequency may be authorized for base (FB or FC), mobile (ML or MS), mobile repeater (MLR), and for fixed (FX) operations to access a repeater which retransmits on a different frequency. This frequency shall be authorized for both federal and non-federal use with a maximum Effective Radiated Power (ERP) of 100 watts. Airborne operations on this frequency are prohibited. The fixed station classes included in this limitation are in addition to those mentioned in US73 (A).
- 2. This frequency may be authorized only for one-way paging communications to mobile receivers. Transmissions for the purpose of activating or controlling remote objects on this frequency will not be authorized.
 - 3. For two-frequency systems, separation between base and mobile transmit frequencies is 5 MHz.
- 4. For applications for new radio systems received after August 15, 1974, the eight frequency pairs listed below will be assigned in a block for shared operations subject to the following:
 - a. For uniformity in usage, these frequency pairs may be referred to by channel name, as follows:

Base and Mobile MHz	Mobile Only MHz	Channel Name
463.000	468.000	MED-ONE
463.025	468.025	MED-TWO
463.050	468.050	MED-THREE
463.075	468.075	MED-FOUR
463.100	468.100	MED-FIVE
463.125	468.125	MED-SIX
463.150	468.150	MED-SEVEN
463.175	468.175	MED-EIGHT

- b. Except as provided in subparagraphs e. and f. of this paragraph, mobile or portable stations must employ equipment which is both wired and equipped to transmit/receive, respectively, on each of these eight frequency pairs.
- c. Except as provided in subparagraph f. of this paragraph, base and fixed stations² must employ equipment which is both wired and equipped to transmit/receive, respectively, on at least four (three, if bio-medical telemetry operation is not employed in the system) of these eight frequency pairs.
- d. Multi-channel equipment requirements for use of these frequency pairs are intended to afford capability for alternating use of the individual frequencies, and ability to conduct simultaneous operations is not required. These requirements may be met in a single equipment unit or in any combination of equipment units suitable to the applicant's operations.
- e. Portable (hand-held) units operated with a maximum output power of 2.5 watts are exempted from the multi-channel equipment requirements specified in subparagraph c. of this paragraph.
- f. Stations located in the Canadian coordination zone (see Section 3.4), will be required to meet multi-channel equipment requirements only for those frequencies up to the number specified in subparagraphs b. and c. of this paragraph which have been assigned to the licensee after coordination with Canada in accordance with the applicable US-Canada agreement.
- 5. This frequency may be authorized for the dispatch of medical-care vehicles and personnel for the rendition or delivery of medical services. Central-dispatch operations serving multisystem requirements in an area-wide medical radio communications plan may be authorized and may include the designation of this frequency for intra-system and inter-system mutual assistance purposes.
- 6. This frequency may be authorized on a primary basis for operations in bio-medical telemetry systems. F1D, F2D, and F3E emissions may be authorized. On a secondary basis, subject to noninterference to bio-medical telemetry systems, this frequency may be authorized for the transmission of messages related to the efficient administration of organizations and facilities engaged in medical services operations.
 - 7. The continuous carrier mode of operation may be authorized for use of telemetry emission on this frequency.
- 8. This frequency may be authorized on a primary basis for communications, between medical facilities, vehicles, and personnel, related to medical supervision and instruction for treatment and transport of patients in the rendition or delivery of medical services. F2D and F3E emissions may be authorized. On a secondary basis, subject to noninterference to the foregoing types of operations, this frequency may be authorized for the transmission of messages related to the efficient administration of organizations and facilities engaged in medical services operations and for bio-medical telemetry transmissions, including the use of F1D emission.
- 9. This frequency may be assigned to a fixed station for the control of a base station repeater (FBR) if it is also assigned to the associated mobile station. Fixed stations operating on this frequency shall comply with the following requirements if they are located within 120 kilometers of the center of urbanized areas of 200,000 or more population.
- a. If the station is used to control one or more base station repeaters located within 45 degrees of azimuth, a directional antenna having a front-to-back ratio of at least 15 dB shall be used at the fixed station. For other situations, where a directional antenna cannot be used, a cardioid, bi-directional or omni-directional antenna may be employed. In each case, the antenna used must, consistent with reasonable design, produce a radiation pattern that provides only the coverage necessary to permit satisfactory control of each base station repeater and limit radiation in other directions to the extent feasible.
- b. The strength of the signal of a fixed station, controlling a single base station repeater, may not exceed by more than 6 dB, at the antenna terminal of the base station repeater receiver, the signal strength produced there by a unit of the associated mobile station. When the station controls more than one base station repeater, the 6 dB control-

-

² As indicated in Limitation 9, Section 4.3.11, transmissions by fixed stations are limited to the control of base station repeaters.

to-mobile signal difference need be verified at only one of the base station repeater sites. The measurement of the signal strength of the mobile unit must be made when such unit is transmitting from the fixed station location or, if that is not practical, from a location within 400 meters of the fixed station site.

- c. Each application for a fixed station to be authorized under the provisions of this paragraph shall be accompanied by a statement certifying that the output power of the proposed station transmitter will be adjusted to comply with the foregoing signal level limitation. Records of the measurements used to determine the signal ratio shall be kept with the station records and shall be made available for inspection upon request.
- d. Urbanized areas of 200,000 or more population are defined in the U.S. Census Population, 1960, Vol. 1, Table 23, Page 50. The centers of urbanized areas are determined from the Appendix, page 226, of the U.S. Commerce publication "Air Line Distance Between Cities in the United States."

4.3.12 Channeling Plan for Assignments in the Fixed Service in the 14500.0 to 14714.5 and 15136.5 to 15350.0 MHz

- 1. The following channeling plan became effective on January 1, 1982, for all assignments in the Fixed Service.
- 2. Existing assignments as of January 1, 1982 in the Fixed Service which are in the bands 14500.0 to 14714.5 MHz and 15136.5 to 15350.0 MHz that are not in compliance with the channeling plan may be retained until January 1, 1997. However, if existing equipment is replaced prior to January 1, 1997, assignments for the replaced equipment must be in accordance with the channeling plan.
- 3. This channeling plan is only applicable to assignments in the Fixed Service in the bands 14500.0 to 14714.5 and 15136.5 to 15350.0 MHz. The assigned frequency shall be chosen such that the frequency "2 of its necessary bandwidth shall not extend beyond the upper or lower limits of bands indicated herein. A general breakdown of these bands is:
 - a. For emission bandwidths equal to or greater than 3.5 MHz:

14500.0 to 14710.0 MHz

15140.0 to 15350.0 MHz

b. For emission bandwidths less than 3.5 MHz:

14710.0 to 14714.5 MHz

15136.5 to 15140.0 MHz

- 4. Criteria for assignments in the Fixed Service with emission bandwidths equal to or greater than 3.5 MHz:
 - a. The assigned frequency must center on one of the frequencies given in Table 1.
 - b. Multiple contiguous channels are to be used for emission bandwidths of 3.5 MHz or greater.
- c. In order to promote uniformity and to establish a natural guard band, it is strongly urged that frequencies be selected in pairs from the bands 14500.0 to 14710.0 and 15140.0 to 15350.0 on an equal basis.
 - 5. Criteria for assignments in the Fixed Service with emission bandwidth of less than 3.5 MHz:
- a. Assignments in the Fixed Service with emission bandwidths of less than 3.5 MHz are restricted to the bands:

14710.0 to 14714.5 MHz

and

15136.5 to 15140.0 MHz

b. Narrowband assignments, those with less than 3.5 MHz of necessary bandwidth, shall not be made in the bands 14500.0 to 14710.0 and 15140.0 to 15350.0 MHz.

Table 1: Center Frequencies (MHz) of 2.5 MHz Channels in the Bands 14500.0-14714.5 MHz and 15136.5-15350.0 MHz			
14500.0-14714.5 MHz	15136.5-15350.0 MHz		
*14501.25	*15141.25		
14503.75	15143.75		
14506.25	15146.25		
14508.75	15148.75		
14511.25	15151.25		
14513.75	15153.75		
14516.25	15156.25		
14518.75	15158.75		

Table 1: Center Frequencies (MHz) of 2.5 MHz Channels in the Bands 14500.0-14714.5 MHz and 15136.5-15350.0 MHz			
14500.0-14714.5 MHz 15136.5-15350.0 MHz			
14521.25	15161.25		
14523.75	15163.75		
14526.25	15166.25		
14528.75	15168.75		
14531.25	15171.25		
14533.75	15173.75		
14536.25	15176.25		
14538.75	15178.75		

Table 1: Center Frequencies (MHz) of 2.5 MHz Channels in the Bands 14500.0-14714.5 MHz and 15136.5-15350.0 MHz			
14500.0-14714.5 MHz	15136.5-15350.0 MHz		
14541.25	15181.25		
14543.75	15183.75		
14546.25	15186.25		
14548.75	15188.75		
14551.25	15191.25		
14553.75	15193.75		
14556.25	15196.25		
14558.75	15198.75		
14561.25	15201.25		
14563.75	15203.75		
14566.25	15206.25		
14568.75	15208.75		
14571.25	15211.25		
14573.75	15213.75		
14576.25	15216.25		
14578.75	15218.75		
14581.25	15221.25		
14583.75	15223.75		
14586.25	15226.25		
14588.75	15228.75		
14591.25	15231.25		
14593.75	15233.75		
14596.25	15236.25		
14598.75	15238.75		
14601.25	15241.25		
14603.75	15243.75		
14606.25	15246.25		
14608.75	15248.75		
14611.25	15251.25		
14613.75	15253.75		
14616.25	15256.25		
14618.75	15258.75		
14621.25	15261.25		
14623.75	15263.75		
1/626.25	15266.25		

Channels in the Bands 14500.0-14714.5 MHz and 15136.5-15350.0 MHz			
14500.0-14714.5 MHz	15136.5-15350.0 MHz		
14628.75	15268.75		
14631.25	15271.25		
14633.75	15273.75		
14636.25	15276.25		
14638.75	15278.75		
14641.25	15281.25		
14643.75	15283.75		
14646.25	15286.25		
14648.75	15288.75		
14651.25	15291.25		
14653.75	15293.75		
14656.25	15296.25		
14658.75	15298.75		
14661.25	15301.25		
14663.75	15303.75		
14666.25	15306.25		
14668.75	15308.75		
14671.25	15311.25		
14673.75	15313.75		
14676.25	15316.25		
14678.75 15318.75			
14681.25	15321.25		
14683.75	15323.75		
14686.25	15326.25		
14688.75	15328.75		
14691.25	15331.25		
14693.75	15333.75		
14696.25	15336.25		
14698.75	15338.75		
14701.25	15341.25		
14703.75	15343.75		
14706.25	15346.25		
*14708.75	*15348.75		
* These channels cannot be used for bandwidths greater than 2.5 MHz. Total number of channels available168.			

Table 1: Center Frequencies (MHz) of 2.5 MHz

4.3.13 Channeling Plan for Assignments in the Maritime Mobile Service

For digital maritime mobile systems operating before 1 January 2017, Appendix 17, Annex 2 of the ITU Radio Regulations may be used in accordance with footnote w. After this date, all frequency assignments must conform to Appendix 17, with priority for maritime mobile data transmission systems.

4.3.14 Channeling Plan for Assignments in the Fixed Service in the Bands 932.4-935 MHz and 941.4-944 MHz

This plan is a guide for identifying the center frequencies of those paired frequencies that normally are used for assignments with a necessary bandwidth that can be accommodated within 12.5, 25, 50, 100 and 200 kHz. Transportable Operations are not permitted in the point-to-point bands 932.5-935.0 and 941.5-944.0 MHz. To permit flexibility, applicants for either point-to-point or point-to-multipoint channels will be permitted to combine channels upon a showing that there is a need and sufficient frequencies are available to permit this. Applicants may split channels if they choose to do so. The frequencies listed in this plan are shared with non-federal users, and

applications for assignment from federal users are subject to coordination with non-federal users prior to NTIA approval.

CONDITIONS AND LIMITATIONS

- 1. Point-to-Multipoint Assignments: Table 1 contains a list of five pairs of frequencies that are designated for use only in fixed point-to-multipoint assignments operating with a necessary bandwidth of 12.5 kHz or less.
- a. For paired frequency operations the 941.4-941.5 MHz frequencies will be used to transmit to the multipoint receiving stations, and the 932.4-932.5 MHz frequencies will be used for reverse link communications.
- b. Unpaired, single frequency, one-way point-to-multipoint operations are permitted, using either of the paired frequencies. However, when the multipoint receiving stations are located less than 48 kilometers (30 miles) from the transmitting station, frequencies from the 932-932.5 MHz band must be used.
- c. Point-to-point use of the 932.4-932.5 MHz frequencies will be permitted but only when the transmission is relayed by a station transmitting in the 941.4-941.5 MHz band.
- d. Frequencies will be used so as to facilitate communications on an interference-free basis in each operational/service area. In order to facilitate maximum reuse of frequencies, stations separated by 113 kilometers (70 miles) or more, and operating on the same frequency (co-channel), will be considered as interference free (see also Section 8.2.16). However, at distances of less than 113 km, reuse of a frequency (co-channel) will be permitted only upon providing evidence that the operation will not cause harmful interference to existing users.
 - e. Equivalent power and antenna-height restrictions:

Antenna Height in Meters	Maximum Effective Radiated Power		
	In Watts	In dBm	
152.5 and below	1,000	60	
Above 152.5 up to 182	630	58	
Above 182 up to 213	500	57	
Above 213 up to 244	400	56	
Above 244 up to 274	315	55	
Above 274 up to 305	250	54	
Above 305	200	53	

2. Point-to-Point Assignments: Table 2 contains a list of thirty pairs of frequencies that are designated for two-way use in fixed point-to-point operations with a necessary bandwidth of 200 kHz or less. Frequencies shall be selected in pairs. However, unpaired frequency use, or single frequency one-way use, will be permitted, but only upon showing that spectrum is not available in other bands and that paired use will not be adversely affected.

EXCEPTIONS

Exceptions to the above conditions and limitations will be considered by the FAS on a case-by-case basis.

Table 1: Paired Frequencies for Point-to-Multipoint Assignments (12.5 kHz Bandwidth)		
MHz	MHz	
932.44375	941.44375	
932.45625	941.45625	
932.46875	941.46875	
932.48125	941.48125	
932.49375	941.49375	

Table 2: Paired Frequencies for Point-to-Point Assignments							
25 kHz Bandwidth Pairs		50 kHz Bandwidth Pairs		100 kHz Bandwidth Pairs		200 kHz Bandwidth Pairs	
MHz	MHz	MHz	MHz	MHz	MHz	MHz	MHz
932.5125	941.5125	932.7000	941.7000	932.8250	941.8250	933.1750	942.1750
932.5375	941.5375	932.7500	941.7500	932.9250	941.9250	933.3750	942.3750
932.5625	941.5625	934.8000	943.8000	933.0250	942.0250	933.5750	942.5750
932.5875	941.5875			934.5250	943.5250	933.7750	942.7750
932.6125	941.6125			934.6250	943.6250	933.9750	942.9750
932.6375	941.6375			934.7250	943.7250	934.1750	943.1750
932.6625	941.6625					934.3750	943.3750
934.8375	943.8375				<u>-</u>		
934.8625	943.8625						
934.8875	943.8875						
934.9125	943.9125						
934.9375	943.9375						
934.9625	943.9625						
934.9875	943.9875						

4.3.15 Channeling Plan for Land Mobile Assignments in the Band 220-222 MHz

- 1. The following channeling plan is composed of 200 frequency pairs for shared federal/non-federal land-mobile operations with necessary bandwidths less than or equal to 4 kHz. Of these 200 channel pairs, 60 pairs are for nationwide use and 140 pairs are for shared local use. Of the 60 nationwide channel pairs, 10 are for exclusive federal use and 50 are for exclusive non-federal use. Of the 140 shared local-use channel pairs, 100 are available for trunked operations or other operations of equivalent or greater efficiency, 20 are set aside for data only operations until March 31, 2000, 10 are available for public safety/mutual aid, and the remaining 10 channel pairs have no restrictions on use
- 2. The following table indicates the channel designations of frequencies (channel number, base station frequency and function) available for assignment under the following conditions:
- a. Frequencies shall be assigned in pairs, with base station frequencies taken from the 220-221 MHz band, corresponding mobile frequencies being 1 MHz higher, taken from the 221-222 MHz band.
 - b. Only the lower half of the frequency pairs is listed in the table.

Table of 220-222 MHz Channel Designations

(Channel Number, Base Frequency in MHz and Function)

	Trunked Systems (See next paragraph for Trunked Channel Groups)				
Ch. #	Base Frequency (in MHz)	Ch. #	Base Frequency (in MHz)		
1	220.0025	11	.0525		
2	.0075	12	.0575		
3	.0125	13	.0625		
4	.0175	14	.0675		
5	.0225	15	.0725		
6	.0275	16	.0775		
7	.0325	17	.0825		
8	.0375	18	.0875		

9	.0425	19	.0925
10	.0475	20	.0975

	Non-Federal Nationwide System				
Ch. #	Base Frequency (in MHz)	Ch. #	Base Frequency (in MHz)		
21	220.1025	26	220.1275		
22	.1075	27	.1325		
23	.1125	28	.1375		
24	.1175	29	.1425		
25	.1225	30	.1475		

	Trunked Systems (See next paragraph for Trunked Channel Groups)				
Ch. #	Base Frequency (in MHz)	Ch. #	Base Frequency (in MHz)		
31	220.1525	41	220.2025		
32	.1575	42	.2075		
33	.1625	43	.2125		
34	.1675	44	.2175		
35	.1725	45	.2225		
36	.1775	46	.2275		
37	.1825	47	.2325		
38	.1875	48	.2375		
39	.1925	49	.2425		
40	.1975	50	.2475		

	Non-Federal Nationwide Systems				
Ch. #	Base Frequency (in MHz)	Ch. #	Base Frequency (in MHz)		
51	220.2525	56	.2775		
52	.2575	57	.2825		
53	.2625	58	.2875		
54	.2675	59	.2925		
55	.2725	60	.2975		

	Trunked Systems				
Ch. #	Base Frequency (in MHz)	Ch. #	Base Frequency (in MHz)		
61	220.3025	71	.3525		
62	.3075	72	.3575		
63	.3125	75	.3625		
64	.3175	74	.3675		
65	.3225	75	.3725		
66	.3275	76	.3775		
67	.3325	77	.3825		
68	.3375	78	.3875		
69	.3425	79	.3925		
70	.3475	80	.3975		

	Non-Federal Nationwide Systems						
Ch. #	Ch. # Base Frequency (in MHz) Ch. # Base Frequency (in M						
81	220.4025	86	.4275				
82	.4075	87	.4325				
83	.4125	88	.4375				
84	.4175	89	.4425				
85	.4225	90	.4475				

	Trunked Systems				
Ch. #	Base Frequency (in MHz)	Ch. #	Base Frequency (in MHz)		
91	220.4525	101	.5025		
92	.4575	102	.5075		
93	.4625	103	.5125		
94	.4675	104	.5175		
95	.4725	105	.5225		
96	.4775	106 .5275			
97	.4825	107	.5325		
98	.4875	108	.5375		
99	.4925	109	.5425		
100	.4975	110	.5475		

	Federal Nationwide Systems				
Ch. #	Base Frequency (in MHz)	Ch. #	Base Frequency (in MHz)		
111	220.5525	116	220.5775		
112	.5575	117	.5825		
113	.5625	118	.5875		
114	.5675	119	.5925		
115	.5725	120	.5975		

	Trunked Systems				
Ch. #	Base Frequency (in MHz)	Ch. #	Base Frequency (in MHz)		
121	220.6025	131	220.6525		
122	.6075	132	.6575		
123	.6125	133	.6625		
124	.6175	134	.6675		
125	.6225	135	.6725		
126	.6275	136	.6775		
127	.6325	137	.6825		
128	.6375	138	.6875		
129	.6425	139	.6925		
130	.6475	140	.6975		

	Non-Federal Nationwide Systems				
Ch. #	Base Frequency (in MHz)	Ch. #	Base Frequency (in MHz)		
141	220.7025	151	.7525		
142	.7075	152	.7575		
143	.7125	153	.7625		
144	.7175	154	.7675		
145	.7225	155	.7725		
146	.7275	156	.7775		
147	.7325	157	.7825		
148	.7375	158	.7875		
149	.7425	159	.7925		
150	.7475	160	.7975		

Public Safety/Mutual Air Operations						
Ch. #	Ch. # Base Frequency (in MHz) Ch. # Base Frequency (in MHz)					
161	220.8025	166	220.8275			
162	.8075	167	.8325			

163	.8125	168	.8375
164	.8175	169	.8425
165	.8225	170	.8475

	Available for any use				
Ch. #	Base Frequency (in MHz)	Ch. #	Base Frequency (in MHz)		
171	220.8525	176	220.8775		
172	.8575	177	.8825		
173	.8625	178	.8875		
174	.8675	179	.8925		
175	.8725	180	.8975		

	Data Operations (See Note *)				
Ch. #	Base Frequency (in MHz)	Ch. #	Base Frequency (in MHz)		
181	220.9025	191	220.9525		
182	.9075	192	.9575		
183	.9125	193	.9625		
184	.9175	194	.9675		
185	.9225	195	.9725		
186	.9275	.9275 196 .9			
187	.9325	197	.9825		
188	.9375	198	.9875		
189	.9425	199	.9925		
190	.9475	200	.9975		

Note: Channels 181-185 and 196-200 are indefinitely reserved until further FCC action and are not currently available for assignment or use.

Trunked Channel Groups

The channel groups listed in the following table are available to both federal and non-federal applicants for trunked operations.

Table - Trunked Channel Groups					
Group #	Channel #	Group #	Channel #		
1	1-31-61-91-121	11	11-41-71-101-131		
2	2-32-62-92-122	12	12-42-72-102-132		
3	3-33-63-93-123	14	14-44-74-104-134		
4	4-34-64-94-124	15	15-45-75-105-135		
5	5-35-65-95-125	16	16-46-76-106-136		
6	6-36-66-96-126	11	11-41-71-101-131		
7	7-37-67-97-127	17	17-47-77-107-137		
8	8-38-68-98-128	18	18-48-78-108-138		
9	9-39-69-99-129	19	19-49-79-109-139		
10	10-40-70-100-130	20	20-50-80-110-140		

4.3.16 Plans for Federal Interoperability Channels for Interagency Law Enforcement and Incident Response Operations in the Bands 162-174 MHz and 406.1-420 MHz

CONDITIONS FOR USE

1. The plans shown in Tables 1 and 2 show frequencies available for assignment to all federal agencies to satisfy law enforcement, public safety, emergency response, and disaster response interoperability requirements. These frequencies will be referred to hereinafter as "Federal Interoperability Channels".

- 2. The Federal Interoperability Channels are available for use among federal agencies and between federal agencies and non-federal entities with which federal agencies have a requirement to operate.
- 3. The channels are available to federal agencies on a shared basis and will not be authorized for the exclusive use of any one federal agency.
- 4. The channels are available to non-federal entities to enable joint federal/non-federal operations for law enforcement, public safety, emergency response and disaster response, subject to the condition that harmful interference will not be caused to federal stations.
- 5. Non-federal use will be coordinated with the FCC through the Statewide Interoperability Coordinator (SWIC) or a state appointed official. The FCC will grant authority to program and use the Federal Interoperability Channels through a signed agreement between the SWIC or state appointed official and a federal user with a valid GMF assignment.
- 6. These channels are restricted to mobile (including portable) interoperability communications and are not authorized for routine or administrative uses.
- 7. These channels are authorized to operate mobile (including portable) to perform testing, training and exercises of interoperable communications, subject to the existing geographic restrictions maintained by NTIA.
- 8. Extended operations and congestion may lead to frequency conflicts. Coordination with NTIA is required so that interference can be avoided.
 - 9. Only narrowband emissions are authorized on the Federal Interoperability Channels.
- 10. Federal agencies having a law enforcement, public safety, emergency response or disaster response requirement will ensure that their agency is added to the (*JNT) circuit remarks field in the Government Master File (GMF).
- 11. All federal law enforcement, public safety, emergency response, and disaster response agencies are required to have the Federal Interoperability Channels programmed into one or more zones/banks/channel groups of their mobile (including portable) radios.
- 12. Exceptions to the above conditions of use will be considered by the Interdepartment Radio Advisory Committee (IRAC)/Frequency Assignment Subcommittee (FAS) on a case-by-case basis.

LAW ENFORCEMENT PLANS

- 1. Frequencies 167.0875 MHz and 414.0375 MHz are designated as National Calling Channels for initial contact and will be identified in the radio as indicated in Table 1.
 - 2. Initial contact communications will be established using analog FM emission (11KF3E).
- 3. The interoperability channels will be identified in mobile and portable radios as follows with Continuous Tone-Controlled Squelch Systems (CTCSS) frequency 167.9 Hz and/or Network Access Code (NAC) \$68F:

	Table 1					
	LE VHF PLAN			LE UHF PLAN		
Identifier	Mobile Transmit (MHz)	Mobile Receive (MHz)	Identifier	Mobile Transmit (MHz)	Mobile Receive (MHz)	
LEA	167.0875 (Simplex)	167.0875	LEB	414.0375 (Simplex)	414.0375	
LE1	162.0875	167.0875	LE10	418.9875	409.9875	
LE2	162.2625	167.2500	LE11	419.1875	410.1875	
LE3	162.8375	167.7500	LE12	419.6125	410.6125	
LE4	163.2875	168.1125	LE13	414.0625 (Simplex)	414.0625	
LE5	163.4250	168.4625	LE14	414.3125 (Simplex)	414.3125	
LE6	167.2500 (Simplex)	167.2500	LE15	414.3375 (Simplex)	414.3375	
LE7	167.7500 (Simplex)	167.7500	LE16	409.9875 (Simplex)	409.9875	
LE8	168. 1125 (Simplex)	168.1125	LE17	410. 1875 (Simplex)	410.1875	
LE9	168.4625 (Simplex)	168.4625	LE18	410.6125 (Simplex)	410.6125	

INCIDENT RESPONSE PLANS

1. Frequencies 169.5375 MHz, paired with 164.7125 MHz, and 410.2375 MHz, paired with 419.2375 MHz, are

designated as the calling channels for initial contact and will be identified in the radio as indicated in Table 2.

- 2. Initial contact will be established using analog FM emission (11KF3E).
- 3. To ensure access by stations from outside the normal area of operation, CTCSS will not be used on the calling channels.
 - 4. The interoperability channels will be identified in mobile and portable radios as follows:

Table 2							
	IR VHF PLAN				IR UHI	FPLAN	
Identifier	Mobile Transmit (MHz)	Mobile Receive (MHz)	CTCSS	Identifier	Mobile Transmit (MHz)	Mobile Receive (MHz)	CTCSS
NC 1 Calling	164.7125	169.5375	None	NC 2 Calling	419.2375	410.2375	None
IR1	165.2500	170.0125	As required	IR10	419.4375	410.4375	As required
IR2	165.9625	170.4125	As required	IR11	419.6375	410.6375	As required
IR3	166.5750	170.6875	As required	IR12	419.8375	410.8375	As required
IR4	167.3250	173.0375	As required	IR13	413.1875 (Simplex)	413.1875	As required
IR5	169.5375 (Simplex)	169.5375	As required	IR14	413.2125 (Simplex)	413.2125	As required
IR6	170.0125 (Simplex)	170.0125	As required	IR15	410.2375 (Simplex)	410.2375	As required
IR7	170.4125 (Simplex)	170.4125	As required	IR16	410.4375 (Simplex)	410.4375	As required
IR8	170.6875 (Simplex)	170.6875	As required	IR17	410.6375 (Simplex)	410.6375	As required
IR9	173.0375 (Simplex)	173.0375	As required	IR18	410.8375 (Simplex)	410.8375	As required

4.3.17 Plan for JTIDS TDMA Waveform Systems

- 1. The Joint Tactical Information Distribution System/Multifunctional Information Distribution System (JTIDS/MIDS) Time Division Multiple Access (TDMA) Waveform is the designation for the tactical data link system used by the military services, which is critical to the "Command and Control" infrastructure of the Department of Defense (DOD). This waveform designation applies to the JTIDS family of terminals (Class 1, Class 2, Class 2M and Class 2H); MIDS Low Volume Terminal (LVT) variants (LVT-1, LVT-2, LVT-3/Fighter Data Link); and future approved systems incorporating the JTIDS/MIDS TDMA Waveform implementation. These TDMA systems provide the DOD with totally Integrated Communications, Navigation and Identification (ICNI) capabilities. The DOD refers to these terminals collectively as "Link 16".
- 2. JTIDS/MIDS TDMA Waveform operation is authorized in the 960-1215 MHz band and in addition, the DOD and the Department of Transportation (DOT) have made agreements to assure spectrum access and to maintain mutual compatibility between Air Traffic Control (ATC) systems and JTIDS/MIDS TDMA Waveform systems within the United States and its possessions (US&P). The following paragraphs are consistent with DOD DOT agreements:
- a. Uncoordinated JTIDS/MIDS TDMA Waveform operations are authorized in the 960-1215 MHz band in accordance with the coordinations outlined in the authorizing NTIA spectrum certification documents.
- b. The DOD shall incorporate engineering features in the JTIDS/MIDS TDMA Waveform equipment in accordance with the NTIA guidance and requirements for JTIDS/MIDS EMC features. The engineering features when implemented shall minimize the possibility for harmful interference between ATC and JTIDS/MIDS TDMA Waveform systems operating in the US&P.
- c. The DOT will support US&P frequency assignments for JTIDS/MIDS TDMA Waveform operations, with the conditions identified in the authorizing NTIA spectrum certification documents and as set forth herein.
- d. The DOD will ensure that by January 1, 2025, all fielded JTIDS/MIDS TDMA Waveform terminals are capable of remapping frequencies. MIDS LVT terminals will be retrofitted with the remapping capability and recertified between January 1, 2012 and December 31, 2022. These retrofits will occur during any scheduled system

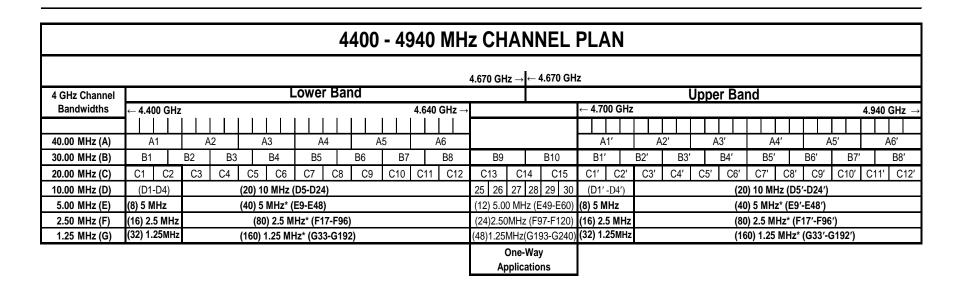
updates/modifications, when the terminals are brought in for maintenance. If necessary, special procedures will be established to ensure that all retrofits are completed no later than January 1, 2025. Any JTIDS/MIDS TDMA Waveform terminal produced after July 1, 2007 other than the MIDS LVT terminals will be capable of remapping. The remapping implementation will be flexible, but there will not be a requirement to remap more that 14 carrier frequencies. The remapping capability will be utilized as necessary to prevent harmful interference with ATC systems that have been approved by a NTIA Stage 4 spectrum certification. Between January 1, 2020 and January 1, 2025, only JTIDS/MIDS TDMA Waveform terminals that are either (i) capable of remapping, or (ii) on the "remap non-compliant terminal list" (see 4.a) will be considered for frequency assignments.

- e. The DOT will ensure that planned and future systems/equipment subject to its jurisdiction that are to be implemented using spectrum not subject to remapping will be designed to satisfy their minimum performance standards in their intended electromagnetic environments. This environment includes JTIDS/MIDS TDMA Waveform systems operating in conformance with the remapping requirement. This will ensure that such new or modified systems shall incorporate features so as to not constrain JTIDS/MIDS TDMA Waveform Terminals operations in accordance with the approved NTIA Spectrum Certification.
- f. Coordination procedures for JTIDS/MIDS TDMA Waveform operations involving all 51 frequencies, operations exceeding approved NTIA spectrum certification conditions and operations involving non-US and new terminals shall be cooperatively developed by DOD and DOT.
- 3. The DoD is granted this one-time extension to January 1, 2025 due to budgeting issues and delayed technology development. Any Link 16 terminal not certified with frequency remapping capabilities, by the January 1, 2025 due date, will not transmit within the US&P on training sorties or training events.
- a. Per agreements with coalition partner nations, this mandate will include terminals manufactured outside the United States that may be used within the US&P.
- 4. The DoD will utilize the Joint Capabilities Integration and Development System (JCIDS) as a means to govern and oversee the integration of frequency remapping terminals across the Services. In the event of further budgeting and technology issues, the DoD will make necessary budgetary adjustments to meet the 2025 mandate.
- a. The DoD will compile and submit to IRAC a list of "remap non-compliant terminals" by January 1, 2020. Those terminals will be tracked and the DoD will report to the IRAC and FAA every six (6) months or as needed with the current progress towards compliance with the 2025 mandate.
- 5. Some JTIDS/MIDS TDMA Waveform terminals are not capable of utilizing contention access while operating in Full EMC Protect mode. Since Full EMC Protect mode operation is a key feature to minimize the possibility for harmful interference between ATC NAVAIDS and JTIDS/MIDS TDMA Waveform systems operating in the US&P, those contention non-compliant terminals are only authorized on a limited, case-by-case basis. Except as noted in 5.a, after January 1, 2025, frequency assignments will only be considered for JTIDS/MIDS TDMA Waveform terminals operating in Full EMC Protect Mode.
- a. On a limited, case-by-case basis, DoD will need to use Combat and Exercise mode for special events, such as network enable weapons testing and delivery and/or specific DoD training requirements. DoD and FAA will continue to address such requirements through the use of temporary frequency authorizations, which will include the dates and time periods of the events.

4.3.18 4400-4940 MHz Channel Plan

- 1. This section describes the 4400-4940 MHz Channel Plan for stations operating in the fixed service and provides guidance on its implementation. This channel plan will become effective on August 1, 2009 and all incumbent frequency assignments in the 4400-4940 MHz band and will be grandfathered until the equipment or frequency is changed.
 - 2. Figure 1 provides an overview of the 4400-4940 MHz Channel Plan.

Figure 1: The 4400-4940 MHz Channel Plan



NOTE: Paired channels will be implemented for fixed service assignments using A1 with A1', A2 with A2', etc.

- 3. Applicable Guidance. In implementing the 4400-4940 MHz Channel Plan, the following guidance applies.
- a. This channel plan only applies to fixed and/or transportable fixed assignments. For mobile or airborne assignments, this channel plan should be used to the extent possible.
- b. Incumbent fixed and/or transportable fixed assignments will be grandfathered until the end of the life-cycle of the equipment³ and all replacement equipment will utilize frequencies in accordance with this channel. Other assignments should use this channel plan to the extent possible.
- c. Any request for changes or modifications to "grandfathered" fixed service and/or transportable fixed assignments, except for the frequency, will be governed by existing NTIA procedures. However, if the operating frequency is to be modified, the replacement frequency will be selected in accordance with this channel plan.
 - d. The First Priority Channels will be considered first before the other designated channels.
 - e. The Second Priority Channels will be considered if the First Priority Channels are not available.
- f. The wide-band Third Priority Channels (i.e., A1/A1'; B1/B1'; B9 and B10; C13, C14, and C15) will be considered only if their respective First and Second Priority Channels are not available.
- g. The narrow-band Third Priority Channels (i.e., E-, F-, and G-Channels) will be considered only if their respective First Priority Channels are not available. The following narrow-band channels: E9/E9' and E10/E10'; F17/E17' through F20/F20'; G33/G33' through G40/G40' will be considered first before the other respective narrow-band channels.
- h. Fixed and/or transportable fixed assignments, may use either channel of a paired-channel if the one-way link First Priority Channels are not available.⁴ or if multiple one-way links assignments are required.
- i. Fixed and/or transportable fixed assignments for which the emission bandwidth exceeds the bandwidth of a channel will use the next available wider channel in the channel plan. For example, an assignment with an emission bandwidth of 24 MHz will use a 30 MHz channel (e.g., Channel B6 centered at 4565 MHz and see also Channel D17 in Table 4).
- j. Fixed and/or transportable fixed assignments for which the emission bandwidth exceeds 40 MHz may use concatenated channels⁵ commensurate with the emission bandwidth. However, the center frequency of the concatenated channels should be one of the center frequencies listed in the channel plan. For example, an assignments with a emission bandwidth of 60 MHz would require two concatenated 30 MHz channels, such as channels B7 and B8 with the center frequency being 4610 MHz (see Channel C11 in Table 3).
 - 4. The following tables list the center frequencies for narrowband, wideband and single or unpaired channels.
- a. Tables 1 through 4 show the center frequencies of the wide-band paired channels (*i.e.*, *Channels A-40 MHz*, *B-30 MHz*, *C-20 MHz*, *and D-10 MHz*) in the 4400-4940 MHz Channel Plan and their respective channel status.

CENTER FREQUENCIES FOR THE WIDE-BAND PAIRED CHANNELS

Table 1: The Center Frequencies for the 40 MHz Wide-Band Paired Channels (A-Channels)

	Table 1	
Channel	Channel	Channel
(Frequency in MHz)	(Frequency in MHz)	(Frequency in MHz)
	First Priority Channels	
A2/A2' (4460/4760)	A3/A3′ (4500/4800)	A4/A4' (4540/4840)
	Second Priority Channels	
A5/A5' (4580/4880)	A6/A6' (4620/4920)	
	Third Priority Channels	
A1/A1′ (4420/4720)		

³ Transportable fixed assignments, include assignments employing one-way link applications; such as video target scoring, air-to-ground video downlink, ground-to-ground video and/or voice transmissions, etc.

_

^{4.} Currently, land mobile radio assignments are not deployed in the 4400-4940 MHz band. In such time that land mobile radio assignments will be deployed in the band, the base stations will transmit at channels from the upper portion of the channel plan (*i.e.*, 4670-4940 MHz band segment) and mobile units will transmit from the lower portion of the channel plan (*i.e.*, 4400-4670 MHz band segment).

^{5.} The term "concatenated channels" means any two or more adjacent channels in the 4400-4940 MHz band joined together for the purpose of accommodating a assignment having an emission bandwidth that exceeds the widest channel bandwidth in the channel plan.

Table 2: The Center Frequencies for the 30 MHz Wide-Band Paired Channels (B-Channels)

	Table 2			
Channel (Frequency in MHz)	Channel (Frequency in MHz)	Channel (Frequency in MHz)		
	First Priority Channels			
B6/ B6′ (4565/4865)	B7/B7′ (4595/4895)	B8/B8′ (4625/4925)		
	Second Priority Channels			
B2/B2' (4445/4745)	B4/B4′ (4505/4805)	B5/B5′ (4535/4835)		
B3/B3′ (4475/4775)				
Third Priority Channels				
B1/B1′ (4415/4715)				

Table 3: The Center Frequencies for the 20 MHz Wide-Band Paired Channels (C-Channels)

	Table 3	
Channel (Frequency in MHz)	Channel (Frequency in MHz)	Channel (Frequency in MHz)
	First Priority Channels	
C1/C1′ (4410/4710)	C2/C2' (4430/4730)	
	Second Priority Channels	
C3/C3′ (4450/4750)	C7/C7' (4530/4830)	C10/C10' (4590/4890)
C4/C4' (4470/4770)	C8/C8' (4550/4850)	C11/C11' (4610/4910)
C5/C5′ (4490/4790)	C9/C9' (4570/4870)	C12/C12' (4630/4930)
C6/C6' (4510/4810)		

Table 4: The Center Frequencies for the 10 MHz Wide-Band Paired Channels (D-Channels)

	Table 4			
Channel	Channel	Channel		
(Frequency in MHz)	(Frequency in MHz)	(Frequency in MHz)		
	First Priority Channels			
D1/D1′ (4405/4705)	D3/D3′ (4425/4725)	D4/D4' (4435/4735)		
D2/D2′ (4415/4715)				
	Second Priority Channels			
D5/D5′ (4445/4745)	D12/D12' (4515/4815)	D19/D19' (4585/4885)		
D6/D6' (4455/4755)	D13/D13' (4525/4825)	D20/D20' (4595/4895)		
D7/D7' (4465/4765)	D14/D14' (4535/4835)	D21D21' (4605/4905)		
D8/D8′ (4475/4775)	D15/D15' (4545/4845)	D22/D22' (4615/4915)		
D9/D9' (4485/4785)	D16/D16' (4555/4855)	D23/D23' (4625/4925)		
D10/D10' (4495/4795)	D17/D17' (4565/4865)	D24/D24' (4635/4935)		
D11/D11' (4505/4805)	D18/D18' (4575/4875)			

b. Tables 5 through 7 show the center frequencies of the narrow-band paired channels (i.e., Channels E-5 MHz, F-2.5 MHz, and G-1.5 MHz) in the 4400-4940 MHz Channel Plan and their respective channel status.

CENTER FREQUENCIES FOR THE NARROW-BAND PAIRED CHANNELS

Table 5: The Center Frequencies for the 5 MHz Narrow-Band Paired Channels (E-Channels)⁶

Table 5				
Channel	Channel	Channel		
(Frequency in MHz)	(Frequency in MHz)	(Frequency in MHz)		
	First Priority Channels			
E1/E1' (4402.5/4702.5)	E4/E4' (4417.5/4717.5)	E7/E7' (4432.5/4732.5)		
E2/E2' (4407.5/4707.5)	E5/E5' (4422.5/4722.5	E8/E8' (4437.5/4737.5		
E3/E3' (4412.5/4712.5	E6/E6' (4427.5/4727.5			
	Third Priority Channels			
E9/E9' (4442.5/4742.5)	E23/E23' (4512.5/4812.5)	E37/E37' (4582.5/4882.5)		
E10/E10' (4447.5/4747.5)	E24/E24' (4517.5/4817.5)	E38/E38' (4587.5/4887.5)		
E11/E11' (4452.5/4752.5)	E25/E25' (4522.5/4822.5)	E39/E39' (4592.5/4892.5)		
E12/E12' (4457.5/4757.5)	E26/E26' (4527.5/4827.5)	E40/E40' (4597.5/4897.5)		
E13/E13' (4462.5/4762.5)	E27/E27' (4532.5/4832.5)	E41/E41' (4602.5/4902.5)		
E14/E14' (4467.5/4767.5)	E28/E28' (4537.5/4837.5)	E42/E42' (4607.5/4907.5)		
E15/E15' (4472.5/4772.5)	E29/E29' (4542.5/4842.5)	E43/E43' (4612.5/4912.5)		
E16/E16' (4477.5/4777.5)	E30/E30' (4547.5/4847.5)	E44/E44' (4617.5/4917.5)		
E17/E17' (4482.5/4782.5)	E31/E31' (4552.5/4852.5)	E45/E45' (4622.5/4922.5)		
E18/E18' (4487.5/4787.5)	E32/E32' (4557.5/4857.5)	E46/E46' (4627.5/4927.5)		
E19/E19' (4492.5/4792.5)	E33/E33' (4562.5/4862.5)	E47/E47' (4632.5/4932.5)		
E20/E20' (4497.5/4797.5)	E34/E34' (4567.5/4867.5)	E48/E48' (4637.5/4937.5)		
E21/E21' (4502.5/4802.5)	E35/E35' (4572.5/4872.5)			
E22/E22' (4507.5/4807.5)	E36/E36' (4577.5/4877.5)			

Table 6: The Center Frequencies for the 2.5 MHz Narrow-Band Paired Channels (F-Channels)⁷

Table 6			
Channel	Channel	Channel	
(Frequency in MHz)	(Frequency in MHz)	(Frequency in MHz)	
	First Priority Channels		
F1/F1' (4401.25/4701.25)	F7/F7' (4416.25/4716.25)	F12/F12' (4428.75/4728.75)	
F2/F2' (4403.75/4703.75)	F8/F8' (4418.75/4718.25)	F13/F13' (4413.25/4731.25)	
F3/F3' (4406.25/4706.25	F9/F9' (4421.25/4721.25)	F14/F14' (4433.75/4733.75)	
F4/F4' (4408.75/4708.25)	F10/F10' (4423.75/4723.25)	F15/F15' (4436.25/4736.25)	
F5/E5' (4411.25/4711.25)	F11/F11' (4426.25/4726.25)	F16/F16' (4438.75/4738.75)	
F6/F6' (4413.75/4713.25)			
	Third Priority Channels		
F17/F17' (4441.25/4741.25)	F44/F44′(4508.75/4808.75)	F71/F71' (4576.25/4876.25)	
F18/F18' (4443.75/4743.75)	F45/F45' (4511.25/4811.25)	F72/F72' (4578.75/4878.75)	
F19/F19' (4446.25/4746.25)	F46/F46' (4513.75/4813.75)	F73/F73' (4581.25/4881.25)	
F20/F20' (4448.75/4748.75)	F47/F47' (4516.25/4816.25)	F74/F74' (4583.75/4883.75)	
F21/F21' (4451.25/4751.25)	F48/F48' (4518.75/4818.75)	F75/F75' (4586.25/4886.25)	
F22/F22' (4453.75/4753.75)	F49/F49' (4521.25/4821.25)	F76/F76' (4588.75/4888.75)	
F23/F23' (4456.25/4756.25)	F50/F50' (4523.75/4823.75)	F77/F77' (4591.25/4891.25)	
F24/F24' (4458.75/4758.75)	F51/F51' (4526.25/4826.25)	F78/F78' (4593.75/4893.75)	
F25/F25' (4461.25/4761.25)	F52/F52' (4528.75/4828.75)	F79/F79' (4596.25/4896.25)	
F26/F26' (4463.75/4763.75)	F53/F53' (4531.25/4831.25)	F80/F80' (4598.75/4898.75)	
F27/F27' (4466.25/4766.25)	F54/F54' (4533.75/4833.75)	F81/F81' (4601.25/4901.25)	
F28/F28' (4468.75/4768.75)	F55/F55' (4536.25/4836.25)	F82/F82' (4603.75/4903.75)	
F29/F29' (4571.25/4771.25)	F56/F56' (4538.75/4838.75)	F83/F83' (4606.25/4906.25)	
F30/F30' (4473.75/4773.75)	F57/F57' (4541.25/4841.25)	F84/F84' (4608.75/4908.75)	

⁶. There are no secondary channels for the E-Channels (5 MHz channels).

⁷. There are no secondary channels for the F-Channels (2.5 MHz channels).

Table 6				
Channel	Channel	Channel		
(Frequency in MHz)	(Frequency in MHz)	(Frequency in MHz)		
F31/F31' (4476.25/4776.25)	F58/F58' (4543.75/4843.75)	F85/F85' (4611.75/4911.75)		
F32/F32' (4478.75/4778.75)	F59/F59' (4546.25/4846.25)	F86/F86' (4613.25/4913.25)		
F33/F33' (4481.25/4781.25)	F60/F60' (4548.75/4848.75)	E87/F87' (4616.25/4916.25)		
F34/F34' (4483.75/4783.75)	F61/F61' (4551.25/4851.25)	F88/F88' (4618.75/4918.75)		
F35/F35' (4486.25/4786.25)	F62/F62' (4553.75/4853.75)	F89/F89' (4621.25/4921.25)		
F36/F36' (4488.75/4788.75)	F63/F63' (4556.25/4856.25)	F90/F90' (4623.75/4923.75)		
F37/F37' (4491.25/4791.25)	F64/F64' (4558.75/4858.75)	F91/F91' (4626.25/4926.25)		
F38/F38' (4493.75/4793.75)	F65/F65' (4561.25/4861.25)	F92/F92' (4628.75/4928.75)		
F39/F39' (4496.25/4796.25)	F66/F66' (4563.75/4863.75)	F93/F93' (4631.25/4931.25)		
F40/F40' (4498.75/4798.75)	F67/F67' (4566.25/4866.25)	F94/F94' (4633.75/4933.75)		
F41/F41' (4501.25/4801.25)	F68/F68' (4568.75/4868.75)	F95/F95' (4636.25/4936.25)		
F42/F42' (4503.75/4803.75)	F69/F69' (4571.25/4871.25)	F96/F96' (4638.75/4938.75)		
F43/F43' (4506.25/4806.25)	F70/F70' (4573.75/4873.75)			

Table 7: The Center Frequencies for the 1.25 MHz Narrow-Band Paired Channels (G-Channels)⁸

Table 7			
Channel	Channel	Channel	
(Frequency in MHz)	(Frequency in MHz)	(Frequency in MHz)	
	First Priority Channels		
G1/G1′ (4400.625/4700.625)	G12/G12' (4414.375/4714.375)	G23/G23' (4428.125/4728.125)	
G2/G2' (4401.875/4701.875)	G13/G13' (4415.625/4715.625)	G24/G24' (4429.375/4729.375)	
G3/G3' (4403.125/4703.125)	G14/G14′ (4416.875/4716.875)	G25/G25' (4430.625/4730.625)	
G4/G4' (4404.375/4704.325)	G15/G15' (4418.125/4718.125)	G26/G26' (4431.875/4731.875)	
G5/G5' (4405.625/4705.625)	G16/G16' (4419.375/4719.375)	G27/G27' (4433.125/4733.125)	
G6/G6' (4406.875/4706.825)	G17/G17' (4420.625/4720.625)	G28/G28' (4434.375/4734.375)	
G7/G7' (4408.125/4708.125)	G18/G18' (4421.875/4721.875)	G29/G29' (4435.625/4735.625)	
G8/G8' (4409.375/4708.375)	G19/G19' (4423.125/4721.125)	G30/G30' (4436.875/4736.875)	
G9/G9' (4410.625/4710.625)	G20/G20' (4424.375/4724.375)	G31/G31' (4438.125/4738.125)	
G10/G10′ (4411.875/4711.875)	G21/G21' (4425.625/4725.625)	G32/G32' (4439.375/4789.375)	
G11/G11' (4413.125/4713.125)	G22/G22' (4426.875/4726.875)		
	Third Priority Channels		
G33/G33' (4440.625/4740.625)	G87/G87' (4508.125/4808.125)	G141/G141' (4575.625/4875.625)	
G34/G34′ (4441.875/4741.875)	G88/G88' (4509.375/4809.375)	G142/G142' (4576.875/4876.875)	
G35/G35' (4443.125/4743.125)	G89/G89' (4510.675/4810.675)	G143/G143' (4578.125/4878.125)	
G36/G36' (4444.375/4744.375)	G90/G90' (4511.875/4811.875)	G144/G144' (4579.375/4879.375)	
G37/G37' (4445.625/4745.625)	G91/G91' (4513.125/4813.125)	G145/G145' (4580.625/4880.625)	
G38/G38' (4446.875/4746.875)	G92/G92' (4514.625/4814.625)	G146/G146' (4581.875/4881.875)	
G39/G39' (4448.125/4748.125)	G93/G93' (4515.625/4815.625)	G147/G147' (4583.125/4883.125)	
G40/G40' (4449.375/4748.375)	G94/G94' (4516.875/4816.875)	G148/G148' (4584.375/4884.375)	
G41/G41' (4450.625/4750.625)	G95/G95' (4518.125/4818.125)	G149/G149' (4585.625/4885.625)	
G42/G42' (4451.875/4751.875)	G96/G96' (4519.375/4819.375)	G150/G150' (4586.875/4886.875)	
G43/G43' (4453.125/4753.125)	G97/G97' (4520.625/4820.625)	G151/G151' (4588.125/4888.125)	
G44/G44' (4454.375/4754.375)	G98/G98' (4521.875/4821.875)	G152/G152' (4589.375/4889.375)	
G45/G45' (4455.625/4755.625)	G99/G99' (4523.125/4823.125)	G153/G153' (4590.625/4890.625)	
G46/G46' (4456.875/4756.875)	G100/G100' (4524.375/4824.375)	G154/G154' (4591.875/4891.875)	
G47/G47' (4458.125/4758.125)	G101/G101' (4525.625/4825.625)	G155/G155' (4593.125/4893.125)	
G48/G48' (4459.375/4759.375)	G102/G102' (4526.875/4826.875)	G156/G156' (4594.375/4594.375)	
G49/G49' (4460.625/4760.625)	G103/G103' (4528.125/4828.125)	G157/G157' (4595.625/4895.625)	
G50/G50' (4461.875/4761.875)	G104/G104' (4529.375/4829.375)	G158/G158' (4596.875/4896.875)	
G51/G51' (4463.125/4763.125)	G105/G105' (4530.625/4830.625)	G159/G159' (4598.125/4898.125)	

 $^{^{8}.\,}$ There are no secondary channels for the G-Channels (1.25 MHz channels).

Table 7				
Channel	Channel	Channel		
(Frequency in MHz)	(Frequency in MHz)	(Frequency in MHz)		
G52/G52' (4464.375/4764.375)	G106/G106' (4531.875/4831.875)	G160/G160' (4599.375/4899.375)		
G53/G53' (4465.625/4765.625)	G107/G107' (4533.125/4833.125)	G161/G161' (4600.625/4900.625)		
G54/G54' (4466.875/4766.875)	G108/G108' (4534.375/4834.375)	G162/G162' (4601.875/4901.875)		
G55/G55' (4468.125/4768.125)	G109/G109' (4535.625/4835.625)	G163/G163' (4603.125/4903.125)		
G57/G57' (4470.625/4770.625)	G110/G110' (4536.875/4836.875)	G164/G164' (4604.375/4904.375)		
G58/G58′ (4471.875/4771.875)	G111/G111' (4538.125/4838.125)	G165/G165' (4605.625/4905.625)		
G59/G59' (4473.125/4773.125)	G112/G112' (4539.375/4889.375)	G166/G166' (4606.875/4906.875)		
G60/G60' (4474.375/4774.375)	G113/G113' (4540.625/4840.625)	G167/G167' (4608.125/4908.125)		
G61/G61' (4475.625/4775.625)	G114/G114' (4541.875/4841.875)	G168/G168' (4609.375/4909.375)		
G62/G62' (4476.875/4776.875)	G115/G115' (4543.125/4843.125)	G169/G169' (4610.625/4910.625)		
G63/G63' (4478.125/4778.125)	G116/G116' (4544.375/4844.375)	G170/G170' (4611.875/4911.875)		
G64/G64' (4479.375/4779.375)	G117/G117' (4545.625/4845.625)	G171/G171' (4613.125/4913.125)		
G65/G65' (4480.625/4780.625)	G118/G118' (4546.875/4846.875)	G172/G172' (4614.375/4914.375)		
G66/G66' (4481.875/4781.875)	G119/G119' (4548.125/4848.125)	G173/G173' (4615.625/4915.625)		
G67/G67' (4483.125/4783.125)	G120/G120' (4549.375/4849.375)	G174/G174' (4616.875/4916.875)		
G56/G56' (4469.375/4768.375)	G121/G121' (4550.625/4850.625)	G175/G175' (4618.125/4918.125)		
G68/G68' (4484.375/4784.375)	G122/G122' (4551.875/4851.875)	G176/G176' (4619.375/4919.375)		
G69/G69' (4485.625/4785.625)	G123/G123' (4553.125/4853.125)	G177/G177' (4620.625/4920.625)		
G70/G70' (4486.875/4786.875)	G124/G124' (4554.375/4854.375)	G178/G178' (4621.875/4921.875)		
G71/G71' (4488.125/4788.125)	G125/G125' (4555.625/4855.625)	G179/G179' (4623.125/4923.125)		
G72/G72' (4489.375/4789.375)	G126/G126' (4556.875/4856.875)	G180/G180' (4624.375/4924.375)		
G73/G73' (4490.625/4790.625)	G127/G127' (4858.125/4858.125)	G181/G181' (4625.625/4925.625)		
G74/G74′ (4491.875/4791.875)	G128/G128' (4559.375/4559.375)	G182/G182' (4626.875/4926.875)		
G75/G75' (4493.125/4793.125)	G129/G129' (4560.625/4860.625)	G183/G183' (4628.125/4928.125)		
G76/G76' (4494.375/4794.375)	G130/G130' (4561.875/4861.875)	G184/G184' (4629.375/4929.375)		
G77/G77' (4495.625/4795.625)	G131/G131' (4563.125/4863.125)	G185/G185' (4630.625/4930.625)		
G78/G78' (4496.875/4796.875)	G132/G132' (4564.375/4864.375)	G186/G186' (4631.875/4931.875)		
G79/G79' (4498.125/4798.125)	G133/G133' (4565.625/4865.625)	G187/G187' (4633.125/4933.125)		
G80/G80' (4499.375/4799.375)	G134/G134' (4566.875/4866.875)	G188/G188' (4634.375/4934.375)		
G81/G81' (4500.625/4800.625)	G135/G135' (4568.125/4868.125)	G189/G189' (4635.625/4935.625)		
G82/G82' (4501.875/4801.875)	G136/G136' (4569.375/4869.375)	G190/G190' (4636.875/4936.875)		
G83/G83' (4503.125/4803.125)	G137/G137' (4570.625/4870.625)	G191/G191' (4638.125/4938.125)		
G84/G84' (4504.375/4804.375)	G138/G138' (4571.875/4871.825)	G192/G192' (4639.375/4939.375)		
G85/G85' (4505.625/4805.625)	G139/G139' (4573.125/4873.125)			
G86/G86' (4506.875/4806.875)	G140/G140' (4574.375/4874.375)			

c. Table 8 shows the center frequencies of the unpaired or single channels in the 4400-4940 MHz Channel Plan and their respective channel status.

CENTER FREQUENCIES OF THE UNPAIRED OR SINGLE CHANNELS

Table 8: The Center Frequencies for the Unpaired or Single Channels in the 4400-4940 MHz Channel Plan

Table 8					
Channel	Channel	Channel			
(Frequency in MHz)	(Frequency in MHz)	(Frequency in MHz)			
30 MI	Iz Channels (Third Priority B-Char	inels)			
B9 (4655)	B10 (4685)				
20 MH	20 MHz Channels (Third Priority C-Channels)				
C13 (4650)	C14 (4670)	C15 (4690)			
10 MI	Hz Channels (First Priority D-Chan	nels)			
D25 (4645)	D27 (4665)	D29 (4685)			
D26 (4655)	D28 (4675)	D30 (4695)			
5 MHz Channels (First Priority E-Channels)					
E49 (4642.5)	E53 (4662.5)	E57 (4682.5)			

	Table 8				
Channel	Channel	Channel			
(Frequency in MHz)	(Frequency in MHz)	(Frequency in MHz)			
E50 (4647.5)	E54(4667.5)	E58 (4687.5)			
E51 (4652.5)	E55 (4672.5)	E59 (4692.5)			
E52 (4657.5)	E56 (4677.5)	E60 (4697.5)			
2.5 N	MHz Channels (First Priority F-Chan	nnels)			
F97 (4641.25)	F105 (4661.25)	F113 (4681.25)			
F98 (4643.75)	F106 (4663.75)	F114 (4683.75)			
F99 (4646.25)	F107 (4666.25)	F115 (4686.25)			
F100 (4648.75)	F108 (4668.75)	F116 (4688.75)			
F101 (4651.25)	F109(4671.25)	F117 (4691.25)			
F102 (4653.75)	F110 (4673.75)	F118 (4693.75)			
F103 (4656.25)	F111 (4676.25)	F119 (4696.25)			
F104 (4658.75)	F112 (4678.75)	F120 (4698.75)			
1.25 N	MHz Channels (First Priority G-Cha	nnels)			
G193 (4640.625)	G209 (4660.625)	G225 (4680.625)			
G194 (4641.875)	G210 (4661.875)	G226 (4681.875)			
G195 (4643.125)	G211 (4663.125)	G227 (4683.125)			
G196 (4644.375)	G212 (4664.375)	G228 (4684.375)			
G197 (4645.625)	G213 (4665.625)	G229 (4685.625)			
G198 (4646.875)	G214 (4666.875)	G230 (4686.875)			
G199 (4648.125)	G215 (4668.125)	G231 (4688.125)			
G200 (4649.375)	G216 (4669.375)	G232 (4689.375)			
G201 (4650.625)	G217 (4670.625)	G233 (4690.625)			
G202 (4651.875)	G218 (4671.875)	G234 (4691.875)			
G203 (4653.125)	G219 (4673.125)	G235 (4693.125)			
G204 (4654.375)	G220 (4674.375)	G236 (4694.375)			
G205 (4655.625)	G221 (4675.625)	G237 (4695.625)			
G206 (4656.875)	G222 (4676.875)	G238 (4696.875)			
G207 (4658.125)	G223 (4678.125)	G239 (4698.125)			
G208 (4659.375)	G224 (4679.375)	G240 (4699.375)			

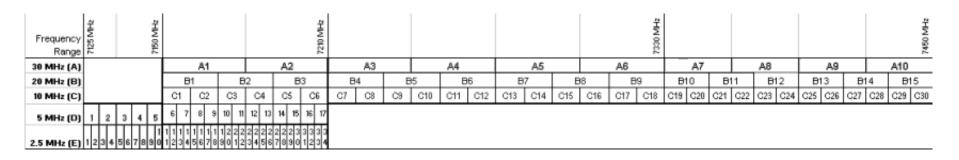
4.3.19 7125-8500 MHz Channel Plan

- 1. This section describes the 7125-8500 MHz Channel Plan for stations operating in the fixed service and provides guidance on its implementation. This plan will become effective December 1, 2009 and all incumbent frequency assignments in the 7125-8500 MHz band will be grandfathered until the equipment or frequency is changed.⁹
- 2. Figure 1 and 2 provide an overview of the 7125-8500 MHz Channel Plan. The plan consists of the 7125-7750 MHz (7GHz) Channel Plan (Figure 1) and the 7750-8500 MHz (8GHz) Channel Plan (Figure 2).

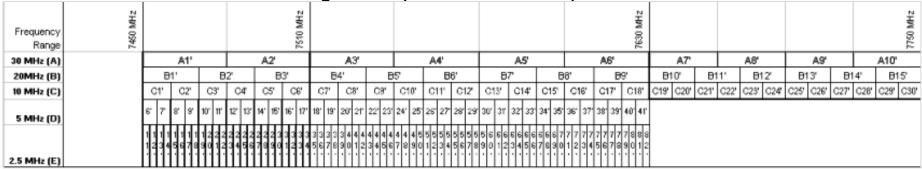
⁹ Any system currently in the Government Master File or on the Frequency Assignment Subcommittee agenda before December 1, 2009 will be "grandfathered".

Figure 1: 7 GHz Channel Plan

LOW BAND (7 GHz Channel Plan)



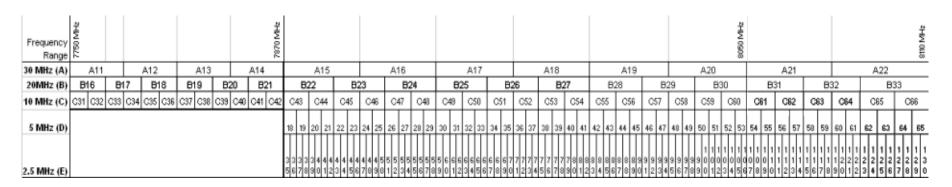
High BAND (7 GHz Channel Plan)



Note: Paired channels will be implemented for fixed microwave operations using A1 with A1', A2 with A2', etc.

Figure 2: 8 GHz Channel Plan

LOW BAND (8 GHz Channel Plan)



High BAND (8 GHz Channel Plan)

Frequency Range	8110 MHz						8230 MHz																		8410 MHz						8470 MHz			8500 MHz
30 MHz (A)	A11		A12'	A13		A	14'		A15'			A16'			A17'			A18'			A19'			A20'			A21'			A22'				
20MHz (B)	B16"	B17	7" B18"	B19"	B20	0"	B21'	B2	2"	B2	3"	B2-	4'	B2	25'	82	26'	B2	27'	B2	28'	B2	29'	B3	30'	В3	31'	В	32'	В	33']		
10 MHz (C)	C31' C32'	C33"	C34' C35' C36'	C37" C38"	C39" (C40' C	:41' C42'	C43'	C44'	C45'	C46'	C47"	C48*	C49"	C50°	C51'	C52'	C53'	C54'	C55'	C56'	C57'	C581	C59'	C80'	C611	C62'	C63	C64*	C65'	C66'			
5 MHz (D)																										1 1 1 1 0 0 0 1 7 8 9 0	1111	1111	1 1 1 1 1 1 1 2 2 2 2 9 0 1 2	1111	7 8 9 0	1 1 1 1 3 3 3 3 1 2 3 4	68' 69' 1 1 1 1 1 1 3 3 3 3 3 5 6 7 8 8	+

Note: Paired channels will be implemented for fixed microwave operations using B16 with B16', B17 with B17', etc.

- 3. Procedure for Frequency Selection
- a. The selection of frequencies for new fixed service systems (does not include transportable systems) will be performed by NTIA Spectrum Engineering and Analysis Division (SEAD) in conjunction with the NTIA Frequency Assignment Branch (FAB) within 9 workdays of receipt of complete data.
- b. The federal agency submitting a frequency selection request must provide the following information in card format to <u>SEADFASSupport@ntia.doc.gov</u>.
 - (1) Transmitter and Receiver nomenclature and model (e.g. Alcatel MDR-8704S-155)
 - (2) Transmitter and Receiver coordinates of the proposed location(s) of deployment
 - (3) Transmitter power (in watts)
 - (4) Transmitter Equivalent Isotropically Radiated Power (in watts)
 - (5) Transmitter emission spectrum (i.e., -3dB, -20dB, and -60dB)
 - (6) Emission designator (modulation type and bandwidth) (e.g. 5M50D7W)
 - (7) Receiver radio frequency and intermediate frequency selectivity (i.e., -3dB, -20dB, and -60dB)
 - (8) Receiver noise figure (in dB)
 - (9) Transmitter and Receiver antenna model (e.g. Andrew HP6-44)
 - (10) Transmitter and Receiver antenna type
 - (11) Transmitter and Receiver mainbeam antenna gain (in dBi)
 - (12) Transmitter and Receiver antenna azimuth and elevation gain pattern (dB relative to mainbeam)
 - (13) Transmitter and Receiver antenna heights (in meters)
 - (14) Transmitter and Receiver antenna elevation (above mean sea level) (in meters)
 - (15) Transmitter and Receiver antenna polarization
- c. SEAD will be provided to the requesting agency the selected frequencies for review. Upon agreeing to the frequencies identified, the agency will submit the selected frequencies to the FAS using the existing process. If the submitting agency disagrees with the selected frequencies, the agency will work with SEAD staff members to identify mutually agreeable frequencies.
- 4. Agency's shall enter the link ID number (seven digit number) and date at the bottom right hand corner of SEAD report in the GMF application remarks line.
 - 5. Applicable Guidance. In implementing the 7125-8500 MHz Channel Plan, the following guidance applies.
- a. This channel plan only applies to fixed and/or transportable assignments. This plan does not apply to mobile, airborne, air to ground (i.e. Space to Earth) or ground to air (i.e. Earth to space) operations, however, NTIA encourages that agencies use this channel plan whenever possible.
- b. Incumbent fixed and/or transportable assignments will be grandfathered until the end of the life-cycle of the equipment and all replacement equipment will utilize frequencies in accordance with the channel plan. Other assignments should use this channel plan to the extent possible.
- c. Any request for changes or modifications to "grandfathered" fixed and/or transportable assignments, except for the frequency, will be governed by existing NTIA procedures. However, if the operating frequency is to be modified, the replacement frequency will be selected in accordance with the channel plan.
 - d. The First Priority Channels will be considered first before the other designated channels.
 - e. The Second Priority Channels will be considered if the First Priority Channels are not available.
- f. Fixed assignments may use either channel of a paired-channel if the one-way channels are not available and one-way channels may be used for paired assignments if paired channels are not available.
- g. Fixed and/or transportable assignments for which the emission bandwidth of a channel will use the next available wider channel in the channel plan. For example, an assignment with an emission bandwidth of 24 MHz will use a 30 MHz channel.
- h. Fixed and/or transportable assignments for which the emission bandwidth exceeds 40 MHz may use concatenated channels 10 commensurate with the emission bandwidth. However, the center frequency of the concatenated channels should be one of the center frequencies listed in the channel plan. For example, an assignment with an emission bandwidth of 60 MHz would require two concatenated 30 MHz channels.
- i. Experimental stations may use any frequency in the 7125-8500 MHz under the condition that if the equipment/system becomes operational it must comply with the channel plan.
 - 5. The following tables list the center frequencies of the paired-channels and single or unpaired channels.

¹⁰ The term "concatenated channels" means any two or more adjacent channels in the 7125-8500 MHz band joined together for the purpose of accommodating a radio communication system or operation having an emission bandwidth that exceeds the widest channel bandwidth in the channel plan.

a. Tables 1 through 5 shows the center frequencies of the paired-channels in the 7125-8500 MHz channel plan and their priority status.

Table 1: The Center Frequencies of the 30 MHz Paired Channels¹¹

Channel (Frequency in MHz)	Channel (Frequency in MHz)	Channel (Frequency in MHz)						
	FIRST PRIORITY CHANNELS							
A1/A1' (7165 / 7465)	A7/A7' (7345 / 7645)	A9/A9' (7405 / 7705)						
A2/A2' (7195 / 7495)	A8/A8' (7375 / 7675)	A10/A10' (7435 / 7735)						
	SECOND PRIORITY CHANNELS							
A11/A11' (7765 / 8125)	A13/A13' (7825 / 8185)	A21/A21' (8065 / 8425)						
A12/A12' (7795 / 8155)	A14/A14' (7855 / 8215)	A22/A22' (8095 / 8455)						

Table 2: The Center Frequencies of the 20 MHz Paired Channels

Channel (Frequency in MHz)	Channel (Frequency in MHz)	Channel (Frequency in MHz)			
(Trequency in Wills)	FIRST PRIORITY CHANNELS	(Frequency in Mills)			
B16/B16' (7760 / 8120)	B18/B18' (7800 / 8160)	B20/B20' (7840 / 8200)			
B17/B17' (7780 / 8140)	B19/B19' (7820 / 8180)	B21/B21' (7860 / 8220)			
	SECOND PRIORITY CHANNELS				
B1/B1' (7160 / 7460)	B11/B11' (7360 / 7660)	B15/B15' (7440 / 7740)			
B2/B2' (7180 / 7480)	B12/B12' (7380 / 7680)	B31/B31' (8060 / 8420)			
B3/B3' (7200 / 7500)	B13/B13' (7400 / 7700)	B32/B32' (8080 / 8440)			
B10/B10' (7340 / 7640)	B14/B14' (7420 / 7720)	B33/B33' (8100 / 8460)			

Table 3: The Center Frequencies of the 10 MHz Paired Channels

Channel (Frequency in MHz)	Channel (Frequency in MHz)	Channel (Frequency in MHz)							
FIRST PRIORITY CHANNELS									
C61/C61' (8055 / 8415)	C63/C63' (8075 / 8435)								
C62/C62' (8065 / 8425)	C64/C64' (8085 / 8445)								
	SECOND PRIORITY CHANNELS								
C1 /C1 ' (7155 / 7455)	C24/C24' (7385 / 7685)	C35/C35' (7795 / 8155)							
C2 /C2 ' (7165 / 7465)	C25/C25' (7395 / 7695)	C36/C36' (7805 / 8165)							
C3 /C3 ' (7175 / 7475)	C26/C26' (7405 / 7705)	C37/C37' (7815 / 8175)							
C4 /C4 ' (7185 / 7485)	C27/C27' (7415 / 7715)	C38/C38' (7825 / 8185)							
C5 /C5 ' (7195 / 7495)	C28/C28' (7425 / 7725)	C39/C39' (7835 / 8195)							
C6/C6 ' (7205 / 7505)	C29/C29' (7435 / 7735)	C40/C40' (7845 / 8205)							
C19/C19' (7335 / 7635)	C30/C30' (7445 / 7745)	C41/C41' (7855 / 8215)							
C20/C20' (7345 / 7645)	C31/C31' (7755 / 8115)	C42/C42' (7865 / 8225)							
C21/C21' (7355 / 7655)	C32/C32' (7765 / 8125)	C65/C65' (8095 / 8455)							
C22/C22' (7365 / 7665)	C33/C33' (7775 / 8135)	C66/C66' (8105 / 8465)							
C23/C23' (7375 / 7675)	C34/C34' (7785 / 8145)	_							

 $^{^{11}}$ In the situation wherein one site is transmitting and receiving multiple 30 MHz bandwidth (BW) channels, unless a site engineering study is performed, precautions should be taken to allow a minimum transmit-receive (T/R) separation of 60 MHz between the transmit and receive frequencies to ensure sufficient isolation between the transmitter and the receiver. In this case, avoid assigning channels A1/A1' and A10/A10' (T/R = 30 MHz between A1' and A10) or A11/A11' and A22/A22' (T/R = 30 MHz between A11' and A22) at a single site.

Table 4: The Center Frequencies of the 5 MHz Paired Channels¹²

Channel (Frequency in MHz)	Channel (Frequency in MHz)	Channel (Frequency in MHz)					
FIRST PRIORITY CHANNELS							
D62/D62' (8092.5 / 8452.5)	D64/D64' (8102.5 / 8462.5)						
D63/D63' (8097.5 / 8457.5)	D65/D65' (8107.5 / 8467.5)						
	SECOND PRIORITY CHANNELS						
D6 /D6 ' (7152.5 / 7452.5)	D13/D13' (7187.5 / 7487.5)	D56/D56' (8062.5 / 8422.5)					
D7 /D7 ' (7157.5 / 7457.5)	D14/D14' (7192.5 / 7492.5)	D57/D57' (8067.5 / 8427.5)					
D8 /D8 ' (7162.5 / 7462.5)	D15/D15' (7197.5 / 7497.5)	D58/D58' (8072.5 / 8432.5)					
D9 /D9 ' (7167.5 / 7467.5)	D16/D16' (7202.5 / 7502.5)	D59/D59' (8077.5 / 8437.5)					
D10/D10' (7172.5 / 7472.5)	D17/D17' (7207.5 / 7507.5)	D60/D60' (8082.5 / 8442.5)					
D11/D11' (7177.5 / 7477.5)	D54/D54' (8052.5 / 8412.5)	D61/D61' (8087.5 / 8447.5)					
D12/D12' (7182.5 / 7482.5)	D55/D55' (8057.5 / 8417.5)						

Table 5: The Center Frequencies of the 2.5 MHz Paired Channels¹³

Channel (Fragmondy in MHz)	Channel (Fraguerov in MIII)	Channel (Frequency in MHz)
(Frequency in MHz)	(Frequency in MHz) FIRST PRIORITY CHANNELS	(Frequency in MHz)
E123/E123' (8091.25/8451.25)	E126/E126' (8098.75 / 8458.75)	E129/E129' (8106.25 / 8466.25)
E124/E124' (8093.75/8453.75)	E127/E127' (8101.25 / 8461.25)	E130/E130' (8108.75 / 8468.75)
E125/E125' (8096.25/8456.25)	E128/E128' (8103.75 / 8463.75)	
	SECOND PRIORITY CHANNELS	
E11 /E11 ' (7151.25 / 7451.25)	E25 /E25 ' (7186.25 / 7486.25)	E111/E111' (8061.25 / 8421.25)
E12 /E12 ' (7153.75 / 7453.75)	E26 /E26 ' (7188.75 / 7488.75)	E112/E112' (8063.75 / 8423.75)
E13 /E13 ' (7156.25 / 7456.25)	E27 /E27 ' (7191.25 / 7491.25)	E113/E113' (8066.25 / 8426.25)
E14 /E14 ' (7158.75 / 7458.75)	E28 /E28 ' (7193.75 / 7493.75)	E114/E114' (8068.75 / 8428.75)
E15 /E15 ' (7161.25 / 7461.25)	E29 /E29 ' (7196.25 / 7496.25)	E115/E115' (8071.25 / 8431.25)
E16 /E16 ' (7163.75 / 7463.75)	E30 /E30 ' (7198.75 / 7498.75)	E116/E116' (8073.75 / 8433.75)
E17 /E17 ' (7166.25 / 7466.25)	E31 /E31 ' (7201.25 / 7501.25)	E117/E117' (8076.25 / 8436.25)
E18 /E18 ' (7168.75 / 7468.75)	E32 /E32 ' (7203.75 / 7503.75)	E118/E118' (8078.75 / 8438.75)
E19 /E19 ' (7171.25 / 7471.25)	E33 /E33 ' (7206.25 / 7506.25)	E119/E119' (8081.25 / 8441.25)
E20 /E20 ' (7173.75 / 7473.75)	E34 /E34 ' (7208.75 / 7508.75)	E120/E120' (8083.75 / 8443.75)
E21 /E21 ' (7176.25 / 7476.25)	E107/E107' (8051.25 / 8411.25)	E121/E121' (8086.25 / 8446.25)
E22 /E22 ' (7178.75 / 7478.75)	E108/E108' (8053.75 / 8413.75)	E122/E122' (8088.75 / 8448.75)
E23 /E23 ' (7181.25 / 7481.25)	E109/E109' (8056.25 / 8416.25)	
E24 /E24 ' (7183.75 / 7483.75)	E110/E110' (8058.75 / 8418.75)	

b. Tables 6 through 10 shows the center frequencies of the unpaired-channels in the 7125-8500 MHz channel and their priority status.

 $^{^{12}}$ In the situation wherein one site is transmitting and receiving multiple 20 MHz BW channels, unless a site engineering study is performed, precautions should be taken to allow a minimum T/R separation of 40 MHz between the transmit and receive frequencies to ensure sufficient isolation between the transmitter and the receiver. In this case, avoid assigning channels B1/B1' and B15/B15' (T/R = 20 MHz between B1' and B15) or B16/B16' and B33/B33' (T/R = 20 MHz between B16' and B33) at a single site.

 $^{^{13}}$ In the situation wherein one site is transmitting and receiving multiple 10 MHz BW channels, unless a site engineering study is performed, precautions should be taken to allow a minimum T/R separation of 20 MHz between the transmit and receive frequencies to ensure sufficient isolation between the transmitter and the receiver. In this case, avoid assigning channels C1/C1' and C30/C30' (T/R = 10 MHz between C1' and C30) or C31/C31' and C66/C66' (T/R = 10 MHz between C31' and C66) at a single site.

Table 6: The Center Frequencies of the 30 MHz Unpaired Channels

Channel	Channel	Channel						
(Frequency in MHz)	(Frequency in MHz)	(Frequency in MHz)						
	FIRST PRIORITY CHANNELS							
⁶ A3 (7225)	A6 (7315) ¹⁴	A5' (7585)						
⁶ A4 (7255)	A3' (7525)	A6' (7615)						
A5 (7285) ¹⁴	A4' (7555)							
	SECOND PRIORITY CHANNELS							
A15 (7885)	A19 (8005)	A17' (8305)						
A16 (7915)	A20 (8035)	A18' (8335)						
A17 (7945)	A15' (8245)	A19' (8365)						
A18 (7975)	A16' (8275)	A20' (8395)						

Table 7: The Center Frequencies of the 20 MHz Unpaired Channels

Channel (Frequency in MHz)	Channel (Frequency in MHz)	Channel (Frequency in MHz)					
FIRST PRIORITY CHANNELS							
B22 (7880)	B26 (7960)	B24' (8280) ¹⁴					
B23 (7900)	B27 (7980)	B25' (8300) ¹⁴					
B24 (7920)	B22' (8240) ¹⁴	B26' (8320) ¹⁴					
B25 (7940)	B23' (8260) ¹⁴	B27' (8340) ¹⁴					
	SECOND PRIORITY CHANNELS						
B4 (7220)	B4' (7520)	B28 (8000)					
B5 (7240)	B5' (7540)	B29 (8020)					
B6 (7260)	B6' (7560)	B30 (8040)					
B7 (7280)	B7' (7580)	B28' (8360)					
B8 (7300)	B8' (7600)	B29' (8380)					
B9 (7320)	B9' (7620)	B30' (8400)					

Table 8: The Center Frequencies of the 10 MHz Unpaired Channels

Channel	Channel	Channel						
(Frequency in MHz)	(Frequency in MHz)	(Frequency in MHz)						
	FIRST PRIORITY CHANNELS							
C55 (7995)	C59 (8035)	C57' (8375) ¹⁴						
C56 (8005)	C60 (8045)	C58' (8385) ¹⁴						
C57 (8015)	C55' (8355) ¹⁴	C59' (8395) ¹⁴						
C58 (8025)	C56' (8365) 14	C60' (8405) 14						
	SECOND PRIORITY CHANNELS							
C7 (7215)	C11' (7555)	C51 (7955)						
C8 (7225)	C12' (7565)	C52 (7965)						
C9 (7235)	C13' (7575)	C53 (7975)						
C10 (7245)	C14' (7585)	C54 (7985)						
C11 (7255)	C15' (7595)	C43' (8235)						
C12 (7265)	C16' (7605)	C44' (8245)						
C13 (7275)	C17' (7615)	C45' (8255)						

¹⁴ This channel may also be used for pairing with a narrower bandwidth channel in the Unpaired Channels pool (e.g. A3/D'18, or A3/E'35) for applications that have asymmetric radio capacity requirement (i.e. radio capacity requirement in one direction is greater than the other direction).

C14 (7285)	C18' (7625)	C46' (8265)
C15 (7295)	C43 (7875)	C47' (8275)
C16 (7305)	C44 (7885)	C48' (8285)
C17 (7315)	C45 (7895)	C49' (8295)
C18 (7325)	C46 (7905)	C50' (8305)
C7' (7515)	C47 (7915)	C51' (8315)
C8' (7525)	C48 (7925)	C52' (8325)
C9' (7535)	C49 (7935)	C53' (8335)
C10' (7545)	C50 (7945)	C54' (8345)

Table 9: The Center Frequencies of the 5 MHz Unpaired Channels

Channel	Channel	Channel
(Frequency in MHz)	(Frequency in MHz)	(Frequency in MHz)
	FIRST PRIORITY CHANNELS	
D1 (7127.5)	D5 (7147.5)	D69' (8487.5)
D2 (7132.5)	D66' (8472.5)	D70' (8492.5)
D3 (7137.5)	D67' (8477.5)	D71' (8497.5)
D4 (7142.5)	D68' (8482.5)	
	SECOND PRIORITY CHANNELS	
D18 (7872.5)	D38 (7972.5)	D22' (7532.5)
D19 (7877.5)	D39 (7977.5)	D23' (7537.5)
D20 (7882.5)	D40 (7982.5)	D24' (7542.5)
D21 (7887.5)	D41 (7987.5)	D25' (7547.5)
D22 (7892.5)	D42 (7992.5)	D26' (7552.5)
D23 (7897.5)	D43 (7997.5)	D27' (7557.5)
D24 (7902.5)	D44 (8002.5)	D28' (7562.5)
D25 (7907.5)	D45 (8007.5)	D29' (7567.5)
D26 (7912.5)	D46 (8012.5)	D30' (7572.5)
D27 (7917.5)	D47 (8017.5)	D31' (7577.5)
D28 (7922.5)	D48 (8022.5)	D32' (7582.5)
D29 (7927.5)	D49 (8027.5)	D33' (7587.5)
D30 (7932.5)	D50 (8032.5)	D34' (7592.5)
D31 (7937.5)	D51 (8037.5)	D35' (7597.5)
D32 (7942.5)	D52 (8042.5)	D36' (7602.5)
D33 (7947.5)	D53 (8047.5)	D37' (7607.5)
D34 (7952.5)	D18' (7512.5)	D38' (7612.5)
D35 (7957.5)	D19' (7517.5)	D39' (7617.5)
D36 (7962.5)	D20' (7522.5)	D40' (7622.5)
D37 (7967.5)	D21' (7527.5)	D41' (7627.5)

Table 10: The Center Frequencies of the 2.5 MHz Unpaired Channels

Channel	Channel	Channel						
(Frequency in MHz)	(Frequency in MHz)	(Frequency in MHz)						
FIRST PRIORITY CHANNELS								
E1 (7126.25)	E9 (7146.25)	E137' (8486.25)						
E2 (7128.75)	E10 (7148.75)	E138' (8488.75)						
E3 (7131.25)	E131' (8471.25)	E139' (8491.25)						
E4 (7133.75)	E132' (8473.75)	E140' (8493.75)						
E5 (7136.25)	E133' (8476.25)	E141' (8496.25)						
E6 (7138.75)	E134' (8478.75)	E142' (8498.75)						

E7 (7141.25)	E135' (8481.25)	
E8 (7143.75)	E136' (8483.75)	
SECOND PRIORITY CHANNELS		
E35 (7871.25)	E75 (7971.25)	E43' (7531.25)
E36 (7873.75)	E76 (7973.75)	E44' (7533.75)
E37 (7876.25)	E77 (7976.25)	E45' (7536.25)
E38 (7878.75)	E78 (7978.75)	E46' (7538.75)
E39 (7881.25)	E79 (7981.25)	E47' (7541.25)
E40 (7883.75)	E80 (7983.75)	E48' (7543.75)
E41 (7886.25)	E81 (7986.25)	E49' (7546.25)
E42 (7888.75)	E82 (7988.75)	E50' (7548.75)
E43 (7891.25)	E83 (7991.25)	E51' (7551.25)
E44 (7893.75)	E84 (7993.75)	E52' (7553.75)
E45 (7896.25)	E85 (7996.25)	E53' (7556.25)
E46 (7898.75)	E86 (7998.75)	E54' (7558.75)
E47 (7901.25)	E87 (8001.25)	E55' (7561.25)
E48 (7903.75)	E88 (8003.75)	E56' (7563.75)
E49 (7906.25)	E89 (8006.25)	E57' (7566.25)
E50 (7908.75)	E90 (8008.75)	E58' (7568.75)
E51 (7911.25)	E91 (8011.25)	E59' (7571.25)
E52 (7913.75)	E92 (8013.75)	E60' (7573.75)
E53 (7916.25)	E93 (8016.25)	E61' (7576.25)
E54 (7918.75)	E94 (8018.75)	E62' (7578.75)
E55 (7921.25)	E95 (8021.25)	E63' (7581.25)
E56 (7923.75)	E96 (8023.75)	E64' (7583.75)
E57 (7926.25)	E97 (8026.25)	E65' (7586.25)
E58 (7928.75)	E98 (8028.75)	E66' (7588.75)
E59 (7931.25)	E99 (8031.25)	E67' (7591.25)
E60 (7933.75)	E100 (8033.75)	E68' (7593.75)
E61 (7936.25)	E101 (8036.25)	E69' (7596.25)
E62 (7938.75)	E102 (8038.75)	E70' (7598.75)
E63 (7941.25)	E103 (8041.25)	E71' (7601.25)
E64 (7943.75)	E104 (8043.75)	E72' (7603.75)
E65 (7946.25)	E105 (8046.25)	E73' (7606.25)
E66 (7948.75)	E106 (8048.75)	E74' (7608.75)
E67 (7951.25)	E35' (7511.25)	E75' (7611.25)
E68 (7953.75)	E36' (7513.75)	E76' (7613.75)
E69 (7956.25)	E37' (7516.25)	E77' (7616.25)
E70 (7958.75)	E38' (7518.75)	E78' (7618.75)
E71 (7961.25)	E39' (7521.25)	E79' (7621.25)
E72 (7963.75)	E40' (7523.75)	E80' (7623.75)
E73 (7966.25)	E41' (7526.25)	E81' (7626.25)
E74 (7968.75)	E42' (7528.75)	E82' (7628.75)

(Last Page in Chapter 4)